

COMMISSIONERS Marian D. Moskowitz Josh Maxwell Michelle Kichline

Brian N. O'Leary, AICP Executive Director PLANNING COMMISSION Government Services Center, Suite 270 601 Westtown Road P. O. Box 2747 West Chester, PA 19380-0990 (610) 344-6285 Fax (610) 344-6515



Chester County Planning Commission Government Services Center – Suite 351 East

Hybrid Meeting December 14, 2022

#### **AGENDA**

2:00 p.m. 1. CALL TO ORDER

A. Chairman's Welcome

Chair

2. PUBLIC COMMENT

Chair

#### 3. PRESENTATION

B. West Vincent Township forest protection ordinances

es Sara Shick, West Vincent Township Board of Supervisors, Vice-Chair John Granger, West Vincent Township Manager Edward Theurkauf, Theurkauf Design & Planning

#### 2:25 p.m. 4. <u>ACTION ITEMS</u>

C. Approval of Commission Meeting Minutes – November 9, 2022

Commission

D. Approval of 2023 Planning Commission Meeting Schedule

Commission

E. Appointment of 2023 Officers Nominating Committee

Commission

F. Act 247 Reviews – November 2022 Applications

Act 247 Team

#### 1) Subdivision and Land Development Plan Reviews (19)

1.	Caln Township	CU-10-22-17411
2.	Caln Township	LD-10-22-17412
3.	Charlestown Township	SD-10-22-17434
4.	City of Coatesville	SD-11-22-17448
5.	Honey Brook Township	LD-10-22-17417
6.	Honey Brook Township	LD-10-22-17421
7.	Lower Oxford Township	SD-10-22-17431
8.	North Coventry Township	LD-10-22-17416
9.	North Coventry Township	SD-10-22-17415
10.	Oxford Borough	CU-09-22-17386
11.	Pennsbury Township	SD-10-22-17426
12.	Phoenixville Borough	LD-10-22-17391
13.	Tredyffrin Township	SD-10-22-17427
14.	West Brandywine Township	LD-09-22-17372
15.	West Brandywine Township	SD-09-22-17373
16.	West Goshen Township	LD-10-22-17407
17.	West Goshen Township	SD-09-22-17387
18.	West Goshen Township	SD-10-22-17406
19.	West Whiteland Township	SD-10-22-17399

#### 2) Comprehensive Plan, Zoning and Subdivision Ordinance

Amendment, Miscellaneous Reviews (17)

1.	Charlestown Township	MA-10-22-17397
2.	Charlestown Township	SA-10-22-17396
3.	Charlestown Township	ZA-10-22-17394

4.	Charlestown Township	ZA-10-22-17395
5.	City of Coatesville	ZA-10-22-17435
6.	East Caln Township	ZA-10-22-17438
7.	Oxford Borough	SA-10-22-17425
8.	Oxford Borough	ZA-10-22-17418
9.	Oxford Borough	ZA-10-22-17419
10.	Oxford Borough	ZA-10-22-17424
11.	Penn Township	SA-10-22-17439
12.	Tredyffrin Township	ZA-10-22-17423
13.	Tredyffrin Township	ZA-10-22-17436
14.	West Goshen Township	ZA-10-22-17390
15.	Willistown Township	MA-10-22-17430
16.	Willistown Township	SA-10-22-17429
17.	Willistown Township	ZA-10-22-17428

#### G. Act 537 Reviews- November 2022 Applications

Carrie Conwell

- 1) Major Applications (1)
  - 1. Caln Township Act 537 Plan Update consistent
- 2) Minor Applications (2)
  - 1. West Brandywine Township; Banquet Facility; 29-4-4; consistent
  - 2. Birmingham Township; Radley Run Country Club Improvements; 65-3-6.1A; consistent
- H. Approval of 2023 Work Program and Communications Plan

Brian O'Leary

#### 2:35 p.m. 5. <u>DISCUSSION AND INFORMATION ITEMS</u>

I. Agricultural Development Council Update

Ann Lane

J. Sustainability Division Update

Rachael Griffith

K. Multimodal Transportation Planning Division Update1) Understanding Social Equity webpages

Brian Styche Jake Michael

L. Design & Technology Division Update

Paul Fritz

M. Community Planning Division Update

Bill Deguffroy

N. Director's Report

Brian O'Leary

#### 4:00 p.m. 6. <u>ADJOURNMENT</u>

# **Action Items**



COMMISSIONERS Marian D. Moskowitz Josh Maxwell Michelle Kichline

Brian N. O'Leary, AICP Executive Director

PLANNING COMMISSION Government Services Center, Suite 270 601 Westtown Road P. O. Box 2747 West Chester, PA 19380-0990 (610) 344-6285 Fax (610) 344-6515



MINUTES: Regular Monthly Meeting Chester County Planning Commission Hybrid - GSC Suite 351 East November 9, 2022

<u>MEMBERS PRESENT IN PERSON</u>: Michael Heaberg, Chair; Nate Cline, Vice Chair; Doug Fasick; Stephanie Duncan; Matt Hammond; Angie Thompson-Lobb; Molly Morrison.

MEMBERS PRESENT VIA ZOOM: None

STAFF PRESENT IN PERSON: Brian O'Leary, Executive Director; Carol Stauffer, Assistant Director; Beth Cunliffe; Mark Gallant; Kevin Myers; Chris Patriarca; Paul Fritz; Rachael Griffith; Gene Huller; Nancy Shields; Brian Styche; Elle Steinman; Carolyn Oakley.

<u>STAFF PRESENT VIA ZOOM</u>: Glenn Bentley; Chris Bittle; Wes Bruckno; Steve Buck; Carrie Conwell; Paul Farkas; Hillary Krummrich; Patty Quinn; Joe Shanley; Colin Murtoff; Diana Zak; Jake Michael.

VISITORS PRESENT IN PERSON: None

VISITORS PRESENT VIA ZOOM: None

#### CALL TO ORDER:

The regular monthly meeting of the Chester County Planning Commission held in person in the Government Services Center Suite 351 East and via Zoom audio/video on Wednesday, November 9, 2022 was called to order at 2:00 P.M. by Chair Michael Heaberg.

Public Comment: There were no public comments.

#### **ACTION ITEMS:**

#### Approval of Meeting Minutes:

A MOTION TO APPROVE THE MINUTES FOR THE OCTOBER 12, 2022 MEETING OF THE CHESTER COUNTY PLANNING COMMISSION WAS MADE BY MR. HAMMOND, SECONDED BY MS. DUNCAN, AND PASSED BY UNANIMOUS VOTE OF THE COMMISSION.

#### Act 247 Reviews:

Subdivision and Land Development Reviews – October 2022:

There were twelve (12) Subdivision and Land Development Reviews prepared in October.

email: ccplanning@chesco.org • website: www.ChescoPlanning.org

A MOTION TO APPROVE THE TWELVE (12) SUBDIVISION AND LAND DEVELOPMENT REVIEWS WAS MADE BY MR. HAMMOND, SECONDED BY MS. THOMPSON-LOBB, AND PASSED BY UNANIMOUS VOTE OF THE COMMISSION.

Mr. Cline recused himself from the following application: SD-09-22-17383.

Mr. Hammond recused himself from the following applications: LD-08-22-17341; SD-08-22-17340.

<u>Comprehensive Plan, Zoning and Subdivision Ordinance Amendments, Miscellaneous Reviews – October 2022:</u>

There were thirteen (13) Comprehensive Plan, Zoning and Subdivision Ordinance Amendment, and Miscellaneous Reviews prepared in October.

A MOTION TO APPROVE THE THIRTEEN (13) COMPREHENSIVE PLAN, ZONING AND SUBDIVISION ORDINANCE AMENDMENT, AND MISCELLANEOUS REVIEWS WAS MADE BY MS. MORRISON, SECONDED BY DR. FASICK, AND PASSED BY UNANIMOUS VOTE OF THE COMMISSION.

Mr. Cline recused himself from the following applications: MA-10-22-17398; ZA-09-22-17384.

#### Act 537 Reviews:

Ms. Conwell presented the Commission with one (1) minor Act 537 review for the month of October 2022.

A MOTION TO APPROVE THE ONE (1) MINOR ACT 537 REVIEW FOR OCTOBER 2022 WAS MADE BY DR. FASICK, SECONDED BY MS. MORRISON, AND PASSED BY UNANIMOUS VOTE OF THE COMMISSION.

#### VPP Round II 2022 Grants:

Mr. Patriarca presented the Commission with five VPP Round II 2022 Grants that were reviewed and recommended by the VPP Grants Sub Committee. The VPP Grants Sub Committee is made up of Mike Heaberg, Chair; Stephanie Duncan; and Molly Morrison.

A MOTION TO APPROVE THE FIVE (5) VPP ROUND II 2022 GRANTS WAS MADE BY DR. FASICK, SECONDED BY MS. DUNCAN, AND PASSED BY UNANIMOUS VOTE OF THE COMMISSION.

#### **DISCUSSION AND INFORMATION ITEMS:**

#### Community Planning Division Update:

Mr. Gallant reviewed the Municipal Assistance Projects map showing there are 16 Single-Municipal projects and six Multi-Municipal Projects. Mr. Gallant highlighted the following projects:

- Modena Borough Comprehensive Plan adoption is anticipated by the end of November.
- East Brandywine Comprehensive Plan and Official Map The Comprehensive Plan was recently adopted. The Official Map had revisions and will be resubmitted for VPP/Act 247 review.
- Kennett Township Zoning Ordinance is in for Act 247 review.

- Oxford Borough Comprehensive Plan The Borough is submitting their final chapter and anticipates adoption in the first quarter of 2023.
- Clean Energy Transition Plan Municipalities are working through their stakeholder meetings.

Mr. Gallant asked Ms. Thompson-Lobb to speak about the historic grain separator moving from the Herr's property to Glenroy Preserve. Ms. Thompson-Lobb is hoping the Glenroy Preserve site becomes an Agricultural Heritage Site with interactive kiosks. A video was played that documented this move.

Mr. Myers highlighted the 2022 Urban Centers Forum that took place on October 25, 2022 at the Public Safety Training Campus. Eleven of the 16 Urban Centers participated by providing updates in their municipality followed by discussion on sidewalks, stormwater and flooding, measuring success, transit connections, EV infrastructure, community engagement and volunteers, comprehensive planning, and housing affordability. The 2023 Community Revitalization Program (CRP), the Department of Community Development's program for funding Urban Centers Capital Improvements, was announced at the end of the forum. Going forward, CRP is switching from an annual program to a program every other year. As a prelude to the CRP, Mr. Myers will undertake the Urban Centers Improvement Inventory process.

Mr. Patriarca reminded guests of the upcoming A+ Homes Housing Forum occurring next week, November 15, 2022 at Westminster Presbyterian Church. This forum will be geared towards our municipal partners. Speakers and panelists include: Ryan Bailey, Pennrose, LLC Senior Developer; Eli Kahn, Ekahn Development President and Founder; Tracy Patches, Church Housing Corporation Director of Development; and Kevin Gore, West Chester Borough Building and Housing Director.

#### Agricultural Development Council Update:

Ms. Krummrich thanked everyone for coming on this morning's tour at Herban Farms and offered to make this an annual event. Ms. Krummrich mentioned that there was great discussion about the municipal aspects of the Ag plan at last month's Planners' Forum. Finally, Ms. Krummrich announced that they are starting a new children's education outreach, working with a local farmer who is a retired teacher.

#### Administration and Communications Division Update:

Ms. Oakley reported on communications activity during the prior year. The eNewsletter currently has almost 2,000 subscribers, an 11% increase from last year. The average open rate is 41.3%, which is greater than the government industry standard of 38.3%. Ms. Oakley noted that the new Sustainability eNewsletter went out on September 29<sup>th</sup> to 190 subscribers. This eNewsletter will be emailed quarterly, and, as of November 1<sup>st</sup>, had 355 subscribers.

Social media has over 7,000 followers across all platforms (Facebook, Twitter, LinkedIn, Instagram), a 10% increase from November 1, 2021 through October 31, 2022. In additon, the planning commission recently started a Facebook, Twitter, and Instagram for Keep Chester County Beautiful.

Next, Ms. Oakley reported that the website had over 400,042 page views over the year, which is a 52% increase from the prior year. Ms. Oakley pulled up the website and noted the most popular page is about reducing waste and is located in the Utilities and Infrastructure section. In additon, the new homepage is more user friendly, focusing on products and what's happening. Websites currently under construction are the Schuylkill River Passenger Rail Authority and America250PA Chester County. Next year, Google Analytics will begin reporting numbers without spam referrals, which will cause the page view numbers to decrease.

Ms. Steinman reported on the Communications' 2022 accomplishments: staff sent out monthly eNewsletters, municipal emails, and press releases; collected and shared *Landscapes3* Success Stories; supported CCPC's eight annual events and 50 partner events; updated and promoted eTools; and posted daily to social media.

Ms. Steinman went on to describe the proposed 2023 Communications plan and reported on new initiatives for 2023: enhance the VPP section of the CCPC website with project examples; increase reach on social media by further engaging the audience; support the new Sustainability Division and the Keep Chester County Beautiful affiliate; and promote heritage tourism, the housing supply initiative, the county-wide trail master plan, and the public transportation plan.

#### **Sustainability Division Update:**

Ms. Griffith reported that the Keep Pennsyvania Beautiful affiliate has been launched. They held their first steering committee meeting, launched a website and social media platforms, and issued a press release announcing the new affiliate group. Ms. Griffith went on to report that C-PACE (Property Assessed Clean Energy), a finance program for energy related improvement, was activated in March. In July, the govenor approved an expansion of the program to include multi-family building eligibility, indoor air quality projects, and resiliency projects.

Ms. Griffith reported that the Environmental and Energy Advisory Board held their quarterly meeting in October. A couple of major topics included plastic bag bans, the CCPC 2023 work program, and Climate Action Plan metrics.

#### Multimodal Transportation Division Update:

Mr. Styche reported on the two DCD Act 13 Awards (Marcellus Legacy Fund) which include the Greenways, Trails, Recreation Program (GTRP) and the Watershed Restoration and Protection Program (WRPP). Nearly \$840,000 was awarded across the county over 7 different projects.

Mr. Styche also announced SEPTA's Bus Revolution draft plan is available on their website at <a href="https://www.septabusrevolution.com">www.septabusrevolution.com</a>. SEPTA is planning four new microtransit zones along with truncating some of the fixed route services.

Mr. Styche went on to report that the Borough of West Chester is discussing when and how often to hold their open-air market on Gay Street. West Chester now owns Gay Street, which will help them control when they can open and close the street. In order to gain ownership of Gay Street, West Chester had to swap ownership with Chestnut Street.

#### Design and Technology Division Update:

Mr. Fritz reported that planning submittals were around half of where they had been over the last couple of years in number of single-family homes and apartments. This decrease may be due to projects being hung up at the local level or a slow down in the economy. Mr. Fritz also announced that Benny Nein has left the County for the private sector.

Mr. Fritz gave an overview of the Rural Center Landscapes Design Guide, which is the fourth in a series. The first three design guides are: Urban Center Landscapes, Suburban Center Landscapes, and Suburban Landscapes. The county has six rural centers (Bucktown, Ludwig's Corner, Rockville, Cochranville, Daleville, and Nottingham) spanning eight communities. The purpose of this guide is to foster compatible development, protect residential neighborhoods, encourage walkability, protect and restore the environment, and guide appropriate development. The focus of this guide is on

underutilized developed land, villages with expansion or rehabilitation potential, infill sites that interconnect business areas, and developed land close to public utilities. The guide's audience includes developers, design professionals, engineers, planners, municipal attorneys, elected officials and admin staff, businesses, and the general public. This guide has a Planning Principles section and Design Elements section. CCPC will use this guide internally in 247 reviews, comprehensive plans, revitalization plans, and ordinance updates. The Rural Landscapes Design Guide is planned to be completed in 2023.

#### Director's Report:

Mr. O'Leary reported that last month's planners' forum, held in Coatesville at Nth Solutions, was successful, with nearly 90 attendees.

#### ADJOURNMENT

THERE BEING NO FURTHER BUSINESS, A MOTION TO ADJOURN AT 3:23 PM. WAS MADE BY MS. MORRISON, SECONDED BY MS. THOMPSON-LOBB, AND PASSED BY UNANIMOUS VOTE OF THE COMMISSION.

Respectfully submitted,

Brian N. O'Leary, AICP

Secretary

BNO/ncs



COMMISSIONERS Marian D. Moskowitz Josh Maxwell Michelle Kichline

Brian N. O'Leary, AICP Executive Director PLANNING COMMISSION Government Services Center, Suite 270 601 Westtown Road P. O. Box 2747 West Chester, PA 19380-0990 (610) 344-6285 Fax (610) 344-6515



### CHESTER COUNTY PLANNING COMMISSION 2023 BOARD MEETING SCHEDULE

Second Wednesday of the month at 2:00 p.m., Government Services Center unless otherwise noted

January 11<sup>th</sup>

February 8th

March 8<sup>th</sup>

April 12<sup>th</sup>

May 10<sup>th</sup>

June 13th (Tuesday \*\*)

July 12th

August 9<sup>th</sup>

September 13<sup>th</sup>

October 11th

November 8th

December 13th

\*\*Wednesday, June 14 is Flag Day

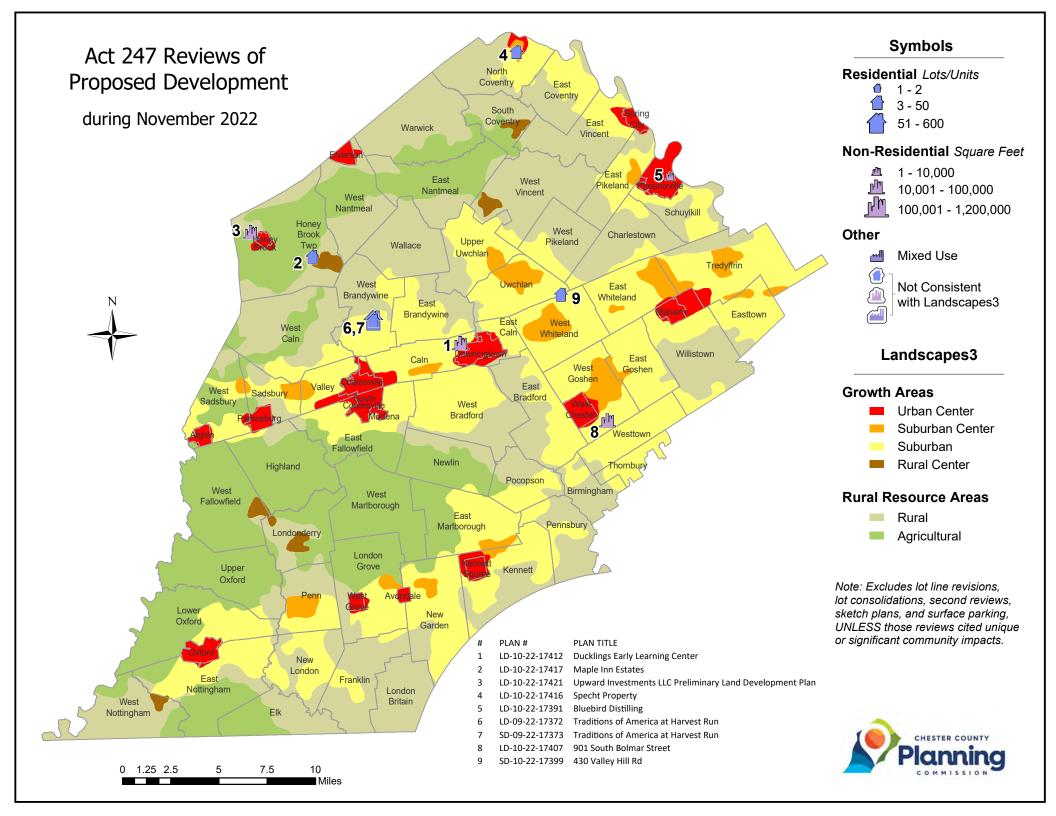
BNO /ncs

email: ccplanning@chesco.org • website: www.ChescoPlanning.org

# Appointment of 2023 Officers Nominating Committee

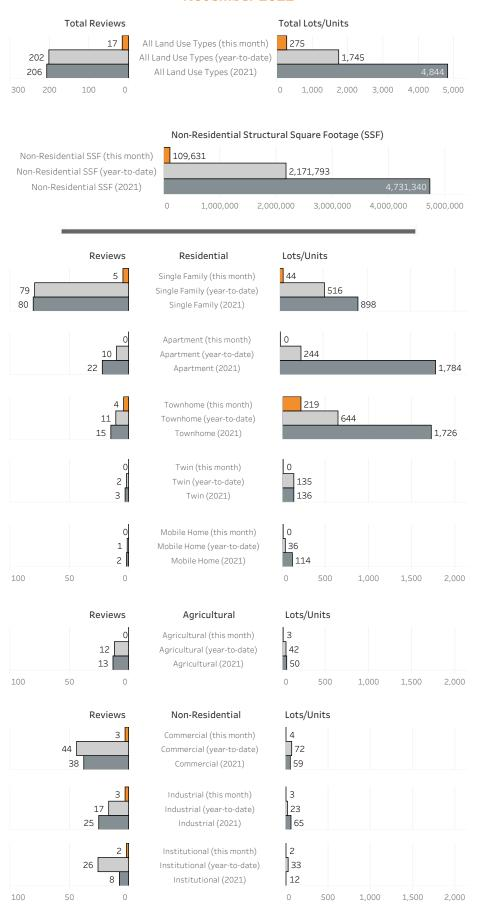
# Act 247 Reviews

# Subdivision & Land Development



#### **Subdivision and Land Development Applications**

#### November 2022



# Subdivision and Land Development Reviews 11/1/2022 to 11/30/2022

Municipality	Plan #	Title	Review Date	Acreage	Land Use	Lots/Units	Non-Res. Sq. Footage	Structure Use	Non-Res. Bldgs.		Landscapes3 (Yes, No, N/R)
Caln Township	LD-10-22-17412	Ducklings Early Learning Center	11/10/2022	3.51	Institutional	1	11,990	Institutional Child Daycare	1		Yes
Charlestown Township	SD-10-22-17434	Alleva Lot Consolidation Plan	11/17/2022	20.05	Single Family Residential	, 1		Residential Single Family Residential		0	Yes
City of Coatesville	SD-11-22-17448	Coatesville Land Inc.	11/10/2022	1.22	Commercial	2		Commercial Lot Consolidation			Yes
Honey Brook Township	LD-10-22-17417	Maple Inn Estates	11/15/2022	4.13	Townhouse	24		Residential Townhouse		670	Yes
Honey Brook Township	LD-10-22-17421	Upward Investments LLC Preliminary Land Development Plan	11/17/2022	17.78	Industrial	1	35,170	Industrial Warehouse	1	0	Yes
Lower Oxford Township	SD-10-22-17431	Mitchell K. Glenn	11/15/2022	51.17	Single Family Residential Agricultural	, 2		Residential Single Family Residential Agricultural Farm/Pasture Land			Yes
North Coventry Township	LD-10-22-17416	Specht Property	11/22/2022	10.40	Townhouse	47		Residential Townhouse		1,590	Yes
North Coventry Township	SD-10-22-17415	Specht Property	11/22/2022	10.40	Townhouse	1		Residential Townhouse			Yes
Pennsbury Township	SD-10-22-17426	Gregory P Williams	11/14/2022	63.39	Single Family Residential	, 2		Residential Single Family Residential		0	Yes
Phoenixville Borough	LD-10-22-17391	Bluebird Distilling	11/3/2022	0.26	Commercial	1	4,071	Commercial Addition to Existing	1		Yes
Tredyffrin Township	SD-10-22-17427	Hardware Center Inc.	11/18/2022	2.09	Commercial Single Family Residential			Commercial Residential Single Family Residential			Yes
West Brandywine Township	LD-09-22-17372	Traditions of America at Harvest Run	11/4/2022	106.33	Townhouse	145		Residential Townhouse		0	Yes

December 01, 2022 Page 1 of 4

# Subdivision and Land Development Reviews 11/1/2022 to 11/30/2022

Municipality	Plan #	Title	Review Date	Acreage	Land Use	Lots/Units	Non-Res. Sq. Footage	Structure Use	Non-Res. Bldgs.		Landscapes3 (Yes, No, N/R)
West Brandywine Township	SD-09-22-17373	Traditions of America at Harvest Run	11/4/2022	106.33	Single Family Residential Townhouse Agricultural	39		Residential Single Family Residential Residential Townhouse Agricultural Farm/Pasture Land		0	Yes
West Goshen Township	LD-10-22-17407	901 South Bolmar Street	11/9/2022	11.41	Industrial	1	58,400	Industrial Warehouse	3	0	Yes
West Goshen Township	SD-09-22-17387	Taylor Run Pump Station No.11	11/15/2022	1.29	Institutional Single Family Residential	2		Institutional Utility Residential Single Family Residential		0	Yes
West Goshen Township	SD-10-22-17406	901 South Bolmar Street	11/9/2022	11.41	Industrial	1		Industrial Warehouse		0	Yes
West Whiteland Township	SD-10-22-17399	430 Valley Hill Rd	11/10/2022	3.73	Single Family Residential	3		Residential Single Family Residential			Yes
Grand Totals of Subdivis		17 Reviews		424.89 Acres		275 Lots/Units	109,631 Non-Res. Sq. Feet		6 Non-Res. Bldgs.	2,260 Linear Feet Roadway	

There are 17 plans consistent, 0 plans inconsistent, and 0 plans with no relevance to Landscapes3.

December 01, 2022 Page 2 of 4

Unofficial Sketch Plan Evaluations										
	11/1/2022 to 11/30/2022									
Review Non-Res. Structure Non-Res. Roads Landscapes3										
Municipality	Plan #	Title	Date Acr	age Land Use Lots/Units	Sq. Footage	Use	Bldgs. (L. Feet) (Yes, No, N/R)			

No Unofficial Sketch Plan Evaluations were conducted during this timeframe.

Conditional Use Reviews 11/1/2022 to 11/30/2022											
Municipality	Plan #	Title	Review Date	Acreage	Land Use Lots/Uni	Non-Res. ts Sq. Footage	Structure Use	Non-Res. Bldgs.		Landscapes (Yes, No, N/R	
Caln Township	CU-10-22-17411	Ducklings Early Learning Center	11/10/2022	3.51	Institutional 1	0	Institutional Child Daycare			Yes	
Oxford Borough	CU-09-22-17386	Age-Restricted Residential Community - Moran Tract/Enox Land LP	11/1/2022	63.00	Single Family 101 Residential	0	Residential Single Family Residential			Yes	
Grand Totals of Conditional Use Reviews		2 Reviews		66.51 Acres	102 Lots/Uni	0 ts Non-Res. Sq. Feet		Non-Res. Bldgs.	Linear Feet Roadway		

There are 2 Conditional Use consistent, 0 Conditional Use inconsistent, and 0 Conditional Use with no relevance to Landscapes3.

December 01, 2022 Page 4 of 4

# Subdivision & Land Development Letters



COMMISSIONERS Marian D. Moskowitz Josh Maxwell Michelle Kichline

Brian N. O'Leary, AICP Executive Director PLANNING COMMISSION Government Services Center, Suite 270 601 Westtown Road P. O. Box 2747 West Chester, PA 19380-0990

Fax (610) 344-6515

DO SOLEMOR CHES

November 10, 2022

(610) 344-6285

Kristen Denne, Manager Caln Township 253 Municipal Drive Thorndale, PA 19372

Re: Conditional Use and Preliminary/Final Land Development - Ducklings Early Learning Center

# Caln Township - CU-10-22-17411, LD-10-22-17412

#### Dear Ms. Denne:

A conditional use and preliminary/final land development plan entitled "Ducklings Early Learning Center", prepared by DL Howell and Assoc., and dated January 6, 2022, was received by this office on October 17, 2022. This plan is reviewed by the Chester County Planning Commission in accord with the provisions of Section 502 of the Pennsylvania Municipalities Planning Code. We offer the following comments on the proposed conditional use and land development for your consideration.

#### **PROJECT SUMMARY:**

Location: The west side of Rock Raymond Road (State Route 4017)

Site Acreage:

Lots/Units:

1 lot/1 structure

Non-Res. Square Footage:

11,990 square feet

Proposed Land Use:

New Parking Spaces:

50 spaces

Municipal Land Use Plan Designation: Highway Commercial

UPI#: 39-2-26

#### **PROPOSAL:**

The applicant proposes the construction of a 11,990 square foot child daycare institutional building and 50 parking spaces. The site, which will be served by public water and public sewer facilities, is located in the Caln Township C-2 Regional Commercial - Route 30 Bypass Interchange Overlay Zoning District. Access will be from a commercial land use to the south. The daycare land use is regulated by conditional use.

<u>RECOMMENDATION:</u> The County Planning Commission recommends that the issues raised in this letter should be addressed and all Caln Township issues should be resolved before action is taken on this conditional use and land development plan.

email: ccplanning@chesco.org • website: www.chescoplanning.org

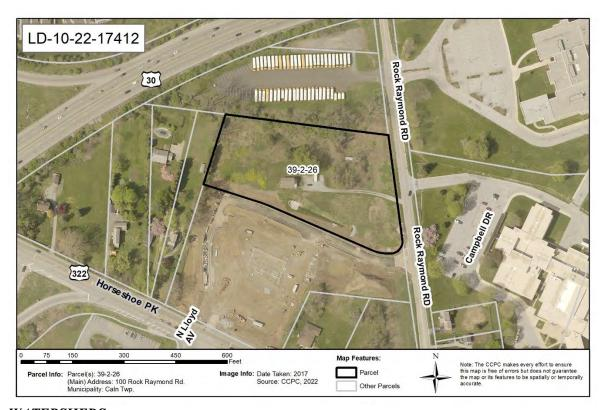
Re: Conditional Use and Preliminary/Final Land Development - Ducklings Early Learning Center

# Caln Township - CU-10-22-17411, LD-10-22-17412

#### **COUNTY POLICY:**

#### **LANDSCAPES:**

1. The site is located within the **Urban Center Landscape** designation of *Landscapes3*, the 2018 County Comprehensive Plan. The vision for the **Urban Center Landscape** is historic downtown and established neighborhoods serving as civic, economic, and population centers with a traditional town character, accommodating substantial future growth at a medium to high intensity. Transportation infrastructure improvements and amenities supporting a walkable community should be provided and integrated into the public transportation and roadway systems. The proposed conditional use and land development is consistent with the objectives of the **Urban Center Landscape**.



#### **WATERSHEDS:**

- 2. *Watersheds*, the water resources component of *Landscapes3*, indicates the proposed development is located within the Brandywine Creek watershed. *Watersheds*' highest priority land use objectives within this watershed are:
  - reduce stormwater runoff,
  - restore water quality of "impaired" streams, and
  - protect vegetated riparian corridors.

Watersheds can be accessed at www.chesco.org/water.

3. Land disturbance and land development activities that occur within Chester County must comply with the *County-wide Act 167 Stormwater Management Plan for Chester County, PA* (July 2013) and the associated Act 167 stormwater management ordinance standards adopted by each municipality.

Re: Conditional Use and Preliminary/Final Land Development - Ducklings Early Learning Center

# Caln Township - CU-10-22-17411, LD-10-22-17412

#### PRIMARY ISSUES:

4. The applicant has requested a waiver from the Caln Township Subdivision and Land Development Ordinance's requirements for sidewalks. Sidewalks are an essential design element for new construction in the **Urban Center Landscape**. "Connect" Objective C of *Landscapes3*, the 2018 County Comprehensive Plan, is to provide universally accessible sidewalks, trails, and public transit connections to create a continuous active transportation network within designated growth areas.

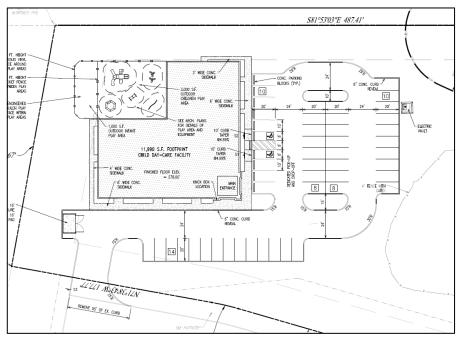
We suggest that the Township consider how this waiver will relate to safe pedestrian circulation, especially because the Royal Farms facility is located nearby, which may attract staff and parents. Therefore, we recommend that the applicant provide sidewalks as required by the Township Subdivision and Land Development Ordinance. The applicant and Township should refer to the Pedestrian Facilities Design Element of the County Planning Commission's Multimodal Circulation Handbook (2016 Update) in its design of the proposed pedestrian facilities. The Handbook is available online at: <a href="https://www.chesco.org/documentcenter/view/27042">www.chesco.org/documentcenter/view/27042</a>.

PennDOT's Design Manual 2-Chapter 6: Pedestrian Facilities and the Americans with Disabilities Act (ADA) recommend that sidewalks be a minimum of 5 feet in width. Additional information on this topic is provided in the Pedestrian Facilities Design Element of the County Planning Commission's <u>Multimodal Circulation Handbook (2016 Update)</u>, which is available online at: <u>www.chescoplanning.org/MuniCorner/MultiModal/02-PedFacs.cfm</u>.

- 5. The applicant should demonstrate how children will be safely dropped-off and picked-up at the facility, and should show how potential conflicts between vehicles and pedestrians will be avoided.
- 6. The plan shows 50 parking spaces while the plan indicates that 19 spaces are required. We suggest that the applicant and the Township evaluate the anticipated parking demand for this facility, and determine whether all of the proposed parking spaces will be necessary. If fewer spaces are required, we suggest that the extra spaces could be landscaped and held in reserve instead of being paved. The reserve spaces could be converted to paved spaces in the future if it becomes evident that they are actually needed. Reserving parking spaces in this manner can help to reduce initial construction costs, limit the creation of impervious surfaces, and increase opportunities for landscaping. The spaces farthest from the facility could be reserved.
- 7. We recommend the applicant and Township refer to the Emergency Access design element of the County Planning Commission's <u>Multimodal Circulation Handbook (2016 Update)</u> in its design of the emergency access connections. This design element is available online at: <a href="https://www.chesco.org/DocumentCenter/View/27034">www.chesco.org/DocumentCenter/View/27034</a>. The Township's emergency service providers should be requested to review the plan to ensure that safe access and egress is provided for this site.
- 8. Caln Township should verify that the proposed landscaping plan conforms to the Township's landscape and screening requirements. We suggest that the applicant consider maximizing the use of native tree, shrub, and herbaceous species in the planting areas. Additional street trees should be placed along Rock Raymond Road. We also suggest that the stormwater management facilities could serve as site amenities if additional landscaping was provided.

Re: Conditional Use and Preliminary/Final Land Development - Ducklings Early Learning Center

# Caln Township - CU-10-22-17411, LD-10-22-17412



Detail of Ducklings Early Learning Center Conditional Use and Preliminary/Final Land Development Plan

- 9. The proposed building includes roof areas that may offer opportunities to improve the facility's long-term sustainability and reduce its reliance on energy from the grid, such as designs that incorporate "green roofs," "white roofs" and solar photovoltaic energy systems. Green roofs can reduce a building's stormwater runoff, improve insulation, increase the longevity of the roof system, and reduce heating and cooling costs. White roofs can help reflect solar radiation and also reduce cooling costs. Photovoltaic energy systems can improve the facility's long-term sustainability and reduce its reliance on energy from the grid. Additional information on green roofs is available at: <a href="https://www.chescoplanning.org/MuniCorner/eTools/05-GreenRoofs.cfm">https://www.chescoplanning.org/MuniCorner/eTools/05-GreenRoofs.cfm</a>. Additional information on alternative energy systems such as photovoltaic systems is available at: <a href="https://www.dvrpc.org/EnergyClimate/AEOWG/">https://www.dvrpc.org/EnergyClimate/AEOWG/</a>.
- 10. The plan indicates that a Columbia Gas Transmission easement is located in the site. The size and intensity of the proposed development and its proximity to a major transmission pipeline may result in designation or expansion of a High Consequence Area (HCA). The US Department of Transportation's Pipelines and Hazardous Materials Safety Administration guidelines require pipeline operators to map HCAs for new pipelines and update existing HCAs. Location within an HCA requires that pipeline operators meet a higher standard of safety. For additional information about the implications of an HCA, see this page on the CCPC Pipeline Information Center: <a href="https://www.chescoplanning.org/pic/HCA.cfm">https://www.chescoplanning.org/pic/HCA.cfm</a>.

We recommend that any habitable development be set back consistent with the guidelines provided in accordance with the "Potential Impact Radius" shown in the graph located at the Chester County Pipeline Information Center: <a href="www.chescoplanning.org/pic/introduction.cfm">www.chescoplanning.org/pic/introduction.cfm</a>.

11. The Township should receive written confirmation that the applicant meets all licensing and registration requirements regulated by the Pennsylvania Department of Public Welfare - Office of Children, Youth and Families, and any other applicable state regulations pertaining to child daycare facilities.

Re: Conditional Use and Preliminary/Final Land Development - Ducklings Early Learning Center

# Caln Township - CU-10-22-17411, LD-10-22-17412

12. The County Planning Commission's <u>Multimodal Circulation Handbook</u> (2016 Update), which is available online at: <u>www.chescoplanning.org/resources/PubsTransportation.cfm</u>, classifies Rock Raymond Road (State Route 4017) as a local distributor. The Handbook (page 183) recommends a 50 foot-wide right-of-way for local distributor roads to accommodate future road and infrastructure improvements. We recommend that the applicant and the Township contact PennDOT to determine the appropriate right-of-way to be reserved for this section of Rock Raymond Road. We suggest that this area be identified as a dedicated right-of-way, and be offered for dedication to PennDOT.

13. The Township Board of Commissioners should address the conditional use application prior to the consideration of the land development application. This will permit the Board of Supervisors to impose reasonable conditions on subsequent plan applications. The Board of Commissioners would also be permitted to "...attach such reasonable conditions and safeguards, in addition to those expressed in the ordinance, as it may deem necessary to implement the purposes of ...the zoning ordinance." (Pennsylvania Municipalities Planning Code, Section 913.2(a)).

#### **ADMINISTRATIVE ISSUES:**

- 14. The applicant should contact the office of the Chester County Conservation District (telephone #610-455-1360) for information and clarification on erosion control measures. The provisions of the Commonwealth Erosion Control Regulations may apply to the project and may require an Earth Disturbance Permit or a National Pollutant Discharge Elimination System permit for discharge of stormwater from construction activities. Additional information on this topic is provided online at: https://www.chesco.org/284/ErosionStormwater.
- 15. A minimum of four copies of the plan should be presented at the Chester County Planning Commission for endorsement to permit recording of the final plan in accord with the procedures of Act 247, the Pennsylvania Municipalities Planning Code, and to meet the requirements of the Recorder of Deeds, and the Assessment Office.

This report does not review the plan for compliance to all aspects of your ordinance, as this is more appropriately done by agents of Caln Township. However, we appreciate the opportunity to review and comment on this plan. The staff of the Chester County Planning Commission is available to you to discuss this and other matters in more detail.

Sincerely,

Wes Bruckno, AICP Senior Review Planner

Wes Bruckno

cc: DL Howell & Associates, Inc. Chester County Conservation District Newlin Homes, Inc., c/o Paul McLaughlin Ducklings Early Learning Center



COMMISSIONERS Marian D. Moskowitz Josh Maxwell Michelle Kichline

Brian N. O'Leary, AICP Executive Director

PLANNING COMMISSION Government Services Center, Suite 270 601 Westtown Road P. O. Box 2747 West Chester, PA 19380-0990

Fax (610) 344-6515



November 17, 2022

(610) 344-6285

Linda Csete, Manager/Secretary Charlestown Township PO Box 507 Devault, PA 19432-0507

Re: Final Subdivision - Alleva Lot Consolidation Plan

# Charlestown Township - SD-10-22-17434

Dear Ms. Csete:

A Final Subdivision Plan entitled "Alleva Lot Consolidation Plan", prepared by Chester Valley Engineers Inc., and dated October 7, 2022, was received by this office on October 25, 2022. This plan is reviewed by the Chester County Planning Commission in accord with the provisions of Section 502 of the Pennsylvania Municipalities Planning Code. We offer the following comments on the proposed Subdivision for your consideration.

#### **PROJECT SUMMARY:**

Location: north of Merlin Road, west of Church Road

Site Acreage: 20.05 Lots/Units: 1 lot

Proposed Land Use: Single Family Residential

Municipal Land Use Plan Designation: Rural

UPI#: 35-1-13.1, 35-1-13

#### **PROPOSAL:**

The applicant proposes the consolidation of two existing lots into a single 20.053 acre lot. The project site, which is served by on-site water and sewer facilities, is located in the FR-Farm Residential zoning district.

**RECOMMENDATION:** The County Planning Commission recommends that the issues raised in this letter should be addressed and all Township issues should be resolved before action is taken on this subdivision plan.

> email: ccplanning@chesco.org website: www.chescoplanning.org

Re: Final Subdivision - Alleva Lot Consolidation Plan

# Charlestown Township - SD-10-22-17434

#### **COUNTY POLICY:**

#### **LANDSCAPES:**

1. The project site is located within the **Rural Landscape** designation of <u>Landscapes3</u>, the 2018 County Comprehensive Plan. The vision for the **Rural Landscape** is the preservation of significant areas of open space, critical natural areas, and cultural resources with a limited amount of context sensitive development permitted to accommodate residential and farm needs. The proposed subdivision is consistent with the objectives of the **Rural Landscape**.



#### **PRIMARY ISSUES:**

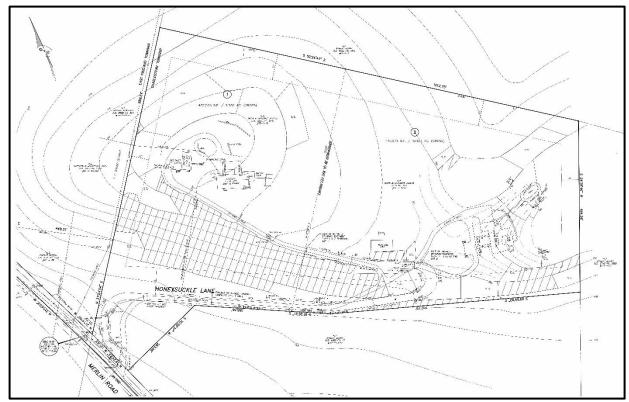
2. The applicant should consider creating a cross access easement that would ensure perpetual access to both lots if either parcel were to change hands at some future time.

#### **ADMINISTRATIVE ISSUES:**

- 3. According to County Tax Assessment records, the land of the proposed subdivision appears to be subject to an Act 319 (Clean and Green) covenant. We advise the applicant to contact the Chester County Assessment Office (telephone #610-344-6105) regarding this subdivision. Additional information on this topic is provided online at: <a href="https://www.chesco.org/256/Act-319---Clean-Green">www.chesco.org/256/Act-319---Clean-Green</a>.
- 4. The applicant is requesting nine waivers from the provisions of the Township Subdivision and Land Development Ordinance. Waiver requests should only be granted following the determination that the proposed project either meets the purpose of these requirements or does not create the impacts that these provisions are intended to manage.

Re: Final Subdivision - Alleva Lot Consolidation Plan

# Charlestown Township - SD-10-22-17434



Detail of the proposed subdivision plan.

5. A minimum of four (4) copies of the plan should be presented at the Chester County Planning Commission for endorsement to permit recording of the final plan in accord with the procedures of Act 247, the Pennsylvania Municipalities Planning Code, and to meet the requirements of the Recorder of Deeds and the Assessment Office.

This report does not review the plan for compliance to all aspects of your ordinance, as this is more appropriately done by agents of Charlestown Township. However, we appreciate the opportunity to review and comment on this plan. The staff of the Chester County Planning Commission is available to you to discuss this and other matters in more detail.

Sincerely,

Glenn Bentley Senior Review Planner

cc: Drew & Marjorie Alleva Chester Valley Engineers, Inc. Chester County Assessment Office



COMMISSIONERS Marian D. Moskowitz Josh Maxwell Michelle Kichline

Brian N. O'Leary, AICP Executive Director PLANNING COMMISSION Government Services Center, Suite 270 601 Westtown Road P. O. Box 2747 West Chester, PA 19380-0990

(610) 344-6285 Fax (610) 344-6515

November 10, 2022

James Logan, Manager Coatesville City 1 City Hall Place Coatesville, PA 19320

Re: Minor Subdivision – Coatesville Land, Inc. # City of Coatesville - SD-11-22-17448

Dear Mr. Logan:

A subdivision plan entitled "Coatesville Land, Inc.", prepared by Blue Marsh Associates, Inc. and dated May 27, 2022, was received by this office on November 8, 2022. This plan is reviewed by the Chester County Planning Commission in accord with the provisions of Section 502 of the Pennsylvania Municipalities Planning Code. We offer the following comments on the proposed subdivision for your consideration.

#### **PROJECT SUMMARY:**

Location: North of East Lincoln Highway, (State Route 3070),

south of East Diamond Street and west of North Ninth

Avenue

Site Acreage: 1.22 acres

Lots: 2 lots to be merged into one

Proposed Land Use: Commercial

Municipal Land Use Designation: East End Revitalization Area UPI#: 16-6-301, 16-6-300, 16-6-299

#### **PROPOSAL:**

The applicant proposes the merger of two lots into one lot. The site, which is served by public water and sewer facilities, is located in the City of Coatesville C-3 Commercial zoning district. The site contains two commercial facilities, and no additional development is proposed by this plan.

**RECOMMENDATION:** The Chester County Planning Commission has no planning issues with this subdivision application. All City issues should be resolved before action is taken on this plan.

email: ccplanning@chesco.org • website: www.chescoplanning.org

Re: Minor Subdivision – Coatesville Land, Inc. # City of Coatesville - SD-11-22-17447

#### **COUNTY POLICY:**

#### **LANDSCAPES:**

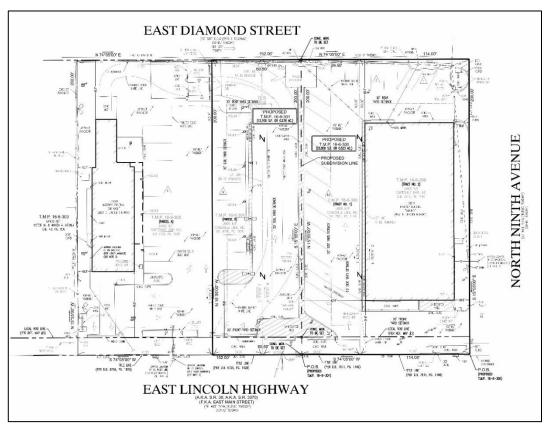
1. The project site is located within the **Urban Center Landscape** designation of **Landscapes3**, the 2018 County Comprehensive Plan. The vision for the **Urban Center Landscape** is historic downtown and established neighborhoods serving as civic, economic, and population centers with a traditional town character, accommodating substantial future growth at a medium to high intensity. Transportation infrastructure improvements and amenities supporting a walkable community should be provided and integrated into the public transportation and roadway systems. The proposed subdivision is consistent with the objectives of the **Urban Center Landscape**.



#### **COMMENT**:

2. In the future, we suggest that the applicant consider adding street landscaping and upgrades to the curbing to better define the parking areas.

Re: Minor Subdivision – Coatesville Land, Inc. # City of Coatesville - SD-11-22-17447



Detail of Coatesville Land, Inc. Minor Subdivision Plan

#### ADMINISTRATIVE ISSUE:

3. A minimum of four copies of the plan should be presented at the Chester County Planning Commission for endorsement to permit recording of the final plan in accord with the procedures of Act 247, the Pennsylvania Municipalities Planning Code, and to meet the requirements of the Recorder of Deeds and the Assessment Office.

This report does not review the plan for compliance to all aspects of your ordinance, as this is more appropriately done by agents of the City of Coatesville. However, we appreciate the opportunity to review and comment on this plan. The staff of the Chester County Planning Commission is available to you to discuss this and other matters in more detail.

Sincerely,

Wes Bruckno, AICP Senior Review Planner

les Bruckno

cc: Blue Marsh Associates, Inc.
 Coatesville Land, Inc.
 Anthony Antonelli, District Permits Manager, PennDOT
 Francis J. Hanney, PennDOT



COMMISSIONERS Marian D. Moskowitz Josh Maxwell Michelle Kichline

Brian N. O'Leary, AICP Executive Director

PLANNING COMMISSION Government Services Center, Suite 270 601 Westtown Road P. O. Box 2747 West Chester, PA 19380-0990

(610) 344-6285 Fax (610) 344-6515



November 15, 2022

Steven Landes, Township Manager Honey Brook Township PO Box 1281 Honey Brook, PA 19344

Re: Final Land Development - Maple Inn Estates # Honey Brook Township - LD-10-22-17417

Dear Mr. Landes:

A final land development plan entitled "Maple Inn Estates", prepared by D.L. Howell Associates, dated April 16, 2021 and revised on October 6, 2022, was received by this office on October 18, 2022. This plan is reviewed by the Chester County Planning Commission in accord with the provisions of Section 502 of the Pennsylvania Municipalities Planning Code. We offer the following comments on the proposed land development for your consideration.

#### **PROJECT SUMMARY:**

Location: North side of Horseshoe Pike (State Route 322), west of North

Birdell Road

Site Acreage: 4.24 acres
Units: 24 dwellings
Proposed Land Use: Townhouse

New Parking Spaces: 48 driveway spaces, 24 visitor spaces

Municipal Land Use Plan Designation: Low Density Residential

UPI#: 22-8-6.1

#### **PROPOSAL:**

The applicant proposes the construction of 24 residential units. The site, which will be served by public water and public sewer facilities, is located in the Honey Brook Township MU-R Mixed Use Residential zoning district.

<u>RECOMMENDATION:</u> The County Planning Commission recommends that the issues raised in our previous review letter of May 26, 2022 (CCPC # 04-21-16735) should be addressed, and all Honey Brook Township issues should be resolved before action is taken on this land development plan.

#### **BACKGROUND:**

1. The Chester County Planning Commission has previously reviewed a land development proposal for this site, and our review, CCPC# 04-21-16735, was submitted to the Township in a letter dated May 26, 2021. We have no further comments on this land development.

email: ccplanning@chesco.org • website: www.chescoplanning.org

Re: Preliminary Land Development - Maple Inn Estates

# Honey Brook Township - LD-10-22-17417

#### **COUNTY POLICY:**

#### **LANDSCAPES:**

2. The site is located within the **Rural Landscape** designation of <u>Landscapes</u>3, the 2018 County Comprehensive Plan. This landscape consists of open and wooded lands with scattered villages, farms and residential uses. The vision for the **Rural Landscape** is the preservation of significant areas of open space, critical natural areas, and cultural resources with a limited amount of context sensitive development permitted to accommodate residential and farm needs. The proposed land development is consistent with the objectives of the **Rural Landscape**.



#### **WATERSHEDS:**

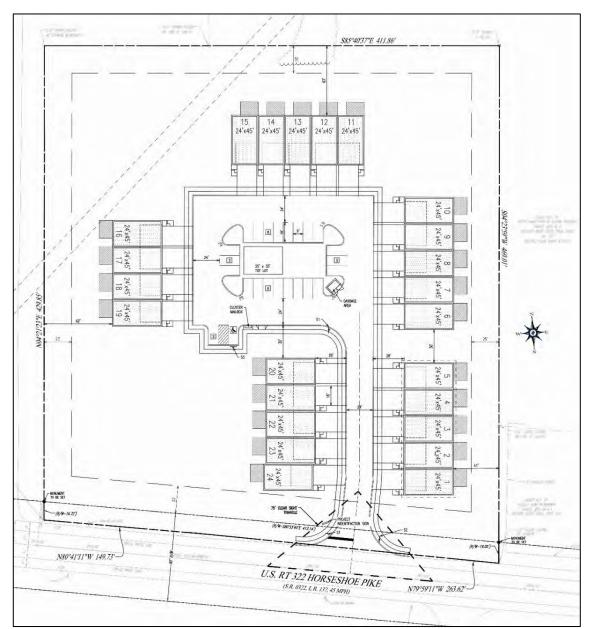
- 3. *Watersheds*, the water resources component of *Landscapes3*, indicates the proposed development is located within the West Branch of the Brandywine Creek. *Watersheds'* highest priority land use objectives within this watershed are:
  - reduce stormwater runoff,
  - restore water quality of "impaired" streams, and
  - protect vegetated riparian corridors.

*Watersheds* can be accessed at <u>www.chesco.org/water</u>.

4. Erosion Control Regulations may apply to the project and may require an Earth Disturbance Permit or a National Pollutant Discharge Elimination System permit for discharge of stormwater from construction activities.

Re: Preliminary Land Development - Maple Inn Estates

# Honey Brook Township - LD-10-22-17417



Detail of Maple Inn Estates Final Land Development Plan

#### **ADMINISTRATIVE ISSUES:**

- 5. A Pennsylvania Department of Transportation permit is required for new or revised access and should be identified on the final plan as required by Section 508(6) of the Municipalities Planning Code.
- 6. A minimum of four copies of the plan should be presented at the Chester County Planning Commission for endorsement to permit recording of the final plan in accord with the procedures of Act 247, the Pennsylvania Municipalities Planning Code, and to meet the requirements of the Recorder of Deeds, and the Assessment Office.

Re: Preliminary Land Development - Maple Inn Estates

# Honey Brook Township - LD-10-22-17417

This report does not review the plan for compliance to all aspects of your ordinance, as this is more appropriately done by agents of Honey Brook Township. However, we appreciate the opportunity to review and comment on this plan. The staff of the Chester County Planning Commission is available to you to discuss this and other matters in more detail.

Sincerely,

Wes Bruckno, AICP Senior Review Planner

Wes Bruckno

cc: Anthony Antonelli, District Permits Manager, PennDOT

Francis J. Hanney, PennDOT

Chester County Conservation District

D.L. Howell Associates Maple Inn Associates



COMMISSIONERS Marian D. Moskowitz Josh Maxwell Michelle Kichline

Brian N. O'Leary, AICP Executive Director

PLANNING COMMISSION Government Services Center, Suite 270 601 Westtown Road P. O. Box 2747 West Chester, PA 19380-0990

(610) 344-6285 Fax (610) 344-6515



November 17, 2022

Warren Obenski, Township Manager/Secretary Honey Brook Township 500 Suplee Road Honey Brook, PA 19344

Re: Preliminary Land Development - Upward Investments LLC Preliminary Land Development

Plan

# Honey Brook Township - LD-10-22-17421

Dear Mr. Obenski:

A preliminary land development plan entitled "Upward Investments LLC Preliminary Land Development Plan", prepared by Commonwealth Engineers, and dated October 7, 2022, was received by this office on October 19, 2022. This plan is reviewed by the Chester County Planning Commission in accord with the provisions of Section 502 of the Pennsylvania Municipalities Planning Code. We offer the following comments on the proposed land development for your consideration.

#### **PROJECT SUMMARY:**

Location: South side of Horseshoe Pike (State Route 322)

Site Acreage: 17.78 acres
Lots/Units: 1 lot/1 structure
Non-Res. Square Footage: 35,170 square feet

Proposed Land Use: Warehouse New Parking Spaces: 44 spaces

Municipal Land Use Plan Designation: Mixed use - Employment/Industrial overlay

UPI#: 22-3-63

#### **PROPOSAL:**

The applicant proposes the construction of a 35,170 square foot building and 44 parking spaces. The site, which will be served by public water and public sewer, is located in the Honey Brook Township Business Industrial zoning district.

<u>RECOMMENDATION:</u> The County Planning Commission recommends that the issues raised in this letter should be addressed and all Honey Brook Township issues should be resolved before action is taken on this land development plan.

email: ccplanning@chesco.org • website: www.chescoplanning.org

Re: Preliminary Land Development - Upward Investments LLC Preliminary Land Development

Plan

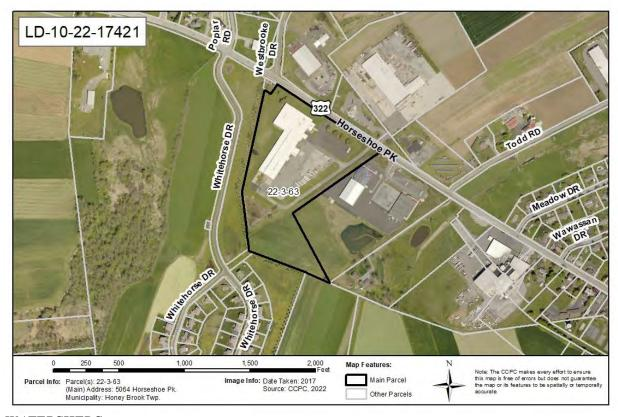
# Honey Brook Township - LD-10-22-17421

#### **COUNTY POLICY:**

#### **LANDSCAPES:**

 The site is located within the Rural Landscape designation of <u>Landscapes3</u>, the 2018 County Comprehensive Plan. This landscape consists of open and wooded lands with scattered villages, farms and residential uses. The vision for the Rural Landscape is the preservation of significant areas of open space, critical natural areas, and cultural resources with a limited amount of context sensitive development permitted to accommodate residential and farm needs.

An **Urban Center Landscape** designation is located to the east. The vision for the **Urban Center Landscape** is historic downtown and established neighborhoods serving as civic, economic, and population centers with a traditional town character, accommodating substantial future growth at a medium to high intensity. The proposed land development is consistent with the objectives of the **Rural Landscape** because it is consistent with the land uses in the area and is also consistent with the nearby **Urban Center Landscape**.



#### **WATERSHEDS:**

- 2. *Watersheds*, the water resources component of *Landscapes3*, indicates the proposed development is located within the West Branch of the Brandywine Creek. *Watersheds*' highest priority land use objectives within this watershed are:
  - reduce stormwater runoff,
  - restore water quality of "impaired" streams, and
  - protect vegetated riparian corridors.

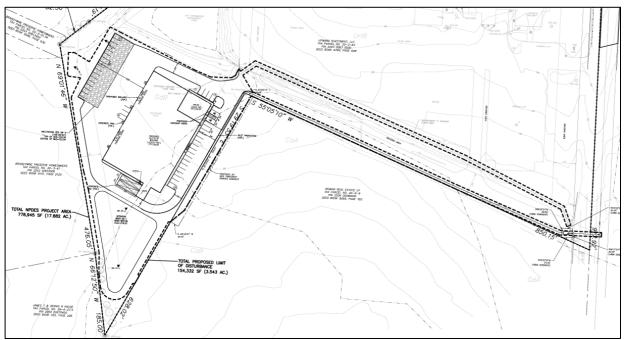
Watersheds can be accessed at www.chesco.org/water.

Re: Preliminary Land Development - Upward Investments LLC Preliminary Land Development

Plan

# Honey Brook Township - LD-10-22-17421

3. Erosion Control Regulations may apply to the project and may require an Earth Disturbance Permit or a National Pollutant Discharge Elimination System permit for discharge of stormwater from construction activities.



Detail of Upward Investments LLC Preliminary Land Development Plan

## **PRIMARY ISSUES:**

- 4. We suggest that the applicant and Township investigate the possibility of providing emergency access to this site. Additional information on this topic is available online at: <a href="https://www.chesco.org/DocumentCenter/View/27034">www.chesco.org/DocumentCenter/View/27034</a>.
- 5. The County Planning Commission's <u>Multimodal Circulation Handbook</u> (2016 Update), which is available online at <u>www.chescoplanning.org/resources/PubsTransportation.cfm</u>, classifies Horseshoe Pike (State Route 322) as a major arterial. The Handbook (page 183) recommends an 100 foot-wide right-of-way for major arterial roads to accommodate future road and infrastructure improvements. We recommend that the applicant and the Township contact PennDOT to determine the appropriate right-of-way to be reserved for this section of Horseshoe Pike. We suggest that this area be identified as a dedicated right-of-way, and be offered for dedication to PennDOT.
- 6. The plan shows 44 parking spaces. We suggest that the applicant and the Township evaluate the anticipated parking demand for this facility, and determine whether all of the proposed parking spaces will be necessary. If fewer spaces are required, we suggest that the extra spaces could be landscaped and held in reserve instead of being paved. The reserve spaces could be converted to paved spaces in the future if it becomes evident that they are actually needed. Reserving parking spaces in this manner can help to reduce initial construction costs, limit the creation of impervious surfaces, and increase opportunities for landscaping. We also suggest that additional landscaping could be provided along the eastern sides of the site.

Re: Preliminary Land Development - Upward Investments LLC Preliminary Land Development

Plan

# Honey Brook Township - LD-10-22-17421

#### ADMINISTRATIVE ISSUES:

7. A Pennsylvania Department of Transportation permit is required for new or revised access and should be identified on the final plan as required by Section 508(6) of the Municipalities Planning Code.

8. A minimum of four copies of the plan should be presented at the Chester County Planning Commission for endorsement to permit recording of the final plan in accord with the procedures of Act 247, the Pennsylvania Municipalities Planning Code, and to meet the requirements of the Recorder of Deeds, and the Assessment Office.

This report does not review the plan for compliance to all aspects of your ordinance, as this is more appropriately done by agents of Honey Brook Township. However, we appreciate the opportunity to review and comment on this plan. The staff of the Chester County Planning Commission is available to you to discuss this and other matters in more detail.

Sincerely,

Wes Bruckno, AICP Senior Review Planner

Wes Bruckno

cc: Commonwealth Engineers
Anthony Antonelli, District Permits Manager, PennDOT
Francis J. Hanney, PennDOT
Upward Investments LLC
Chester County Conservation District



COMMISSIONERS Marian D. Moskowitz Josh Maxwell Michelle Kichline

Brian N. O'Leary, AICP Executive Director PLANNING COMMISSION Government Services Center, Suite 270 601 Westtown Road P. O. Box 2747 West Chester, PA 19380-0990

(610) 344-6285 Fax (610) 344-6515

ANTOR MO OUR MOUNT OF THE PROPERTY OF THE PROP

November 15, 2022

Deborah Kinney, Township Secretary/Treasurer Lower Oxford Township 220 Township Road Oxford, PA 19363

Re: Preliminary/Final Subdivision - Mitchell K. Glenn # Lower Oxford Township - SD-10-22-17431

Dear Ms. Kinney:

A Preliminary/Final Subdivision Plan entitled "Mitchell K. Glenn", prepared by Concord Land Planners & Surveyors, and dated May 3, 2022, was received by this office on October 24, 2022. This plan is reviewed by the Chester County Planning Commission in accord with the provisions of Section 502 of the Pennsylvania Municipalities Planning Code. We offer the following comments on the proposed Subdivision for your consideration.

#### **PROJECT SUMMARY:**

Location: on the east side of Forge Road, south of Fairview Road

Site Acreage: 51.17 Lots/Units: 2 lots

Proposed Land Use: Single Family Residential, Farm/Pasture Land

Municipal Land Use Plan Designation: Agricultural

UPI#: 56-7-46, 56-7-42.1

## **PROPOSAL:**

The applicant proposes the revision of the lot lines of two existing lots to create two residential lots and revising the lot line of the adjacent agricultural lot. The project site, which will be served by on-site water and sewer, is located in the R-1 Residential zoning district.

<u>RECOMMENDATION:</u> The County Planning Commission recommends that the issues raised in this letter should be addressed and all Township issues should be resolved before action is taken on this subdivision plan.

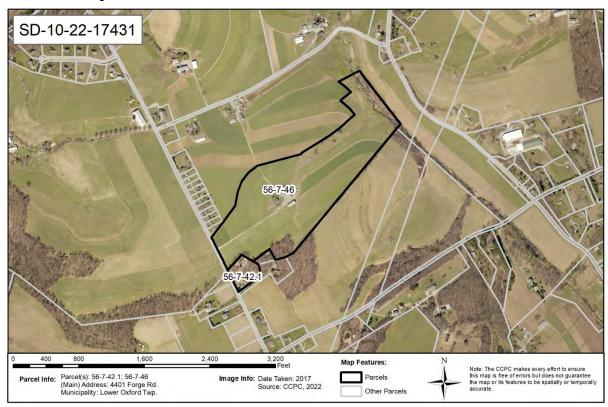
email: ccplanning@chesco.org • website: www.chescoplanning.org

Re: Preliminary/Final Subdivision - Mitchell K. Glenn # Lower Oxford Township - SD-10-22-17431

## **COUNTY POLICY:**

## **LANDSCAPES:**

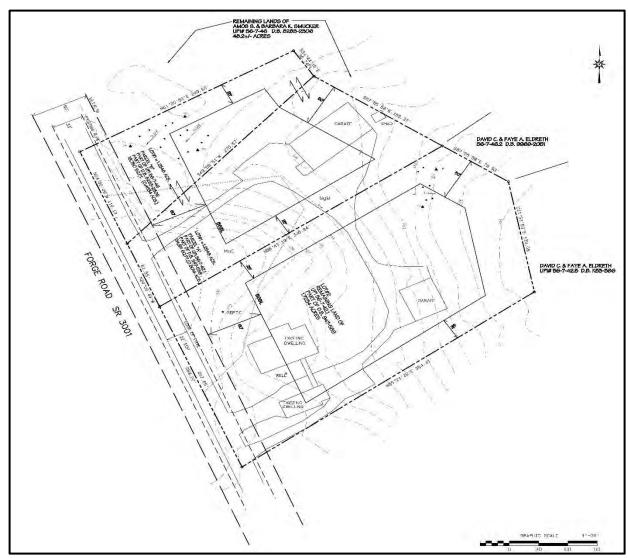
 The project site is located within the Agricultural Landscape designation of <u>Landscapes</u>3, the 2018 County Comprehensive Plan. The vision for the Agricultural Landscape is very limited development occurring at very low densities to preserve prime agricultural soils and farm operations. The proposed subdivision is consistent with the objectives of the Agricultural Landscape.



#### **ADMINISTRATIVE ISSUES:**

- 2. According to County Tax Assessment records, the larger Smucker parcel of the proposed subdivision appears to be subject to an Act 319 (Clean and Green) covenant. We advise the applicant to contact the Chester County Assessment Office (telephone #610-344-6105) regarding this subdivision. Additional information on this topic is provided online at: <a href="https://www.chesco.org/256/Act-319---Clean-Green">www.chesco.org/256/Act-319---Clean-Green</a>.
- 3. We recommend that the area within the Ultimate Right-of-Way on the east side of Forge Road (S.R. 3001) be offered to PennDOT for dedication. The applicant should determine if the subdivision activity will require a revised Highway Occupancy Permit from PennDOT.
- 4. A minimum of four (4) copies of the plan should be presented at the Chester County Planning Commission for endorsement to permit recording of the final plan in accord with the procedures of Act 247, the Pennsylvania Municipalities Planning Code, and to meet the requirements of the Recorder of Deeds and the Assessment Office.

Re: Preliminary/Final Subdivision - Mitchell K. Glenn # Lower Oxford Township - SD-10-22-17431



Detail of the subdivision plan

This report does not review the plan for compliance to all aspects of your ordinance, as this is more appropriately done by agents of Lower Oxford Township. However, we appreciate the opportunity to review and comment on this plan. The staff of the Chester County Planning Commission is available to you to discuss this and other matters in more detail.

Sincerely,

Glenn Bentley Senior Review Planner

cc: Mitchell K. Glenn
Concord Land Planners & Surveyors, Inc.
Chester County Assessment Office



COMMISSIONERS Marian D. Moskowitz Josh Maxwell Michelle Kichline

Brian N. O'Leary, AICP Executive Director

PLANNING COMMISSION Government Services Center, Suite 270 601 Westtown Road P. O. Box 2747 West Chester, PA 19380-0990

(610) 344-6285 Fax (610) 344-6515

ANN SO THE WAY OF THE

November 22, 2022

Erica Batdorf, Manager North Coventry Township 845 South Hanover Street Pottstown, PA 19465

Re: Preliminary Subdivision and Land Development - Specht Property

Worth Coventry Township - SD-10-22-17415, LD-10-22-17416

Dear Ms. Batdorf:

A preliminary subdivision and land development plan entitled "Specht Property", prepared by DL Howell & Associates, Inc. and dated September 20, 2022, was received by this office on October 17, 2022. This plan is reviewed by the Chester County Planning Commission in accord with the provisions of Section 502 of the Pennsylvania Municipalities Planning Code. We offer the following comments on the proposed subdivision and land development plan for your consideration.

## **PROJECT SUMMARY:**

Location: North side of West Cedarville Road, east of Pottstown Pike

(State Route 100), south of Schuylkill Road (State Route 724)

Site Acreage: 10.40 acres

Lots/Units: 3 lots; 47 townhouse units

Proposed Land Use: Townhouse
New Parking Spaces: 188 spaces
Municipal Land Use Plan Designation: Town Center

UPI#: 17-3-105, 17-3-103, 17-3-102

## **PROPOSAL:**

The applicant proposes the merger of three lots into one lot and the construction of 47 townhouses. The site, which will be served by public water and sewer facilities, is located in the North Coventry Township TC-2 Town Center Mixed Use zoning district.

<u>RECOMMENDATION:</u> The County Planning Commission recommends that the issues raised in this letter should be addressed and all North Coventry Township issues should be resolved before action is taken on this subdivision and land development plan.

email: ccplanning@chesco.org • website: www.chescoplanning.org

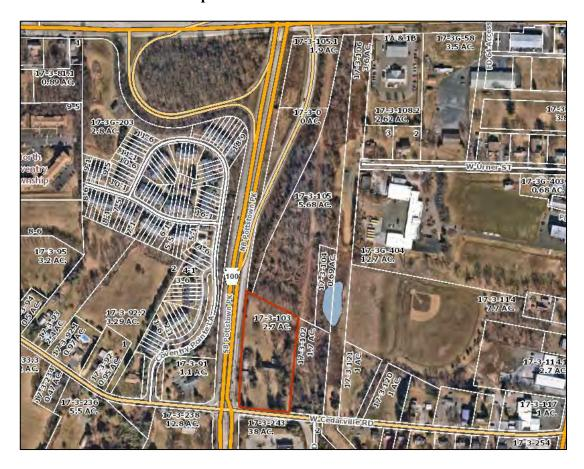
Re: Preliminary Subdivision and Land Development - Specht Property

Worth Coventry Township - SD-10-22-17415, LD-10-22-17416

## **COUNTY POLICY:**

## **LANDSCAPES:**

1. The site is located within the **Suburban Center Landscape** designation of <u>Landscapes</u>3, the 2018 County Comprehensive Plan. The vision for the **Suburban Center Landscape** is regional economic, population and transportation centers with varying land uses, accommodating substantial future growth of medium to high intensity. Repurposing obsolete structures and sites and encouraging sustainable development will be critical as suburban centers grow, and transportation infrastructure and amenities will need to expand to create an integrated multimodal network. The proposed subdivision and land development is consistent with the objectives of the **Suburban Center Landscape**.



## **WATERSHEDS:**

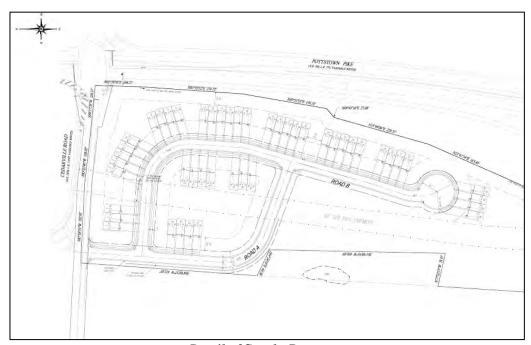
- 2. *Watersheds*, the water resources component of *Landscapes3*, indicates the proposed development is located within the Schuylkill River watershed. *Watersheds*' highest priority land use objectives within this watershed are:
  - implement comprehensive stormwater management,
  - restore water quality of "impaired" streams, and
  - protect vegetated riparian corridors.

Watersheds can be accessed at www.chesco.org/water.

Re: Preliminary Subdivision and Land Development - Specht Property

Worth Coventry Township - SD-10-22-17415, LD-10-22-17416

3. Land disturbance and land development activities that occur within Chester County must comply with the *County-wide Act 167 Stormwater Management Plan for Chester County, PA* (July 2013) and the associated Act 167 stormwater management ordinance standards adopted by each municipality.



Detail of Specht Property
Preliminary Subdivision and Land Development Plan

## **PRIMARY ISSUES:**

4. The plan indicates that a gas pipeline easement is located in the site (Williams Gas Pipeline-Transco). The size and intensity of the proposed development and its proximity to a major transmission pipeline may result in designation or expansion of a High Consequence Area (HCA). The US Department of Transportation's Pipelines and Hazardous Materials Safety Administration guidelines require pipeline operators to map HCAs for new pipelines and update existing HCAs. Location within an HCA requires that pipeline operators meet a higher standard of safety. For additional information about the implications of an HCA, see this page on the CCPC Pipeline Information Center: <a href="https://www.chescoplanning.org/pic/HCA.cfm">https://www.chescoplanning.org/pic/HCA.cfm</a>.

We recommend that any habitable development be set back consistent with the guidelines provided in accordance with the "Potential Impact Radius" shown in the graph located at the Chester County Pipeline Information Center: <a href="https://www.chescoplanning.org/pic/introduction.cfm">www.chescoplanning.org/pic/introduction.cfm</a>.

5. This site's location near roadways with heavy traffic volumes, its narrow shape and the location of the pipeline are all design limitations. We suggest that the applicant consider alternative designs for this site that can place the dwellings father from the Pottstown Pike to reduce the perception of road noise, and which can provide more usable open space.

We recommend that the applicant consider a multi-family design that is permitted under Zoning Ordinance Section 370-20(B)(h), which can potentially result in a structure(s) farther from Pottstown

Re: Preliminary Subdivision and Land Development - Specht Property

Worth Coventry Township - SD-10-22-17415, LD-10-22-17416

Pike. Alternatively, the applicant can consider the design scenario below, which can also result in more separation from Pottstown Pike and the creation of a central open space area.



FOR ILLUSTRATIVE PURPOSES ONLY

Base drawing from "Land Development Plan", Sheet C01.3, DL Howell, 09/12/2022

The intent of the above illustration is to express opportunities to:

- A. Deemphasize garage doors. Ideally, garage doors should not directly face onto streets so the public streetscape emphasizes pedestrian scaled elements like porches, front doors, and landscaping.
- B. Use alleys. Rear alley access eliminates the need for a driveway entrance from the street, which allows for less disjointed frontages, space for street trees and greater walkability.
- C. **Include trails.** Trails provide recreational opportunities that encourage healthy lifestyles and enhance the quality of life within a community. In addition to an onsite trail loop, a trail connection to Schuylkill Road and the adjacent businesses is also recommended.
- D. **Maintain open space buffers.** Maximize buffer areas to protect existing open space character along roadways and minimize visual impacts of new development. A greater buffer area along Pottstown Pike would help minimize the impacts of roadway noise and increase privacy for the proposed development.
- E. Centralize the common green space. A central location of open space improves access to all residents of the development. In the illustration, all units front common open space. Amenities, such as a playground and gazebo, are also shown.

Re: Preliminary Subdivision and Land Development - Specht Property

Worth Coventry Township - SD-10-22-17415, LD-10-22-17416

- 6. We suggest that the stormwater management basins be provided with landscaping to help them serve as a site amenity. The applicant should consider using naturalized basin designs for the proposed stormwater basin. Features of naturalized basins, including naturalized low-flow channels and seeding with native plant species, can increase water storage, facilitate greater evapotranspiration, increase nutrient uptake and sediment reduction, and provide additional wildlife habitat.
- 7. Some of the wooded areas on the site will be removed during construction. The removal of wooded areas will significantly reduce infiltration and evapotranspiration of stormwater and will result in the generation of additional stormwater runoff that will need to be managed through the construction of the planned stormwater Best Management Practices. The applicant should minimize the removal of trees on the property to the greatest extent possible to reduce the volume of stormwater generated.
- 8. The County Planning Commission's <u>Multimodal Circulation Handbook</u> (2016 Update), which is available online at <u>www.chescoplanning.org/resources/PubsTransportation.cfm</u>, classifies Pottstown Pike (State Route 100) as a major arterial. The Handbook (page 183) recommends an 80 foot-wide right-of-way for major arterial roads to accommodate future road and infrastructure improvements. The <u>Multimodal Circulation Handbook</u> classifies Schuylkill Road (State Route 724) as a minor arterial with a recommended right-of-way of 100 feet. West Cedarville Road is classified as a minor collector with a right-of-way of 80 feet. We recommend that the applicant and the Township contact PennDOT to determine the appropriate rights-of-way to be reserved for these roads, and that they be offered for dedication to PennDOT.

## **ADMINISTRATIVE ISSUE:**

9. A minimum of four copies of the plan should be presented at the Chester County Planning Commission for endorsement to permit recording of the final plan in accord with the procedures of Act 247, the Pennsylvania Municipalities Planning Code, and to meet the requirements of the Recorder of Deeds, and the Assessment Office.

This report does not review the plan for compliance to all aspects of your ordinance, as this is more appropriately done by agents of North Coventry Township. However, we appreciate the opportunity to review and comment on this plan. The staff of the Chester County Planning Commission is available to you to discuss this and other matters in more detail.

Sincerely,

Wes Bruckno, AICP Senior Review Planner

les Bruckno

cc: DL Howell & Associates, Inc., Chester County Health Department Anthony Antonelli, District Permits Manager, PennDOT Francis J. Hanney, PennDOT Chester County Conservation District



COMMISSIONERS Marian D. Moskowitz Josh Maxwell Michelle Kichline

Brian N. O'Leary, AICP Executive Director

PLANNING COMMISSION Government Services Center, Suite 270 601 Westtown Road P. O. Box 2747 West Chester, PA 19380-0990

(610) 344-6285 Fax (610) 344-6515



November 1, 2022

Pauline Garcia-Allen, Manager Oxford Borough 401 Market Street, P.O. Box 380 Oxford, PA 19363

Re: Conditional Use - Age-Restricted Residential Community - Moran Tract/Enox Land LP

# Oxford Borough - CU-09-22-17386

Dear Ms. Garcia-Allen:

A Conditional Use Plan entitled "Conditional Use Plan", prepared by DL Howell & Associates, Inc., and dated August 5, 2022, was received by this office on September 28, 2022. Although our review is not required by Act 247, the Pennsylvania Municipalities Planning Code as amended, our comments are offered as a planning service at the request of Oxford Borough. This review does not replace the need for an official referral by Oxford Borough of a preliminary or final subdivision or land development plan, as required by the Pennsylvania Municipalities Planning Code.

#### **PROJECT SUMMARY:**

Location: North side of West Locust Street east of the Borough Line

Site Acreage: 63 acres in Oxford Borough

Lots/Units: 101 units

Non-Res. Square Footage: unknown - Community Center

Proposed Land Use: Age Restricted Residential Community

New Parking Spaces: 269

Municipal Land Use Plan Designation: TR-Town Residential

UPI#: 6-7-5

#### **PROPOSAL:**

The applicant proposes the creation of 101 single-family lots, 1 farm lot and 2 open space lots totaling 19.93 acres situated within Oxford Borough. The overall development includes an additional 43 single-family lots, a community center and associated parking and additional open space areas totaling 13.40 acres situated mostly in East Nottingham Township. A small area 0.32 acres of open space is situated in Lower Oxford Township. The project site, which will be served by public water and sewer, is located in the PD-1 Planned Development zoning district in the Borough.

**RECOMMENDATION:** The Borough should consider the comments in this letter before acting on the conditional use application.

email: ccplanning@chesco.org • website: www.chescoplanning.org

Re: Conditional Use - Age-Restricted Residential Community - Moran Tract

# Oxford Borough - CU-09-22-17386

## **BACKGROUND:**

1. The County Planning Commission has recently reviewed two Zoning Ordinance amendments (ZA-08-22-17297 & ZA-08-22-17298) and an associated Subdivision and Land Development Ordinance amendment (SA-08-22-17299) that would permit the Age-Restricted Residential Community use by conditional use in the PD-1- Planned Development zoning district. It is our understanding that these amendments have not yet been adopted by the Borough.

## LANDSCAPES:

- 2. The development site is located within the **Urban Center Landscape** designation of **Landscapes3**, the 2018 County Comprehensive Plan. The vision for the **Urban Center Landscape** is historic downtown and established neighborhoods serving as civic, economic, and population centers with a traditional town character, accommodating substantial future growth at a medium to high intensity. The proposed Age-Restricted Residential Community use is consistent with the objectives of the **Urban Center Landscape**.
- 3. Oxford Region The proposed zoning ordinance amendment was submitted to the Oxford Region Planning Committee ORPC) for review regarding land use and density as specified in the 2012 Oxford Region Multimunicipal Comprehensive Plan. The Borough's PD-1 District lies within two land use categories as identified in the Plan, Town Residential and Commerce, that are both considered growth areas. The ORPC membership discussed the proposed ordinance amendments at their August 2022 meeting, considered the recommended strategies of the Town Residential and Commerce land use areas, and deemed the proposed amendments generally consistent with the land use strategies of the 2012 Multimunicipal Comprehensive Plan.

## **WATERSHEDS:**

4. *Watersheds*, the water resources component of *Landscapes3*, indicates the proposed development is located within the Tweed Creek subbasin of the Octoraro Creek watershed. *Watersheds'* highest priority land use objectives within this watershed are: restoration of water quality of "impaired" streams and ground water, reduction of agricultural nonpoint source pollutants, and implementation of comprehensive stormwater management. *Watersheds* can be accessed at www.chesco.org/water.

## **PRIMARY ISSUES:**

5. The lot configuration on the conditional use plan (following page) presents a very conventional development pattern. The layout has two access points from Locust Street which serves two pods of residences east and west of center of the site, with dead end cul-de-sacs extending to the north. These two pods are connected by a long straight road, which could present a monotonous streetscape and potentially lead to higher vehicle speeds. This street layout also limits many of the homes having a visual relationship with open space, orients the rear elevations (the more private side) of some of the homes to Locust Street, and minimizes the buffer between the proposed development and the existing homes fronting Locust Street. This layout also lacks a central green space for community recreation. The proposed open space shown between the cul-de-sacs is primarily for stormwater management and there is no direct public access to this area. An alternate approach to development of this site is shown on page 4 to illustrate how our concerns could be addressed.

Re: Conditional Use - Age-Restricted Residential Community - Moran Tract

# Oxford Borough - CU-09-22-17386



Submitted Conditional Use Lot Layout

- 6. We encourage the use of smaller lots and opportunities for mixing up single-family detached and attached units, which may provide the opportunity for more affordable units.
- 7. In our review of the proposed ordinance language that would permit the Age-Restricted Residential Community use in the PD-1 District, we recommended that the Borough discuss the exterior appearance of the units with the applicant during the Conditional Use process. We encourage the Borough to pursue a more diverse streetscape than is suggested by the submitted plan.
- 8. The remaining farm parcel should be deed restricted from further subdivision.
- 9. We note that the plan interprets the one-side parking configuration as permitted to be placed on either side of the road. We suggest that all on-street parking be located on one side of the road to avoid drivers weaving from side to side around parked vehicles, this would also be an issue for large emergency service vehicles. Signage and pavement markings should be included so that it is obvious which side of the road on-street parking is permitted.
- 10. Sheet 1 of the plan indicates that the final unit count calculation for the site included a bonus density option yielding 1.6 dwelling units/acre for stream restoration of 100% of TDML of the Tweed Creek watershed. The Borough should verify that the plan includes necessary components to achieve that goal.

Re: Conditional Use - Age-Restricted Residential Community - Moran Tract

# Oxford Borough - CU-09-22-17386



## FOR ILLUSTRATIVE PURPOSES ONLY

Base drawing from "Existing Conditions Plan", Sheet CU01.2, DL Howell, 08/05/2022

The intent of the above illustration is to express opportunities to:

- A. **Deemphasize garage doors.** Ideally, garage doors should not directly face onto streets, so the public streetscape emphasizes pedestrian scaled elements like porches, front doors, and landscaping.
- B. Create a grid street pattern. A rectilinear pattern of blocks and streets maximizes street connections and enhances the flow and accessibility of pedestrian, bicycle, and motor vehicle circulation (including delivery and trash service vehicles).
- C. Use alleys. Rear alley access eliminates the need for a driveway entrance from the street, which allows for less disjointed frontages and greater walkability.
- D. **Include sidewalks and trails.** Sidewalks and trails provide recreational opportunities that encourage healthy lifestyles and enhance the quality of life within a community.
- E. **Maintain open space buffers.** Maximize buffer areas to protect existing open space character along roadways and minimize visual impacts of new development. A greater

Re: Conditional Use - Age-Restricted Residential Community - Moran Tract

# Oxford Borough - CU-09-22-17386

buffer area along US Route 1 would help minimize the impacts of roadway noise and increase privacy.

- F. Centralize the common green space. A more central location of the community center space improves access to all residents of the development. A larger space for this use would allow for amenities such as a pool and/or small playground.
- 11. To aid discussion of the submitted plan, we recommend that some designation be added to the plan to identify each proposed street. A PennDOT Highway Occupancy Permit will be required for both accesses to Locust Street.

We appreciate the opportunity to comment on this proposal. Approval of this conditional use does not imply approval of the proposed subdivision/land development plan, nor release the requirement of the applicant to submit a subdivision/land development plan under other Borough ordinances and the Pennsylvania Municipalities Planning Code.

Sincerely,

Glenn Bentley Senior Review Planner

cc: Stacey Fuller, Borough Solicitor



COMMISSIONERS Marian D. Moskowitz Josh Maxwell Michelle Kichline

Brian N. O'Leary, AICP Executive Director

PLANNING COMMISSION Government Services Center, Suite 270 601 Westtown Road P. O. Box 2747 West Chester, PA 19380-0990

(610) 344-6285

Fax (610) 344-6515

November 14, 2022

Kathleen Howley, Manager Pennsbury Township 702 Baltimore Pike Chadds Ford, PA 19317

Re: Preliminary/Final Subdivision - Gregory P. Williams

# Pennsbury Township - SD-10-22-17426

Dear Ms. Howley:

A Preliminary/Final Subdivision Plan entitled "Gregory P. Williams", prepared by Regester Associates, Inc., and dated October 11, 2022, was received by this office on October 25, 2022. This plan is reviewed by the Chester County Planning Commission in accord with the provisions of Section 502 of the Pennsylvania Municipalities Planning Code. We offer the following comments on the proposed Subdivision for your consideration.

## **PROJECT SUMMARY:**

Location: on the west side of Fairville Road, north of Cossart Road

63.39 Site Acreage: Lots/Units: 2 lots

Proposed Land Use: Single Family Residential Municipal Land Use Plan Designation: RC-Resource Conservation

64-5-29, 64-5-30 UPI#:

## **PROPOSAL:**

The applicant proposes the transfer of 15.22 acres between two adjoining lots. The project site is located in the R-1 & R-2 Residential zoning district. No new sewage disposal or water supply is proposed.

**RECOMMENDATION:** The County Planning Commission recommends that the issues raised in this letter should be addressed, and all Township issues should be resolved before action is taken on this subdivision plan.

> email: ccplanning@chesco.org website: www.chescoplanning.org

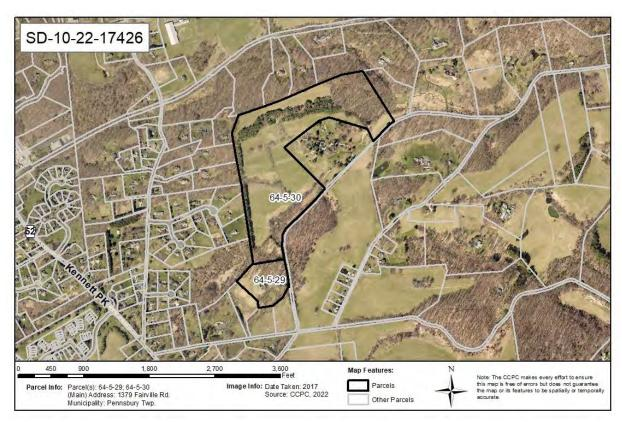
Re: Preliminary/Final Subdivision - Gregory P. Williams

# Pennsbury Township - SD-10-22-17426

## **COUNTY POLICY:**

## **LANDSCAPES:**

1. The project site is located within the **Rural Landscape** designation of **Landscapes3**, the 2018 County Comprehensive Plan. The vision for the **Rural Landscape** is the preservation of significant areas of open space, critical natural areas, and cultural resources with a limited amount of context sensitive development permitted to accommodate residential and farm needs. The proposed subdivision is consistent with the objectives of the **Rural Landscape**.



#### PRIMARY ISSUES:

2. It does not appear that either parcel of the proposed subdivision is part of the County Agricultural Land Preservation Program. We recommend that the applicant contact Chester County Parks & Preservation (telephone #610-344-5656) for information on the advantages of being in the program and how lands under the agricultural conservation easement are protected. If the applicant is interested in participating in the County Land Preservation Program, they should initially contact the Township to add the parcel to the Township's Agricultural Security Area Program; this is a prerequisite to participation in the County Program.

#### ADMINISTRATIVE ISSUES:

3. The applicant is requesting two waivers from the provisions of the Township Subdivision and Land Development Ordinance. Waiver requests should only be granted following the determination that the proposed project either meets the purpose of these requirements or does not create the impacts that these provisions are intended to manage.

Re: Preliminary/Final Subdivision - Gregory P. Williams

# Pennsbury Township - SD-10-22-17426

- 4. According to County Tax Assessment records, the land of the proposed subdivision appears to be subject to an Act 319 (Clean and Green) covenant. We advise the applicant to contact the Chester County Assessment Office (telephone #610-344-6105) regarding this subdivision. Additional information on this topic is provided online at: <a href="https://www.chesco.org/256/Act-319---Clean-Green">www.chesco.org/256/Act-319---Clean-Green</a>.
- 5. A minimum of four (4) copies of the plan should be presented at the Chester County Planning Commission for endorsement to permit recording of the final plan in accord with the procedures of Act 247, the Pennsylvania Municipalities Planning Code, and to meet the requirements of the Recorder of Deeds and the Assessment Office.

This report does not review the plan for compliance to all aspects of your ordinance, as this is more appropriately done by agents of Pennsbury Township. However, we appreciate the opportunity to review and comment on this plan. The staff of the Chester County Planning Commission is available to you to discuss this and other matters in more detail.

Sincerely,

Glenn Bentley Senior Review Planner

cc: Gregory P. & Susanne M. Williams Regester Associates, Inc.

Chester County Assessment Office



COMMISSIONERS Marian D. Moskowitz Josh Maxwell Michelle Kichline

Brian N. O'Leary, AICP Executive Director

PLANNING COMMISSION Government Services Center, Suite 270 601 Westtown Road P. O. Box 2747 West Chester, PA 19380-0990

(610) 344-6285 Fax (610) 344-6515



November 3, 2022

Rocco Ianetta, Planning and Codes Assistant Phoenixville Borough 351 Bridge Street, 2nd Floor Phoenixville, PA 19460

Re: Preliminary/Final Land Development - Bluebird Distilling

# Phoenixville Borough - LD-10-22-17391

Dear Mr. Ianetta:

A preliminary/final land development plan entitled "Bluebird Distilling", prepared by Hopkins and Scott Inc. and dated October 1, 2022, was received by this office on October 6, 2022. This plan is reviewed by the Chester County Planning Commission in accord with the provisions of Section 502 of the Pennsylvania Municipalities Planning Code. We offer the following comments on the proposed land development for your consideration.

## **PROJECT SUMMARY:**

Location: West side of Starr Street, between Bridge Street and Prospect

Street

Site Acreage: 0.26 acre Lots: 1 lot

Non-Res. Square Footage: 4,071 square feet

Proposed Land Use: Addition

New Parking Spaces: No new spaces

Municipal Land Use Plan Designation: Mixed Use - PRCP

UPI#: 15-10-18

## **PROPOSAL:**

The applicant proposes the construction of a 4,071 square foot building addition, including a second-floor addition. The site, which is served by public water and sewer facilities, is located in the Phoenixville Borough TC-Town Center zoning district

<u>RECOMMENDATION:</u> The County Planning Commission recommends that the issues raised in this letter should be addressed and all Phoenixville Borough issues should be resolved before action is taken on this land development plan.

email: ccplanning@chesco.org • website: www.chescoplanning.org

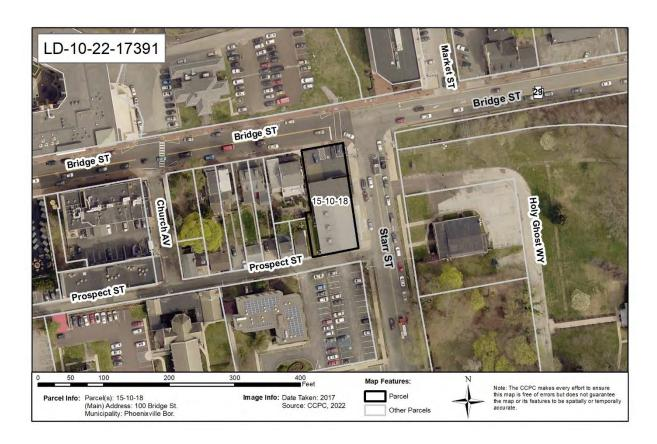
Re: Preliminary/Final Land Development - Bluebird Distilling

# Phoenixville Borough - LD-10-22-17391

## **COUNTY POLICY:**

## **LANDSCAPES:**

1. The site is located within the **Urban Center Landscape** designation of *Landscapes3*, the 2018 County Comprehensive Plan. The vision for the **Urban Center Landscape** is historic downtown and established neighborhoods serving as civic, economic, and population centers with a traditional town character, accommodating substantial future growth at a medium to high intensity. Transportation infrastructure improvements and amenities supporting a walkable community should be provided and integrated into the public transportation and roadway systems. The proposed land development is consistent with the objectives of the **Urban Center Landscape**.



## **WATERSHEDS:**

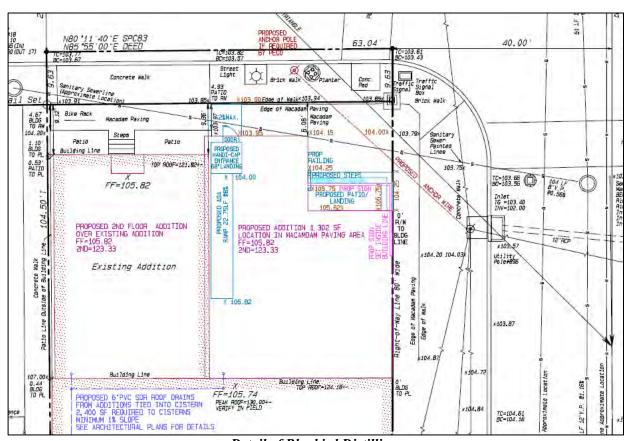
- 2. *Watersheds*, the water resources component of *Landscapes3*, indicates the proposed development is located within the Schuylkill River watershed. *Watersheds*' highest priority land use objectives within this watershed are:
  - implement comprehensive stormwater management,
  - restore water quality of "impaired" streams, and
  - protect vegetated riparian corridors.

Watersheds can be accessed at www.chesco.org/water.

Re: Preliminary/Final Land Development - Bluebird Distilling

# Phoenixville Borough - LD-10-22-17391

Land disturbance and land development activities that occur within Chester County must comply with the *County-wide Act 167 Stormwater Management Plan for Chester County, PA* (July 2013) and the associated Act 167 stormwater management ordinance standards adopted by each municipality.



Detail of Bluebird Distilling
Preliminary/Final Land Development Plan

## PRIMARY ISSUES:

- 3. The proposed second floor addition would potentially obscure views from the public right-of-way of the wall mural on the building immediately to the west. Since the mural is located near a Borough gateway area, a mural replacement or other type of artwork may be warranted in the area. If the wall mural is obscured by the building addition, we recommend the image be recorded in an appropriate documentation form prior to construction.
- 4. We recommend the Borough and applicant strive to incorporate architectural elements and building detailing (such as coloring, textures, street furniture, and windows) that will be compatible with the surrounding area. We recommend that the Borough and the applicant consider the recommendations set forth in the County Planning Commission's <u>Adaptive Reuse</u> planning eTool, which is available online at:

https://www.chescoplanning.org/MuniCorner/eTools/02-AdaptiveReuse.cfm

Re: Preliminary/Final Land Development - Bluebird Distilling

# Phoenixville Borough - LD-10-22-17391

And because this building is on a corner site, we recommend the use of special paving materials and/or street furnishings to articulate the building's entrance.

5. We recommend the applicant incorporate street trees and/or additional landscaping near the sidewalk to help manage stormwater and improve the walkability around this site.

## **ADMINISTRATIVE ISSUES:**

6. A minimum of four copies of the plan should be presented at the Chester County Planning Commission for endorsement to permit recording of the final plan in accord with the procedures of Act 247, the Pennsylvania Municipalities Planning Code, and to meet the requirements of the Recorder of Deeds, and the Assessment Office.

This report does not review the plan for compliance to all aspects of your ordinance, as this is more appropriately done by agents of Phoenixville Borough. However, we appreciate the opportunity to review and comment on this plan. The staff of the Chester County Planning Commission is available to you to discuss this and other matters in more detail.

Sincerely,

Wes Bruckno, AICP Senior Review Planner

Wes Bruckno

cc: Brick and Copper Holdings, LLC

Hopkins and Scott Inc.

Chester County Conservation District



COMMISSIONERS Marian D. Moskowitz Josh Maxwell Michelle Kichline

Brian N. O'Leary, AICP Executive Director PLANNING COMMISSION Government Services Center, Suite 270 601 Westtown Road P. O. Box 2747

West Chester, PA 19380-0990 (610) 344-6285 Fax (610) 344-6515

November 18, 2022

Erin McPherson, Director of Planning and Zoning Tredyffrin Township 1100 Duportail Road Berywn, PA 19312

Re: Final Subdivision - Hardware Center Inc. # Tredyffrin Township - SD-10-22-17427

Dear Ms. McPherson:

A Final Subdivision Plan entitled "Hardware Center Inc.", prepared by Site Engineering Concepts, LLC, and dated September 9, 2021, was received by this office on October 25, 2022. This plan is reviewed by the Chester County Planning Commission in accord with the provisions of Section 502 of the Pennsylvania Municipalities Planning Code. We offer the following comments on the proposed subdivision for your consideration.

## **PROJECT SUMMARY:**

Location: the east side of Leopard Road, south of Lancaster Avenue

Site Acreage: 2.09

Lots/Units: 5 existing parcels; 2 proposed parcels

Non-Res. Square Footage: 0

Proposed Land Use: Commercial; and Single Family Residential

New Parking Spaces: 0

Municipal Land Use Plan Designation: General Commercial; and Residential - Medium Density

UPI#: 43-9M-193, 43-9M-194, 43-9M-195, 43-9M-204, 43-9M-204.1

## **PROPOSAL:**

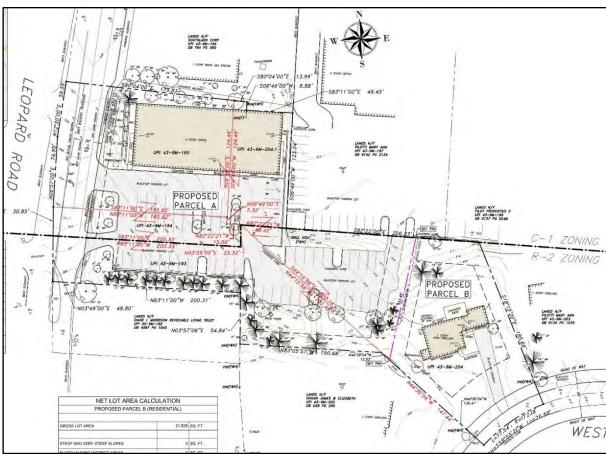
The applicant proposes the consolidation of five parcels into two parcels. The existing commercial building will be located on Parcel A, and the existing single family residence will be located on Parcel B. No development activity is proposed as part of the current plan submission. The project site is located in the C1 Commercial and R2 Residence zoning districts.

<u>RECOMMENDATION:</u> The County Planning Commission recommends that the administrative issues raised in this letter should be addressed, and all Township issues should be resolved before action is taken on this subdivision plan.

email: ccplanning@chesco.org • website: www.chescoplanning.org

Re: Final Subdivision - Hardware Center Inc. # Tredyffrin Township - SD-10-22-17427





Site Plan Detail, Consolidation and Subdivision Plan - Hardware Center Inc.

Re: Final Subdivision - Hardware Center Inc. # Tredyffrin Township - SD-10-22-17427

#### **COUNTY POLICY:**

## **LANDSCAPES:**

1. The project site is located within the **Suburban Landscape** designation of **Landscapes3**, the 2018 County Comprehensive Plan. The vision for the **Suburban Landscape** is predominantly residential communities with locally-oriented commercial uses and facilities, accommodating growth at a medium density that retains a focus on residential neighborhoods, with enhancements in housing diversity and affordability. The proposed subdivision is consistent with the objectives of the **Suburban Landscape**.

## ADMINISTRATIVE ISSUES:

- 2. The site plan appears to depict an existing vehicular access connection between the proposed commercial parcel and an adjoining parcel (UPI# 43-9M-197). If this is correct, then the details of this access arrangement should be incorporated into the deeds of these parcels.
- 3. A minimum of four (4) copies of the plan should be presented at the Chester County Planning Commission for endorsement to permit recording of the final plan in accord with the procedures of Act 247, the Pennsylvania Municipalities Planning Code, and to meet the requirements of the Recorder of Deeds and the Assessment Office.

This report does not review the plan for compliance to all aspects of your ordinance, as this is more appropriately done by agents of Tredyffrin Township. However, we appreciate the opportunity to review and comment on this plan. The staff of the Chester County Planning Commission is available to you to discuss this and other matters in more detail.

Sincerely,

Paul Farkas Senior Review Planner

cc: The Hardware Center, Inc.
Site Engineering Concepts, LLC



COMMISSIONERS Marian D. Moskowitz Josh Maxwell Michelle Kichline

Brian N. O'Leary, AICP Executive Director

PLANNING COMMISSION Government Services Center, Suite 270 601 Westtown Road P. O. Box 2747

(610) 344-6285

West Chester, PA 19380-0990 Fax (610) 344-6515



November 4, 2022

Dale Barnett, Manager West Brandywine Township 198 Lafayette Road Coatesville, PA 19320

Re: Preliminary Subdivision and Land Development Plan - Traditions of America at Harvest Run

# West Brandywine Township - LD-09-22-17372, SD-09-22-17373

Dear Mr. Barnett:

A preliminary subdivision and land development plan entitled "Traditions of America at Harvest Run", prepared by RETTEW Associates, Inc., and dated September 16, 2022, was received by this office on September 16, 2022. This plan is reviewed by the Chester County Planning Commission in accord with the provisions of Section 502 of the Pennsylvania Municipalities Planning Code. We offer the following comments on the proposed subdivision and land development for your consideration.

## **PROJECT SUMMARY:**

Location: East side of Manor Road (State Route 82), north and south

sides of East Reeceville Road (State Route 4005) and west of

Swinehart Road (State Route 4011)

Site Acreage: 189.77 acres

Lots/Units: 38 lots; 180 dwellings

Proposed Land Use: Single Family Residential, Single Family Residential,

Farm/Pasture Land

Municipal Land Use Plan Designation: Agricultural Preservation, Open space/resource protection

UPI#: 29-7-16, 29-7-27, 29-7-77

#### **PROPOSAL:**

The applicant proposes the construction of 218 residential units and 20.32 open space acres. The site, which will be served by public water and public sewer facilities, is located in the West Brandywine Township R-1 Agricultural/Residential, R-2 Rural Residential zoning district.

RECOMMENDATION: The County Planning Commission recommends that the issues raised in our review letter of August 12, 2021 (refer to LD-07-21-16824, SD-07-21-16825) should be addressed before action is taken on this subdivision and land development plan.

> email: ccplanning@chesco.org website: www.chescoplanning.org

Re: Preliminary Land Development - Traditions of America at Harvest Run

# West Brandywine Township - LD-09-22-17372

## **BACKGROUND:**

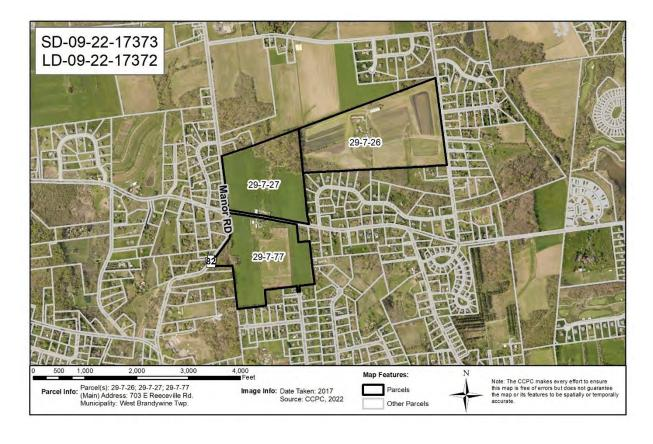
1. The Chester County Planning Commission has previously reviewed a preliminary subdivision and land development use proposal for this site. That review, CCPC# LD-07-21-16824, SD-07-21-16825, was submitted to the Township in a letter dated August 12, 2021. We have no further comments on the design of the subdivision and land development plan.

We have enclosed a copy of our previous review with this letter, because we wish to reiterate our comments specifically regarding stormwater management, protection of sensitive environmental features, preservation of the site's historic resources, and trail construction and interconnections.

## **COUNTY POLICY:**

## **LANDSCAPES:**

2. The site is located within the **Suburban Landscape** designation of <u>Landscapes3</u>, the 2018 County Comprehensive Plan. The vision for the **Suburban Landscape** is predominantly residential communities with locally-oriented commercial uses and facilities, accommodating growth at a medium density that retains a focus on residential neighborhoods, with enhancements in housing diversity and affordability. Additionally, roads, sidewalks and paths with convenient access to parks and community facilities should be provided. The proposed land development and subdivision are consistent with the objectives of the **Suburban Landscape**.



Re: Preliminary Land Development - Traditions of America at Harvest Run

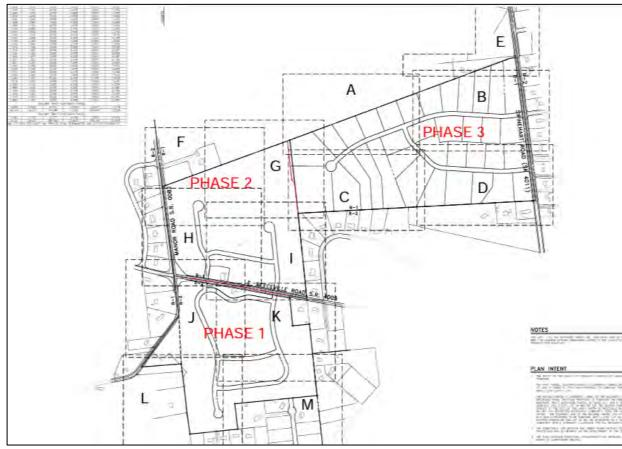
# West Brandywine Township - LD-09-22-17372

## **WATERSHEDS:**

3. *Watersheds*, the water resources component of *Landscapes3*, indicates the proposed development is located within the Beaver Creek subbasin of the Brandywine Creek watershed. *Watersheds*' highest priority land use objectives within this watershed are:

- reduce stormwater runoff,
- · restore water quality of "impaired" streams, and
- protect vegetated riparian corridors.

Watersheds can be accessed at www.chesco.org/water.



Detail of Traditions of America Preliminary Land Development and Subdivision Plan

## **ADMINISTRATIVE ISSUES:**

4. The applicant should contact the office of the Chester County Conservation District (telephone #610-455-1360) for information and clarification on erosion control measures. The provisions of the Commonwealth Erosion Control Regulations may apply to the project and may require an Earth Disturbance Permit or a National Pollutant Discharge Elimination System permit for discharge of stormwater from construction activities. Additional information on this topic is provided online at: <a href="https://www.chesco.org/284/ErosionStormwater">https://www.chesco.org/284/ErosionStormwater</a>.

Re: Preliminary Land Development - Traditions of America at Harvest Run

# West Brandywine Township - LD-09-22-17372

5. A Pennsylvania Department of Transportation permit is required for new or revised access and should be identified on the final plan as required by Section 508(6) of the Municipalities Planning Code (as reflected in Note 44 and 45 on the plan).

6. A minimum of four copies of the plan should be presented at the Chester County Planning Commission for endorsement to permit recording of the final plan in accord with the procedures of Act 247, the Pennsylvania Municipalities Planning Code, and to meet the requirements of the Recorder of Deeds, and the Assessment Office.

This report does not review the plan for compliance to all aspects of your ordinance, as this is more appropriately done by agents of West Brandywine Township. However, we appreciate the opportunity to review and comment on this plan. The staff of the Chester County Planning Commission is available to you to discuss this and other matters in more detail.

Sincerely,

Wes Bruckno, AICP Senior Review Planner

Wes Bruckno

cc: RETTEW Associates, Inc.

Traditions of America, LP

Edwin C. and Mary P. Baldwin Trust, Et. Al.

Anthony Antonelli, District Permits Manager, PennDOT

Francis J. Hanney, PennDOT

Chester County Conservation District

Enc: CCPC review letter of August 12, 2021



COMMISSIONERS Marian D. Moskowitz Josh Maxwell Michelle Kichline

Brian N. O'Leary, AICP **Executive Director** 

PLANNING COMMISSION Government Services Center, Suite 270 601 Westtown Road P. O. Box 2747 West Chester, PA 19380-0990

(610) 344-6285

Fax (610) 344-6515



November 15, 2022

Christopher Bashore, Manager West Goshen Township 1025 Paoli Pike West Chester, PA 19380

Re: Preliminary/Final Subdivision - Taylor Run Pump Station No.11

# West Goshen Township - SD-09-22-17387

Dear Mr. Bashore:

A Preliminary/Final Subdivision Plan entitled "Taylor Run Pump Station No.11", prepared by HRG, and dated September 23, 2022, was received by this office on October 21, 2022. This plan is reviewed by the Chester County Planning Commission in accord with the provisions of Section 502 of the Pennsylvania Municipalities Planning Code. We offer the following comments on the proposed subdivision for your consideration.

## **PROJECT SUMMARY:**

Location: the south side of Taylors Mill Road, along the West

Goshen/East Bradford Township municipal border

Site Acreage: 1.29 Lots/Units: 2 Lots Non-Res. Square Footage:

Proposed Land Use: Institutional (Utility), and Single Family Residential

New Parking Spaces:

Municipal Land Use Plan Designation: Residential Infill Development

UPI#: 52-4-4.1A, 52-4-4.1-E

#### **PROPOSAL:**

The applicant proposes the conveyance of an approximately 0.07 acre portion of UPI# 52-4-4.1A to UPI# 52-4-4.1-E. No development activity is proposed as part of the current plan submission. The project site, which is located in the R-3 Residential zoning district, adjoins East Bradford Township to the west.

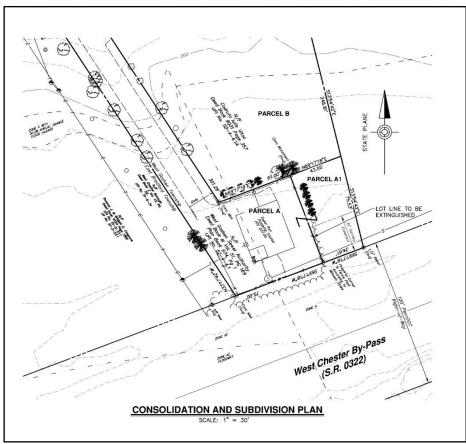
RECOMMENDATION: The County Planning Commission recommends that the administrative issues raised in this letter should be addressed, and all Township issues should be resolved before action is taken on this subdivision plan.

> email: ccplanning@chesco.org website: www.chescoplanning.org

Re: Preliminary/Final Subdivision - Taylor Run Pump Station No.11

# West Goshen Township – SD-09-22-17387





Site Plan Detail, Sheet 2: Preliminary/Final Subdivision - Taylor Run Pump Station No.11

Re: Preliminary/Final Subdivision - Taylor Run Pump Station No.11

# West Goshen Township – SD-09-22-17387

## **COUNTY POLICY:**

## **LANDSCAPES:**

1. The project site is located within the **Suburban Landscape** and **Natural Landscape** designations of *Landscapes3*, the 2018 County Comprehensive Plan. The vision for the **Suburban Landscape** is predominantly residential communities with locally-oriented commercial uses and facilities, accommodating growth at a medium density that retains a focus on residential neighborhoods, with enhancements in housing diversity and affordability. As an overlay of all other landscapes, the county's **Natural Landscapes** consist of a network of streams, wetlands, floodplains, and forests that are protected by regulations or should be subject to limited disturbance. Conservation practices should protect and restore these natural resources. The proposed subdivision development is consistent with the objectives of the **Suburban Landscape**.

## **ADMINISTRATIVE ISSUES:**

- 2. The Requested Waivers table on Sheet 1 indicates the applicant is requesting four waivers from the plan submission requirements in Article IV of the Township Subdivision and Land Development Ordinance. Waiver requests should only be granted following the determination that the proposed project either meets the purpose of these requirements or does not create the impacts that these provisions are intended to manage.
- 3. A minimum of four (4) copies of the plan should be presented at the Chester County Planning Commission for endorsement to permit recording of the final plan in accord with the procedures of Act 247, the Pennsylvania Municipalities Planning Code, and to meet the requirements of the Recorder of Deeds and the Assessment Office.

This report does not review the plan for compliance to all aspects of your ordinance, as this is more appropriately done by agents of West Goshen Township. However, we appreciate the opportunity to review and comment on this plan. The staff of the Chester County Planning Commission is available to you to discuss this and other matters in more detail.

Sincerely,

Paul Farkas

Senior Review Planner

cc: HRG

Amanda M. Cantlin, Manager, East Bradford Township



COMMISSIONERS Marian D. Moskowitz Josh Maxwell Michelle Kichline

Brian N. O'Leary, AICP Executive Director PLANNING COMMISSION Government Services Center, Suite 270 601 Westtown Road P. O. Box 2747 West Chester, PA 19380-0990

(610) 344-6285 Fax (610) 344-6515

AN HOLLING OF THE STATE OF THE

November 9, 2022

Christopher Bashore, Manager West Goshen Township 1025 Paoli Pike West Chester, PA 19380

Re: Preliminary/Final Subdivision and Land Development - 901 South Bolmar Street

# West Goshen Township – SD-10-22-17406 and LD-10-22-17407

Dear Mr. Bashore:

A Preliminary/Final Subdivision and Land Development Plan entitled "901 South Bolmar Street", prepared by Edward B. Walsh & Associates, Inc., and dated August 8, 2022, was received by this office on October 11, 2022. This plan is reviewed by the Chester County Planning Commission in accord with the provisions of Section 502 of the Pennsylvania Municipalities Planning Code. We offer the following comments on the proposed subdivision and land development for your consideration.

## **PROJECT SUMMARY:**

Location: northeast corner of South Bolmar Street and Route 202

Site Acreage: 11.41

Lots/Units: 3 existing lots, 1 proposed lot

Non-Res. Square Footage: 58,400

Proposed Land Use: Industrial (Office/Warehouse)

New Parking Spaces: 4

Municipal Land Use Plan Designation: Commercial, Office, Industrial Infill UPI#: 52-5-167.8, 52-5-167.7, 52-5-167

## **PROPOSAL:**

The applicant proposes the consolidation of three parcels into one 11.41 acre parcel, along with the construction of two office/warehouse buildings and a building addition totaling 58,400 square feet, and 4 additional parking spaces. Additionally, a 10 foot wide grass area emergency fire lane will be provided, which connects to Montbard Drive to the east. Three existing dwellings and several accessory buildings will be removed. The project site, which will be served by public water and public sewer, is located in the I-2 Light Industrial zoning district.

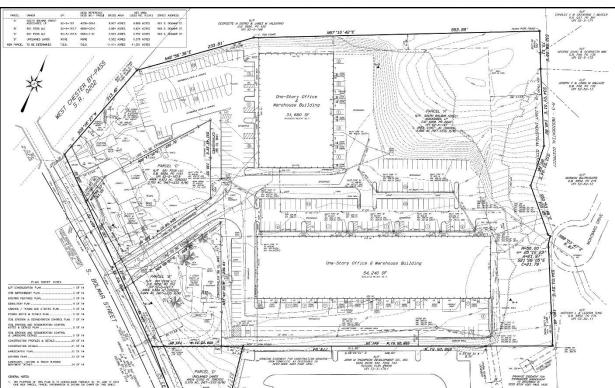
<u>RECOMMENDATION:</u> The County Planning Commission recommends that the issues raised in this letter should be addressed, and all Township issues should be resolved before action is taken on this subdivision and land development plan.

email: ccplanning@chesco.org • website: www.chescoplanning.org

Re: Preliminary/Final Subdivision and Land Development - 901 South Bolmar Street

# West Goshen Township – SD-10-22-17406 and LD-10-22-17407

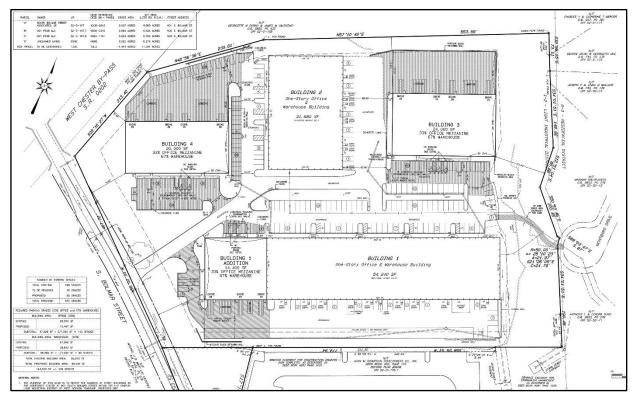




Site Plan Details, Sheet 1 – Lot Consolidation Plan: 901 South Bolmar Street

Re: Preliminary/Final Subdivision and Land Development - 901 South Bolmar Street

# West Goshen Township – SD-10-22-17406 and LD-10-22-17407



Site Plan Detail, Sheet 2 – Site Improvement Plan: 901 South Bolmar Street

## **COUNTY POLICY:**

## **LANDSCAPES:**

1. The project site is located within the **Suburban Landscape** designation of **Landscapes3**, the 2018 County Comprehensive Plan. The vision for the **Suburban Landscape** is predominantly residential communities with locally-oriented commercial uses and facilities, accommodating growth at a medium density that retains a focus on residential neighborhoods, with enhancements in housing diversity and affordability. Additionally, roads, sidewalks and paths with convenient access to parks and community facilities should be provided. The proposed plan submission is consistent with the objectives of the **Suburban Landscape**.

## **WATERSHEDS:**

2. **Watersheds**, the water resources component of **Landscapes3**, indicates the proposed development is located within the Goose Creek subbasin of the Chester Creek watershed. **Watersheds'** highest priority land use objectives within this watershed are: reduce stormwater runoff, restore water quality of "impaired" streams, and protect vegetated riparian corridors. **Watersheds** can be accessed at www.chesco.org/water.

Re: Preliminary/Final Subdivision and Land Development - 901 South Bolmar Street

# West Goshen Township – SD-10-22-17406 and LD-10-22-17407

## **PRIMARY ISSUES:**

3. The Township should verify that the design of the proposed outdoor lighting plan (Sheet 13) conforms to Township ordinance requirements. The illumination should be directed inward from the periphery of the site and be oriented to reduce glare and visual impact on the adjoining roadways and land uses.

## ADMINISTRATIVE ISSUES:

- 4. Land disturbance and land development activities that occur within Chester County must comply with the *County-wide Act 167 Stormwater Management Plan for Chester County, PA* (July 2013) and the associated Act 167 stormwater management ordinance standards adopted by each municipality.
- 5. The site plan depicts the location of several retaining walls. The Township should verify that the design of the slopes is consistent with all ordinance requirements related to permitted grades, the design and specifications of retaining walls and slope stabilization. Additional information on this topic is provided in the County Planning Commission's <u>Retaining Wall Design Standards</u> planning eTool, which is available online at: <a href="https://www.chescoplanning.org/MuniCorner/eTools/74-RetainingWalls.cfm">https://www.chescoplanning.org/MuniCorner/eTools/74-RetainingWalls.cfm</a>.
- 6. The proposed buildings include large roof areas that may offer opportunities to improve the facility's long-term sustainability and reduce its reliance on energy from the grid, such as designs that incorporate "green roofs," "white roofs" and solar photovoltaic energy systems. Green roofs can reduce a building's stormwater runoff, improve insulation, increase the longevity of the roof system, and reduce heating and cooling costs. White roofs can help reflect solar radiation and also reduce cooling costs. Photovoltaic energy systems can improve the facility's long-term sustainability and reduce its reliance on energy from the grid. Additional information on green roofs is available at:

https://www.chescoplanning.org/MuniCorner/eTools/05-GreenRoofs.cfm.

Additional information on alternative energy systems such as photovoltaic systems is available at:

https://www.dvrpc.org/EnergyClimate/AEOWG/.

- 7. The applicant should contact the office of the Chester County Conservation District (telephone #610-455-1360) for information and clarification on erosion control measures. The provisions of the Commonwealth Erosion Control Regulations may apply to the project and may require an Earth Disturbance Permit or a National Pollutant Discharge Elimination System permit for discharge of stormwater from construction activities. Additional information on this topic is provided online at: <a href="https://www.chesco.org/284/ErosionStormwater">https://www.chesco.org/284/ErosionStormwater</a>.
- 8. A minimum of four (4) copies of the plan should be presented at the Chester County Planning Commission for endorsement to permit recording of the final plan in accord with the procedures of Act 247, the Pennsylvania Municipalities Planning Code, and to meet the requirements of the Recorder of Deeds and the Assessment Office.

Re: Preliminary/Final Subdivision and Land Development - 901 South Bolmar Street

# West Goshen Township – SD-10-22-17406 and LD-10-22-17407

This report does not review the plan for compliance to all aspects of your ordinance, as this is more appropriately done by agents of West Goshen Township. However, we appreciate the opportunity to review and comment on this plan. The staff of the Chester County Planning Commission is available to you to discuss this and other matters in more detail.

Sincerely,

Paul Farkas

Senior Review Planner

cc: Wiggins Property Management Group

Edward B. Walsh & Associates, Inc.

901 FSSB LLC

Chester County Conservation District



COMMISSIONERS Marian D. Moskowitz Josh Maxwell Michelle Kichline

Brian N. O'Leary, AICP **Executive Director** 

PLANNING COMMISSION Government Services Center, Suite 270 601 Westtown Road P. O. Box 2747

Fax (610) 344-6515

West Chester, PA 19380-0990 (610) 344-6285



November 10, 2022

John R. Weller, AICP, Director of Planning & Zoning West Whiteland Township 101 Commerce Drive Exton, PA 19341

Final Subdivision - 430 Valley Hill Rd Re:

# West Whiteland Township – SD-10-22-17399

Dear Mr. Weller:

A Final Subdivision Plan entitled "430 Valley Hill Rd", prepared by JMR Engineering, LLC, and dated September 19, 2022, was received by this office on October 14, 2022. This plan is reviewed by the Chester County Planning Commission in accord with the provisions of Section 502 of the Pennsylvania Municipalities Planning Code. We offer the following comments on the proposed subdivision for your consideration.

#### **PROJECT SUMMARY:**

Location: south side of Valley Hill Road, east of North Ship Road

Site Acreage: 3.73

Lots/Units: 3 Proposed Lots

Non-Res. Square Footage:

Proposed Land Use: Single Family Residential Municipal Land Use Plan Designation: LDR Low Density Residential

41-2-88, 33-5-67 UPI#:

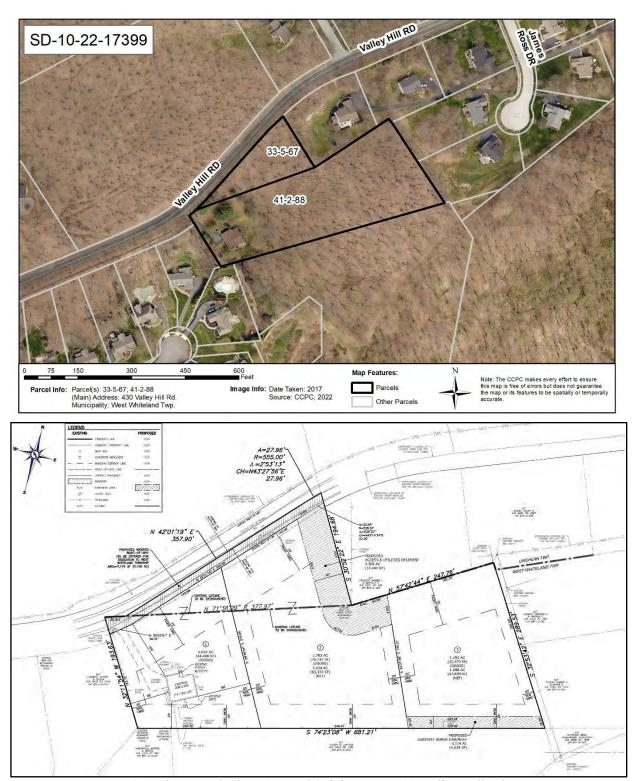
#### **PROPOSAL:**

The applicant proposes the creation of 3 single family residential lots. The existing dwelling will remain on Lot 1. The project site is located in the R-1 Residential zoning district. While no proposed construction is shown on the current plan submission for Lots 2 and 3, County mapping records indicate that the project site is located within public water and public sewer service areas. Additionally, County mapping records indicate the project site adjoins land owned by the County of Chester to the south. A portion of this site is located in Uwchlan Township; this area of Uwchlan Township is zoned R-1 Low Density Residential.

RECOMMENDATION: The County Planning Commission recommends that the issues raised in this letter should be addressed, and all Township issues should be resolved before action is taken on this subdivision plan.

Re: Final Subdivision - 430 Valley Hill Rd

# West Whiteland Township – SD-10-22-17399



Site Plan Detail, Sheet 1: Final Subdivision - 430 Valley Hill Rd

Re: Final Subdivision - 430 Valley Hill Rd

# West Whiteland Township – SD-10-22-17399

#### **COUNTY POLICY:**

#### **LANDSCAPES:**

1. The project site is located within the **Suburban Landscape** designation of **Landscapes3**, the 2018 County Comprehensive Plan. The vision for the **Suburban Landscape** is predominantly residential communities with locally-oriented commercial uses and facilities, accommodating growth at a medium density that retains a focus on residential neighborhoods, with enhancements in housing diversity and affordability. Additionally, roads, sidewalks and paths with convenient access to parks and community facilities should be provided. The proposed subdivision is consistent with the objectives of the **Suburban Landscape**.

#### WATERSHEDS:

2. **Watersheds**, the water resources component of **Landscapes3**, indicates the proposed development is located within the Brandywine Creek watershed. **Watersheds'** highest priority land use objectives within this watershed are: reduce stormwater runoff, restore water quality of "impaired" streams, and protect vegetated riparian corridors. **Watersheds** can be accessed at www.chesco.org/water.

#### **PRIMARY ISSUES:**

- 3. The plan and 2022 aerial photography indicate that a portion of the site is wooded. Mature trees and shrubs reduce the volume and impacts of stormwater runoff by intercepting precipitation, increasing evapotranspiration, and stabilizing soil through root growth. The removal of trees should be limited to the minimum area needed for the dwelling(s) and support facilities. The "limits of disturbance" should be delineated to protect all trees that are intended to remain, and orange construction fencing should be placed at the "limit of disturbance" to prevent unintended intrusion into these areas by construction equipment. Additional native trees and shrubs should be incorporated into the landscaping plans to replace and mitigate the loss of removed trees, along with providing vegetative screening between the residential units to be constructed on Lots 2 and 3 and the existing residential units to the north and to the east.
- 4. Vehicular access to Lot 3 will be provided from an access and utilities easement on Lot 2. The details of this easement should be incorporated into the deeds of both lots.

#### ADMINISTRATIVE ISSUES:

- 5. Land disturbance and land development activities that occur within Chester County must comply with the *County-wide Act 167 Stormwater Management Plan for Chester County, PA* (July 2013) and the associated Act 167 stormwater management ordinance standards adopted by each municipality.
- 6. The site plan depicts the location of a sanitary sewer easement along the southern boundary of Lot 3. The details of this easement should be incorporated into the deed of Lot 3.

Re: Final Subdivision - 430 Valley Hill Rd

# West Whiteland Township – SD-10-22-17399

7. A minimum of four (4) copies of the plan should be presented at the Chester County Planning Commission for endorsement to permit recording of the final plan in accord with the procedures of Act 247, the Pennsylvania Municipalities Planning Code, and to meet the requirements of the Recorder of Deeds and the Assessment Office.

This report does not review the plan for compliance to all aspects of your ordinance, as this is more appropriately done by agents of West Whiteland Township. However, we appreciate the opportunity to review and comment on this plan. The staff of the Chester County Planning Commission is available to you to discuss this and other matters in more detail.

Sincerely,

Paul Farkas

Senior Review Planner

cc: Andrew Roussey

JMR Engineering, LLC

Scott Greenly, Manager, Uwchlan Township

Robert J. Kagel, County Administrator, County of Chester Chester County Department of Parks and Preservation

# Proposed Plan and Ordinance Reviews



### **ORDINANCE PROPOSALS**

#### 11/1/2022 to 11/30/2022

The staff reviewed proposals for:	Total
Miscellaneous Ordinance (Misc.) Amendments	2
Subdivision and Land Development Ordinance (SLDO) Amendments	4
Zoning Ordinance Amendments	11
TOTAL REVIEWS	17

MUNICIPALITY	FILE NO.	REVIEW DATE	TOPIC	LANDSCAPES3 CONSISTENCY
Charlestown Township	MA-10-22-17397	11/3/2022	Proposed - Misc Amendment	Consistent
			The proposed Miscellaneous Amendment adds a new subsection to Section 23-301 the Performance Standards of the Stormwater Management Chapter of the Township Code. The proposed language of Section 23-301.1.B states "The Board of Supervisors may require an Applicant to mitigate vegetation removal that results in unacceptable measurements of offsite impacts from stormwater runoff or soil erosion. The extent of impacts, and the type, extent and quantified results of required mitigation shall be determined by the Township Engineer." The following subsections will be renumbered C through P.	
Charlestown Township	SA-10-22-17396	11/3/2022	Proposed - SLDO Amendment	Consistent
			The proposed SLDO amendment adds 11 Tree-related definitions to Section 22-202 Definitions of Terms, amends the provisions of Section 22-512 Trees and Landscaping and includes: support statements, Street Tree standards, Tree and Associated Native Vegetation Protection standards, Tree Replacement provisions and Vegetation Protection provisions.	
Charlestown Township	ZA-10-22-17394	11/2/2022	Proposed - Zoning Ordinance Amendment	Consistent
			The proposed zoning ordinance amendment adds two subsections to Section 27-1809 related to submission of an Environmental Impact Assessment and to the general procedures and standards for the submissions that are permitted by conditional use.	

December 01, 2022 Page 1 of 4

MUNICIPALITY	FILE NO.	REVIEW DATE	TOPIC	LANDSCAPES3 CONSISTENCY
Charlestown Township	ZA-10-22-17395	11/3/2022	Proposed - Zoning Ordinance Amendment	Consistent
			The proposed zoning ordinance amendment adds a definition for Riparian Buffer Area and expands the standards applicable to Wetlands and Riparian Forest Buffers of Section 27-1618. These standards include: prohibited uses or activities and riparian buffer restoration planting requirements, requirements for the buffer maintenance plan, an exemption for single family dwellings given certain condtions and Board approval of Landscape Plans.	
City of Coatesville	ZA-10-22-17435	11/23/2022	Proposed - Zoning Ordinance Amendment	Consistent
			Removing all references to residential conversion from residential, institutional and commercial districts; revising supplemental use regulations; off-street parking and loading; and mixed use development overlay district	
East Caln Township	ZA-10-22-17438	11/15/2022	Proposed - Zoning Ordinance Amendment	Consistent
			Keeping of chickens as an accessory use and related standards; and other miscellaneous provisions.	
Oxford Borough	SA-10-22-17425	11/14/2022	Proposed - SLDO Amendment	Consistent
			The proposed SLDO amendment includes: revision of the definitions for the terms Dwelling or Dwelling Unit and Mobile Home in Section 22-301 and the addition of definitions for the terms: Tract, Tract Area Recreation Land and Trail, Trail Cartpath and Trail Shoulder. The provisions of 22-702 for Minor Streets and Permanent Cul-de-Sacs are revised. The Block Standards are revised to require sidewalks on both sides of a street. A new subsection addressing Trails is added to Section 22-709. Section 22-710 regulating required Impact Studies is revised and the Lighting requirements of Section 22-711 are revised.	
Oxford Borough	ZA-10-22-17418	11/10/2022	Proposed - Zoning Ordinance Amendment	Consistent
			The proposed zoning ordinance amendment adds seven new definitions to Section 27-202, adds parking, landscaping and lighting regulations. Adds regulations in the Supplemental Land Use regulations related to Accessory Uses, buildings and structures and a new subsection addressing common open space at Age-Restricted Residential Communities	

December 01, 2022 Page 2 of 4

MUNICIPALITY	FILE NO.	REVIEW DATE	TOPIC	LANDSCAPES3 CONSISTENCY
Oxford Borough	ZA-10-22-17419	11/10/2022	Proposed - Zoning Ordinance Amendment  A new subsection is added to Part 13 the Supplemental Land Use Regulations, Section 27-1333 addressing Age-Restricted Residential Communities. The proposed language includes: a purpose statement, dwelling types permitted, accessory buildings and structures, tract area and frontage requirements, required impact studies, commonly owned facilities, sewer and water requirements, density and bonuses, area and bulk provisions for each dwelling type and the community center, common open space requirements, Architectural Standards, Utilities, Lighting, Signs, Parking and additional development regulations.	Consistent
Oxford Borough	ZA-10-22-17424	11/15/2022	Proposed - Zoning Ordinance Amendment  The proposed zoning ordinance amendment adds two new definitions to Section 27-202 and removes and replaces the provisions related to Certificates of Use and Occupancy of Section 27-2003 of the ordinance.	Consistent
Penn Township	SA-10-22-17439	11/21/2022	Proposed - SLDO Amendment  Removing the 2013 Stormwater Management Ordinance from the Township Subdivision and Land Development Ordinance. The replacement Stormwater Management Ordinance will be a freestanding ordinance.	Consistent
Tredyffrin Township	ZA-10-22-17423	11/16/2022	Proposed - Zoning Ordinance Amendment  The Township proposes to add short-term rentals located in a historic structure, subject to the provisions of Section 208-122.1a, to the list of uses permitted by special exception in the R-1/2 and R-1 Residence Districts.	Consistent
Tredyffrin Township	ZA-10-22-17436	11/21/2022	Proposed - Zoning Ordinance Amendment  The Township proposes to add "Compatible Multifamily Dwelling or Apartment House" to the list of uses permitted by-right in the O Office zoning district. The Commission reviewed an earlier version of this amendment on September 1, 2022 (CCPC# ZA08-22-17296).	Consistent
West Goshen Township	ZA-10-22-17390	11/4/2022	Proposed - Zoning Ordinance Amendment  The Township proposes to add "Historic Inn" to the list of uses permitted by conditional use in the R-3B Flexible Design Conservation District Zone C. A definition for the term "Historic Inn," and area and bulk requirements, are provided. It is our understanding that the purpose of this amendment is to allow for the adaptive reuse of the existing mansion and carriage house on the Greystone Hall site, situated on the south side of Aram Avenue west of Phoenixville Pike within the Woodlands at Greystone development, into an historic inn.	Consistent

December 01, 2022 Page 3 of 4

MUNICIPALITY	FILE NO.	REVIEW DATE	TOPIC	LANDSCAPES3 CONSISTENCY
Willistown Township	MA-10-22-17430	11/18/2022	Proposed - Misc Amendment	Not Relevant
			The Township proposes to amend the delineation and definition of prohibitive and precautionary slopes set forth in Section 73-31 of the Township Code.	
Willistown Township	SA-10-22-17429	11/18/2022	Proposed - SLDO Amendment	Not Relevant
			The Township proposes to amend the design standards for cul-de-sac turnarounds set forth in Section 123-24.	
Willistown Township	ZA-10-22-17428	11/18/2022	Proposed - Zoning Ordinance Amendment	Not Relevant
			The proposed amendments to the Township Zoning Ordinance include revisions to the wall sign standards in Sections 139-110 and 139-110.1, and the site plan submission requirements for a zoning permit set forth in Section 139-113.E.	

TOTAL NUMBER OF ORDINANCE PROPOSALS WITH RELEVANCE TO LANDSCAPES3: 14
TOTAL NUMBER OF ORDINANCE PROPOSALS CONSISTENT WITH LANDSCAPES3: 14

December 01, 2022 Page 4 of 4

# Ordinance Review Letters



COMMISSIONERS Marian D. Moskowitz Josh Maxwell Michelle Kichline

Brian N. O'Leary, AICP Executive Director PLANNING COMMISSION Government Services Center, Suite 270 601 Westtown Road P. O. Box 2747 West Chester, PA 19380-0990 (610) 344-6285 Fax (610) 344-6515



November 2, 2022

Linda Csete, Manager/Secretary Charlestown Township PO Box 507 Devault, PA 19432-0507

Re: Zoning Ordinance Amendment – Conditional Use Procedures

# Charlestown Township - ZA-10-22-17394

Dear Ms. Csete:

The Chester County Planning Commission has reviewed the proposed Zoning Ordinance Amendment as submitted pursuant to the provisions of the Pennsylvania Municipalities Planning Code, Section 609(e). The referral for review was received by this office on October 7, 2022. We offer the following comments to assist in your review of the proposed Zoning Ordinance Amendment.

#### **DESCRIPTION:**

- 1. The Township proposes the following amendments to its Zoning Ordinance:
  - A. Adding a subsection, Section 27-1809, which addresses the imposition of conditions and requiring an Environmental Impact Assessment report.
  - B. Adding a subsection, Section 27-1809.3, which addresses the general procedures and review of conditional use submissions.

#### **COMMENTS:**

- 2. The Township should consider the implications of proposed language of Section 27-1809.3.H, which requires that Conditional Use submissions and Preliminary Plans for subdivision, land development or tentative plan for a planned residential development be submitted at the same time. Our concern is related to the differing time frames of the two procedures, which could create administrative issues.
- 3. The Township Solicitor should verify that all proposed language consistent with the provisions of the Pennsylvania Municipalities Planning Code, Act 247 as amended.
- 4. There is a minor typographical error in the sixth line of proposed Section 27-1809.3.F, the word and is written as "a.nd".

Re: Zoning Ordinance Amendment – Conditional Use Procedures

# Charlestown Township - ZA-10-22-17394

# <u>RECOMMENDATION</u>: The Township should consider the comments in this letter before acting on the proposed zoning ordinance amendment.

We request an official copy of the decision made by the Township Supervisors, as required by Section 609(g) of the Pennsylvania Municipalities Planning Code. This will allow us to maintain a current file copy of your ordinance.

Sincerely,

Glenn Bentley

Senior Review Planner



COMMISSIONERS Marian D. Moskowitz Josh Maxwell Michelle Kichline

Brian N. O'Leary, AICP Executive Director PLANNING COMMISSION Government Services Center, Suite 270 601 Westtown Road P. O. Box 2747 West Chester, PA 19380-0990 (610) 344-6285 Fax (610) 344-6515



November 3, 2022

Linda Csete, Manager/Secretary Charlestown Township PO Box 507 Devault, PA 19432-0507

Re: Zoning, Subdivision and Land Development and Stormwater Management Ordinance Amendments – Riparian Buffer Provisions, Trees and Landscaping and Mitigation of Removed Vegetation

# Charlestown Township - ZA-10-22-17395, SA-10-22-17396 & MA-10-22-17397

Dear Ms. Csete:

The Chester County Planning Commission has reviewed the proposed Amendments as submitted pursuant to the provisions of the Pennsylvania Municipalities Planning Code, Section 609(e). The referral for review was received by this office on October 7, 2022. We offer the following comments to assist in your review of the proposed Ordinance Amendments.

#### **DESCRIPTION:**

- 1. The Township proposes the following amendments to its Zoning Ordinance:
  - A. Add a definition for the term "Riparian Buffer Area" to Section 27-1618.
  - B. The provisions of Section 27-1618.2 Wetlands and Riparian Buffers are revised to add prohibited uses or activities and riparian buffer restoration planting requirements, requirements for the buffer maintenance plan and an exemption for single family dwellings given certain conditions and Board approval of Landscape Plans.

The amendments to the Subdivision and Land Development Ordinance address:

- C. Adding 11 tree-related definitions to Section 22-202 Definition of Terms.
- D. Revision Section 22-512 Trees and Landscaping to include: support statements, Street Tree standards, Tree and Associated Native Vegetation Protection standards, Tree Replacement provisions and Vegetation Protection provisions.
- E. Amending Appendix 6 to add Item 6A List of Recommended Street Trees, 6B List of Recommended Trees for Buffer Areas and Along Property Lines, 6C List of Recommended Evergreen Trees, 6D List of Recommended Shrubs, 6E List of Recommended Wetland

Re: Zoning Ordinance Amendment – Riparian Buffer Provisions

# Charlestown Township - ZA-10-22-17395

Trees, and Basin, Bioswale and Drainage Swale Shrubs and amending Appendix Item -20 Schedule of Tree Replacement Values.

The amendment to the Stormwater Management Ordinance addresses:

F. Adding a new subsection to Section 23-301.1 the Performance Standards of the Stormwater Management Chapter of the Township Code. The proposed language of Section 23-301.1.B states "The Board of Supervisors may require an Applicant to mitigate vegetation removal that results in unacceptable measurements of offsite impacts from stormwater runoff or soil erosion. The extent of impacts, and the type, extent and quantified results of required mitigation shall be determined by the Township Engineer." The following subsections will be renumbered C through P.

#### **COMMENTS:**

#### Zoning Ordinance Amendment Comments:

2. The first section of the zoning ordinance amendment adds a definition for the term "Riparian Buffer Area" to Section 27-1618, which indicates a buffer width of 50 feet from the stream bank is required. The CCPC recommends a minimum width riparian buffer of 75-100 feet, measured from each side of the watercourse. A two-tiered riparian buffer is recommended with stricter standards applied in the area immediately adjacent to stream. This two-tiered buffer would include a 25 to 35 foot-wide inner buffer in which disturbance is prohibited or very limited, and a 50 to 65 foot-wide outer buffer in which a maximum disturbance limit of 20% is allowed.

We also encourage the Township to craft regulations that establish riparian buffers in accordance with the PA Department of Environmental Protection's Chapter 102 for all Special Protection Waters, which requires a wider buffer of 150 feet. The most restrictive ordinance standard would apply when there are overlapping regulations for Special Protection Waters. The ordinance could simply reference Chapter 102 rather than including the specific state regulations. For more information, see the Riparian Buffer eTool at: <a href="https://www.chescoplanning.org/MuniCorner/eTools/44-RiparianBuffers.cfm">https://www.chescoplanning.org/MuniCorner/eTools/44-RiparianBuffers.cfm</a>

The proposed amendment should include information about where in Section 27-1618 the definition is to be placed. We recommend that this definition also be included in Section 27-202, Definition of Terms.

#### <u>Subdivision and Land Development Ordinance Amendments Comments:</u>

- 3. In Section 22-512.3.A, the Township may want to consider including provisions that allow the Township Engineer to make the final determination on street tree placement inside/outside the right-of-way to allow additional flexibility and site specific analysis.
- 4. In Section 22-512.3, we suggest adding a provision stating that street trees are required to be staggered (so they are not directly across from each other) on each side of the roadway and to include provisions regarding minimum spacing of street trees.
- 5. To better protect woodlands, a maximum disturbance limit should be established in Section 22-512.4.A. We recommend that the Township consider including regulations that limit disturbance of a woodlands to a maximum of 50%. Such regulations should establish a definition for

Re: Zoning Ordinance Amendment – Riparian Buffer Provisions

Charlestown Township - ZA-10-22-17395

"woodland" that is defined in a measurable way, such as a definition that is based on the number of trees within a wooded area that have grown to a specific diameter at breast height. The Township may also want to indicate when establishing woodland protection standards that they do not apply to timber harvesting or forestry (as defined in the MPC) as to avoid conflicts with ACRE. For more information on woodlands protection and recommended standards see Woodlands Conservation eTool at: https://www.chescoplanning.org/MuniCorner/eTools/46-Woodlands.cfm.

A timber harvesting plan, consistent with the Penn State Extension model could be required for timber harvesting operations.

https://extension.psu.edu/forest-management-and-timber-harvesting-in-pennsylvania

- There appears to be some strikeouts in tree spacing requirements of Appendix 6A that should be 6. removed before the amendments are adopted.
- 7. The Township should consider adopting the tree replacement fees (Appendix 20) as part of the Township's fee schedule rather than in the ordinance appendices, so it can be more easily amended in the future.

#### Stormwater Management Ordinance Amendment Comment:

8. The proposed amendment is appropriate.

#### RECOMMENDATION: The Township should consider the comments in this letter before acting on the proposed zoning ordinance amendment.

We request an official copy of the decision made by the Township Supervisors, as required by Section 609(g) of the Pennsylvania Municipalities Planning Code. This will allow us to maintain a current file copy of your ordinance.

Sincerely,

Glenn Bentlev

Senior Review Planner



COMMISSIONERS Marian D. Moskowitz Josh Maxwell Michelle Kichline

Brian N. O'Leary, AICP Executive Director PLANNING COMMISSION Government Services Center, Suite 270 601 Westtown Road P. O. Box 2747 West Chester, PA 19380-0990 (610) 344-6285 Fax (610) 344-6515



November 23, 2022

James Logan, Manager Coatesville City 1 City Hall Place Coatesville, PA 19320

Re: Zoning Ordinance Amendment – Eliminating Residential Conversions

# City of Coatesville - ZA-10-22-17435

Dear Mr. Logan:

The Chester County Planning Commission has reviewed the proposed City of Coatesville Zoning Ordinance amendment as submitted pursuant to the provisions of the Pennsylvania Municipalities Planning Code, Section 609(e). The referral for review was received by this office on October 25, 2022. We offer the following comments to assist in your review of the proposed Zoning Ordinance amendment.

#### **DESCRIPTION:**

1. The City of Coatesville proposes to remove all references to "residential conversion" (i.e., the subdivision of one dwelling to accommodate more dwellings) from the Zoning Ordinance. Residential conversions are currently generally regulated by special exception. References to residential conversion are to be eliminated from the Residential Neighborhood (RN-4) District, the Residential Conservation (RC) District, the Institutional Districts (i.e., the Public Service (PS) District), the Neighborhood Commercial (C-1) District, the Central Business (C-2) District, the Highway Commercial (C-3) District, the Mixed Use Development (MU) Overlay District, as well as references to residential conversions from Supplemental Use Regulations, Off-Street Parking and Loading Regulations, and from the "City of Coatesville Table of Residential Neighborhood District Uses".

#### LANDSCAPES:

2. The City of Coatesville is located within the **Urban Center Landscape** designation of **Landscapes3**, the 2018 County Comprehensive Plan. The vision for the **Urban Center Landscape** is historic downtown and established neighborhoods serving as civic, economic, and population centers with a traditional town character, accommodating substantial future growth at a medium to high intensity. Transportation infrastructure improvements and amenities supporting a walkable community should be provided and integrated into the public transportation and roadway systems. We recommend that the City consider the comments in this review letter to make the amendment more consistent with the objectives of the **Urban Center Landscape** and with the housing objectives of **Landscapes3**.

Re: Zoning Ordinance Amendment – Eliminating Residential Conversions

# City of Coatesville - ZA-10-22-17435

#### COMMENTS:

3. The conversion of some structures into residential units can provide opportunities for affordably-priced housing. "Live" Objective B of *Landscapes3* is to accommodate housing at costs accessible to all residents. Additionally, the County has established the A+ Homes initiative, which focuses on creating homes that are attractive, affordably-priced, adaptable, aging-friendly, and accessible. Additional information on the A+ Homes initiative is available online at: <a href="https://www.chescoplanning.org/Housing/aPlusHomes.cfm">https://www.chescoplanning.org/Housing/aPlusHomes.cfm</a>.

We understand that the City may wish to preserve the integrity of its various neighborhoods by retaining their residential character, but we also encourage expanded opportunities for a diversity of housing options. Residential conversions provide options for seniors to age in place and can also help preserve large or older structures. Therefore, we suggest that the City consider retaining the opportunity for residential conversions in appropriate locations, and possibly in a more limited number of zoning districts, by conditional use instead of by special exception as currently regulated. This will permit the City Council to "...attach such reasonable conditions and safeguards, in addition to those expressed in the ordinance, as it may deem necessary to implement the purposes of ...the zoning ordinance." (Municipalities Planning Code, Section 913.2(a)).

Additional suggestions on regulating residential conversions are available in the Chester County Planning Commission's eTool: <u>eTools: Residential Conversions (chescoplanning.org)</u> Also, concepts regarding accessory apartments are available at: <u>eTools: Accessory Dwelling Units (chescoplanning.org)</u>

4. **SECTION XIII** of the proposed amendment reads: Article XII, Supplemental Use Regulations, §224-59, Accessory uses and structures, Part (e), Bed-and-breakfast inn, Subsection [1], is hereby amended by deleting the subsection in its entirety and replacing it as follows:

This Section reference may be more properly identified as: "Section 224-59., Accessory Uses and Structures, Subsection B., Residential accessory uses and structures, Part (2), Ancillary residential accessory uses and structures, Part (e) Bed-and-breakfast inn, Subsection [1] A bed-and-breakfast shall...".

5. It appears that the City Zoning Ordinance retains a definition of "RESIDENTIAL CONVERSION"; the City should consider eliminating this definition if all other references to residential conversion are also to be removed.

<u>RECOMMENDATION</u>: The City should consider the comments in this letter before acting on the proposed zoning ordinance amendment.

We request an official copy of the decision made by City Council, as required by Section 609(g) of the Pennsylvania Municipalities Planning Code. This will allow us to maintain a current file copy of your ordinance.

Sincerely,

Wes Bruckno, AICP Senior Review Planner

les Bruckno



COMMISSIONERS Marian D. Moskowitz Josh Maxwell Michelle Kichline

Brian N. O'Leary, AICP Executive Director PLANNING COMMISSION Government Services Center, Suite 270 601 Westtown Road P. O. Box 2747 West Chester, PA 19380-0990 (610) 344-6285 Fax (610) 344-6515



November 15, 2022

Barbara Kelly, Manager 110 Bell Tavern Road Downingtown, PA 19335

Re: Zoning Ordinance Amendment - Keeping of Chickens as an Accessory Use and Related

Standards

# East Caln Township - ZA-10-22-17438

Dear Ms. Kelly:

The Chester County Planning Commission has reviewed the proposed East Caln Township Zoning Ordinance Amendment as submitted pursuant to the provisions of the Pennsylvania Municipalities Planning Code, Section 609(e). The referral for review was received by this office on October 31, 2022. We offer the following comments to assist in your review of the proposed Township Zoning Ordinance amendment.

#### **DESCRIPTION:**

- 1. East Caln Township proposes the following amendments to its Zoning Ordinance:
  - A. Provide minimum standards for the keeping of domesticated chickens; residents may keep domestic chickens on a noncommercial basis as an accessory use to a residence, the proposed ordinance includes provisions that can limit the adverse effects of the activity on surrounding properties;
  - B. Define "Domestic chickens", "Chicken run or pen", and "Henhouse or chicken coop";
  - C. Include limits of the numbers of chickens permitted per lot size;
  - D. The keeping of domestic chickens is permitted as an accessory use to a single-family detached dwelling in the R-1, R-2, R-3 and R-4 zoning districts; and
  - E. Provide for setbacks, structure designs, areas for chickens to run, screening, noise protection, and other provisions.

#### LANDSCAPES:

2. East Caln Township is primarily located within the **Suburban Landscape** designation of **Landscapes3**, the 2018 County Comprehensive Plan. The vision for the **Suburban Landscape** is predominantly residential communities with locally-oriented commercial uses and facilities, accommodating growth at a medium density that retains a focus on residential neighborhoods, with enhancements in housing diversity and affordability. Additionally, roads, sidewalks and paths with convenient access to parks and community facilities should be provided. The proposed zoning ordinance amendment consistent with the objectives of the **Suburban Landscape** due to its provisions that will tend to limit the adverse effects of chicken-keeping on adjacent residents.

Re: Zoning Ordinance Amendment - Keeping of Chickens as an Accessory Use and Related

Standards

# East Caln Township - ZA-10-22-17438

#### **COMMENTS:**

3. Section 225-20.B(7)d) prohibits roosters, which is appropriate. The Township should be aware that hens can occasionally be quite vocal.

- 4. Section 225-20.B(7)e)2) permits up to three chickens may on lots of 0.25 to 0.49 acre. The setback requirements in the following subsection (including 50 feet from all adjacent residences not occupied by the owner of the chickens and 15 feet from all property lines) may make it difficult for a 0.25 acre lot to accommodate chickens. However, we note these setbacks are most likely appropriate to avoid conflicts with neighboring properties.
- 5. Section 225-20.B(7)e)5)i. and ii. prohibit odor and noise that is perceptible at lot lines. Perceptions of odor and noise may be subjective and dependent on winds, and enforcing such provisions may be challenging.
- 6. We endorse the provisions that require coops and pens to protect against predators.
- 7. Section 225-20.B(7)e)5)iii. regulates the disposal of chicken manure. We note that that limited amounts of manure could be retained on-site without adverse effects if properly composted, and with appropriate setbacks from adjacent properties.
- 8. The Chester County Planning Commission's eTool "Backyard Chicken Keeping" contains additional helpful recommendations on municipal regulation for the keeping of chickens, at: <a href="http://www.chescoplanning.org/MuniCorner/Tools/Chickens.cfm">http://www.chescoplanning.org/MuniCorner/Tools/Chickens.cfm</a>. The Chester County Agricultural Development Council also offers an information sheet on "Backyard Poultry in Chester County", at: <a href="https://www.chescofarming.org/PDF/Info-Chickens.pdf">https://www.chescofarming.org/PDF/Info-Chickens.pdf</a>

**RECOMMENDATION:** East Caln Township should consider the comments in this letter before acting on the proposed zoning ordinance amendment.

We request an official copy of the decision made by the East Caln Township Supervisors, as required by Section 609(g) of the Pennsylvania Municipalities Planning Code. This will allow us to maintain a current file copy of your ordinance.

Sincerely,

Wes Bruckno, AICP Senior Review Planner

Ves Bruckno



COMMISSIONERS Marian D. Moskowitz Josh Maxwell Michelle Kichline

Brian N. O'Leary, AICP Executive Director PLANNING COMMISSION Government Services Center, Suite 270 601 Westtown Road P. O. Box 2747 West Chester, PA 19380-0990 (610) 344-6285 Fax (610) 344-6515



November 14, 2022

Pauline Garcia-Allen, Manager Oxford Borough 401 Market Street PO Box 380 Oxford, PA 19363

Re: Subdivision and Land Development Ordinance Amendment - Age-Restricted Residential

Community

# Oxford Borough - SA-10-22-17425

Dear Ms. Garcia-Allen:

The Chester County Planning Commission has reviewed the proposed Subdivision and Land Development Ordinance Amendment as submitted pursuant to the provisions of the Pennsylvania Municipalities Planning Code, Section 505(a). The referral for review was received by this office on October 18, 2022. We offer the following comments to assist in your review of the proposed Subdivision and Land Development Ordinance Amendment.

#### **DESCRIPTION:**

- 1. Oxford Borough proposes the following amendments to its Subdivision and Land Development Ordinance:
  - A. Revising the definitions for the terms Dwelling or Dwelling Unit and Mobile Home in Section 22-301 and the addition of definitions for the terms: Tract, Tract Area, Recreation Land and Trail, Trail Cartpath and Trail Shoulder.
  - B. The provisions of 22-702 for Minor Streets and Permanent Cul-de-Sacs are revised. The Block Standards are revised to require sidewalks on both sides of a street.
  - C. A new subsection comprehensively addressing Trails is added to Section 22-709.
  - D. Section 22-710 regulating required Impact Studies is revised.
  - E. The Lighting requirements of Section 22-711 are revised.

#### **BACKGROUND:**

2. The County Planning Commission has recently reviewed a previous version of the proposed language. That review, CCPC# SA-08-22-17299, was dated September 1, 2022. Also, we recently reviewed two zoning ordinance amendments addressing Age-Restricted Residential

Re: Subdivision and Land Development Ordinance Amendment - Age-Restricted Residential

Community

# Oxford Borough - SA-10-22-17425

Communities, those reviews ZA-10-22-17418 & ZA-10-22-17419 were dated November 10, 2022, and a Conditional Use proposal for an Age-Restricted Residential Community sited at the Moran Tract on the west side of the Borough. That review, CU-09-22-17386, was dated November 1, 2022.

#### COMMENTS:

- 3. We note that the Borough has added a reference to Section 27-1317(3)(B) of the zoning ordinance related to Trail Corridors traversing areas of common open space in proposed Section 22-709.(J)(7), made minor revisions to the requirements for Traffic Impact Studies, and Environmental Impact Assessments included a recommendation from our previous review to add e-bikes to the list of motorized vehicles that are permitted on Bikeways.
- 4. The proposed amendments are appropriate.

## **RECOMMENDATION:** The County Planning Commission supports the adoption of the proposed amendment.

We request an official copy of the decision made by Borough Council, as required by Section 505(b) of the Pennsylvania Municipalities Planning Code. This will allow us to maintain a current file copy of your ordinance.

Sincerely,

Glenn Bentley Senior Review Planner

cc: Stacy Fuller, Borough Solicitor



COMMISSIONERS Marian D. Moskowitz Josh Maxwell Michelle Kichline

Brian N. O'Leary, AICP Executive Director PLANNING COMMISSION Government Services Center, Suite 270 601 Westtown Road P. O. Box 2747 West Chester, PA 19380-0990 (610) 344-6285 Fax (610) 344-6515



November 10, 2022

Pauline Garcia-Allen, Manager Oxford Borough 401 Market Street PO Box 380 Oxford, PA 19363

Re: Zoning Ordinance Amendment - Age-Restricted Residential Community

# Oxford Borough - ZA-10-22-17418 & ZA-10-22-17419

Dear Ms. Garcia-Allen:

The Chester County Planning Commission has reviewed the proposed Zoning Ordinance Amendment as submitted pursuant to the provisions of the Pennsylvania Municipalities Planning Code, Section 609(e). The referral for review was received by this office on October 18, 2022. We offer the following comments to assist in your review of the proposed Zoning Ordinance Amendment.

#### **DESCRIPTION:**

- 1. ZA-10-22-17418 The Borough proposes the following amendments to its zoning ordinance:
  - A. New definitions for the terms: Dwelling or Dwelling Unit, Mobile Home, Tract, Tract Area, Community Center Recreation Land and Trails are added to Section 27-202 Definitions of Terms.
  - B. Revisions to the non-residential parking standards, landscaping and lighting provisions in the General Regulations and Applicability of Part 12 are added.
  - C. Revisions are proposed to Part 13, the Supplemental Land Use regulations addressing Accessory Buildings or Structures, Common Open Space Design, Ownership and Maintenance, and a new subsection is added, Section 27-1317.4, related to Age-Restricted Residential Communities.
- 2. ZA-10-22-17419 The Borough proposes the following amendments to its zoning ordinance:
  - D. Age-Restricted Residential Community is added as a use permitted by conditional use in the PD-1 Planned Development zoning district as Section 27-405.D.
  - E. A new subsection is added to Part 13 the Supplemental Land Use Regulations, Section 27-1333 addressing Age-Restricted Residential Communities. The proposed language includes: a purpose statement, dwelling types permitted, accessory buildings and structures, tract area and frontage requirements, required impact studies, commonly owned facilities, sewer and

Re: Zoning Ordinance Amendment - Age-Restricted Residential Community

# Oxford Borough - ZA-10-22-17418 & ZA-10-22-17424

water requirements, density and bonuses, area and bulk provisions for each dwelling type and the community center, common open space requirements, architectural standards, utilities, lighting, signs, parking and additional development regulations.

#### BACKGROUND:

3. The County Planning Commission has reviewed previous versions of these amendments. Those reviews, ZA-08-22-17297 & ZA-08-22-17298, were dated September 1, 2022. More recently the County Planning Commission reviewed a Conditional Use proposal for an Age-Restricted Residential Community sited at the Moran Tract on the west side of the Borough.

#### LANDSCAPES:

4. The Planned Development 1 (PD-1) zoning district where the proposed Age-Restricted Residential Community use would be permitted is located within the **Urban Center Landscape** designation of **Landscapes3**, the 2018 County Comprehensive Plan. The vision for the **Urban Center Landscape** is historic downtown and established neighborhoods serving as civic, economic, and population centers with a traditional town character, accommodating substantial future growth at a medium to high intensity. The proposed Age-Restricted Residential Community use is consistent with the objectives of the **Urban Center Landscape**.

Oxford Region - The proposed zoning ordinance amendment was submitted to the Oxford Region Planning Committee ORPC) for review regarding land use and density as specified in the 2012 Oxford Region Multimunicipal Comprehensive Plan. The Borough's PD-1 District lies within two land use categories as identified in the Plan, Town Residential and Commerce, that are both considered growth areas. The ORPC membership discussed the proposed ordinance amendments at their August 2022 meeting, considered the recommended strategies of the Town Residential and Commerce land use areas, and deemed the proposed amendments generally consistent with the land use strategies of the 2012 Multimunicipal Comprehensive Plan.

#### **COMMENTS:**

- 5. The revisions included in the revised language appear to be minor in their scope. Noted revisions relate to the use of e-bikes on certain sections of the trail network, the addition of a community pool as an amenity permitted at an Age-Restricted Residential Community Center and the wording of the subsection addressing Density Bonuses and the requirements of the MS4 Pollution Reduction Plan was slightly revised.
- 6. These revisions are appropriate, and we have no additional comments on these changes.

<u>RECOMMENDATION</u>: The County Planning Commission supports the adoption of the proposed amendment.

Re: Zoning Ordinance Amendment - Age-Restricted Residential Community

# Oxford Borough - ZA-10-22-17418 & ZA-10-22-17424

We request an official copy of the decision made by Borough Council, as required by Section 609(g) of the Pennsylvania Municipalities Planning Code. This will allow us to maintain a current file copy of your ordinance.

Sincerely,

Glenn Bentley

Senior Review Planner

cc: Stacey Fuller, Borough Solicitor



COMMISSIONERS Marian D. Moskowitz Josh Maxwell Michelle Kichline

Brian N. O'Leary, AICP Executive Director PLANNING COMMISSION Government Services Center, Suite 270 601 Westtown Road P. O. Box 2747 West Chester, PA 19380-0990 (610) 344-6285 Fax (610) 344-6515



November 15, 2022

Pauline Garcia-Allen, Manager Oxford Borough 401 Market Street PO Box 380 Oxford, PA 19363

Re: Zoning Ordinance Amendment – Certificates of Use and Occupancy

# Oxford Borough - ZA-10-22-17424

Dear Ms. Garcia-Allen:

The Chester County Planning Commission has reviewed the proposed Zoning Ordinance Amendment as submitted pursuant to the provisions of the Pennsylvania Municipalities Planning Code, Section 609(e). The referral for review was received by this office on October 20, 2022. We offer the following comments to assist in your review of the proposed Zoning Ordinance Amendment.

#### **DESCRIPTION:**

- 1. The Borough proposes the following amendments to its Zoning Ordinance:
  - A. Two new definitions of the terms "Temporary Access Certificate" and "Temporary Use and Occupancy Certificate" are added to Section 27-202 Definitions.
  - B. The existing provisions of Section 27-2003 Certificates of Use and Occupancy are removed and replaced in their entirety. The expanded provisions regulate the requirements and issuance of the above listed Certificates.

#### **COMMENTS:**

2. The proposed amendment is appropriate.

<u>RECOMMENDATION</u>: The County Planning Commission supports the adoption of the proposed zoning ordinance amendment.

Re: Zoning Ordinance Amendment – Certificates of Use and Occupancy

# Oxford Borough - ZA-10-22-17424

We request an official copy of the decision made by Borough Council, as required by Section 609(g) of the Pennsylvania Municipalities Planning Code. This will allow us to maintain a current file copy of your ordinance.

Sincerely,

Glenn Bentley

Senior Review Planner

cc: Stacy Fuller, Borough Solicitor



COMMISSIONERS Marian D. Moskowitz Josh Maxwell Michelle Kichline

Brian N. O'Leary, AICP Executive Director PLANNING COMMISSION Government Services Center, Suite 270 601 Westtown Road P. O. Box 2747 West Chester, PA 19380-0990 (610) 344-6285 Fax (610) 344-6515



November 21, 2022

Caitlin Ianni, Township Secretary Penn Township 260 Lewis Road West Grove, PA 19390

Re: Subdivision and Land Development Ordinance Amendment – Removing the Stormwater

Management Regulations

# Penn Township - SA-10-22-17439

Dear Ms. Ianni:

The Chester County Planning Commission has reviewed the proposed Subdivision and Land Development Ordinance amendment as submitted pursuant to the provisions of the Pennsylvania Municipalities Planning Code, Section 505(a). The referral for review was received by this office on October 31, 2022. We offer the following comments to assist in your review of the proposed Subdivision and Land Development Ordinance (SLDO) amendment.

#### **DESCRIPTION:**

- 1. Penn Township proposes the following amendment to its Subdivision and Land Development Ordinance:
  - A. Removing Sections 416.101 through 416.907 also known as the Penn Township 2013 Stormwater Management Ordinance. Appendices A-E of the SLDO will also be removed.
  - B. The Township proposes to enact the replacement Stormwater Management Ordinance as a "stand alone" document rather than include it as part of the Township Subdivision and Land Development Ordinance. We understand that the Township will adopt the 2022 version of the Stormwater Management Ordinance at the same meeting where the 2013 version is removed from the SLDO.

#### COMMENT:

2. The proposed amendment is appropriate. If applicable, the Township should ensure that any cross references to Section 416 have been corrected.

**RECOMMENDATION:** The County Planning Commission supports the adoption of the proposed amendment.

Re: Subdivision and Land Development Ordinance Amendment – Removing the Stormwater

Management Ordinance

# Penn Township - SA-10-22-17439

We request an official copy of the decision made by the Township Supervisors, as required by Section 505(b) of the Pennsylvania Municipalities Planning Code. This will allow us to maintain a current file copy of your ordinance.

Sincerely,

Glenn Bentley

Senior Review Planner

cc: Winifred Sebastian Moran, Township Solicitor



COMMISSIONERS Marian D. Moskowitz Josh Maxwell Michelle Kichline

Brian N. O'Leary, AICP Executive Director PLANNING COMMISSION
Government Services Center, Suite 270
601 Westtown Road
P. O. Box 2747
West Chester, PA 19380-0990
(610) 344-6285
Fax (610) 344-6515



November 16, 2022

Erin McPherson, Director of Planning and Zoning Tredyffrin Township 1100 Duportail Road Berywn, PA 19312

Re: Zoning Ordinance Amendment - Short-Term Rentals Located in a Historic Structure, R-1/2 and

R-1 Residence Zoning Districts

# Tredyffrin Township – ZA-10-22-17423

Dear Ms. McPherson:

The Chester County Planning Commission has reviewed the proposed Zoning Ordinance Amendment as submitted pursuant to the provisions of the Pennsylvania Municipalities Planning Code, Section 609(e). The referral for review was received by this office on October 20, 2022. We offer the following comments to assist in your review of the proposed amendment.

#### **DESCRIPTION:**

- 1. The Township proposes the following amendments to its Zoning Ordinance:
  - A. Add Short-term rentals located in a historic structure, subject to the provisions of Section 208-122.1a, to the list of uses permitted by special exception in the R-1/2 and R-1 Residence zoning districts; and
  - B. Add Section 208-122.1a, pertaining to criteria for special exception approval for a short-term rental in a historic structure.

#### **BACKGROUND:**

2. The County Planning Commission previously reviewed an amendment to the Township zoning ordinance which proposed the addition of "short-term rental (as part of a dwelling in a multi-use development)" to the list of uses permitted by special exception in the C-2 Commercial district, along with the addition of short-term rental to the list of uses permitted by special exception in the TCD Town Center district (CCPC# ZA-11-21-16994, dated December 7, 2021). According to our records, the Township adopted this zoning amendment on January 18, 2022.

#### **COMMENTS:**

- 3. We recommend that the Township review the <u>Short-terms Rentals</u> and <u>Adaptive Reuse</u> Planning eTools for additional issues to consider as part of this amendment submission, such as the maximum number of nights a residence can be rented per year, and signage restrictions. These eTools are available online at:
  - https://www.chescoplanning.org/MuniCorner/eTools/15-ShortTermRentals.cfm.
  - https://www.chescoplanning.org/MuniCorner/eTools/02-AdaptiveReuse.cfm.

Re: Zoning Ordinance Amendment - Short-Term Rentals Located in a Historic Structure, R-1/2 and

R-1 Residence Zoning Districts

# Tredyffrin Township – ZA-10-22-17423

4. Section 208-122.1a.A(1) states that the historic structure must be listed in the 2003 Historic Resources Survey. We suggest that the Township consider incorporating additional language indicating that this survey may be later amended. We note that Recommendation 3.2 in the Township's Comprehensive Plan, Update the Township's Historic Resources Survey, states that "Resources identified in the 2003 Survey should be reevaluated, and Township resources eligible since 2003 be included as part of this update" (page 39).

5. Section 208-122.1a.B states that any short-term rental in the Township shall be subject to Chapter 150, Property Registration for Short-term Rentals. It is our understanding that these proposed standards are currently under review by the Township, and that this Township Code amendment is being considered for adoption at the same time as this zoning amendment submission.

In our previous review letter (CCPC# ZA-11-21-16994), the County Planning Commission recommended that the Township should consider registration requirements. We endorse the Township's efforts in incorporating these standards into the Township Code. The Township should ensure that consistent terminology is adopted throughout the Township Code pertaining to its short-term rental standards.

# <u>RECOMMENDATION</u>: The Township should consider the comments in this letter before acting on the proposed zoning ordinance amendment.

We request an official copy of the decision made by the Township Supervisors, as required by Section 609(g) of the Pennsylvania Municipalities Planning Code. This will allow us to maintain a current file copy of your ordinance.

Sincerely,

Paul Farkas

Senior Review Planner



COMMISSIONERS Marian D. Moskowitz Josh Maxwell Michelle Kichline

Brian N. O'Leary, AICP Executive Director PLANNING COMMISSION Government Services Center, Suite 270 601 Westtown Road P. O. Box 2747 West Chester, PA 19380-0990 (610) 344-6285 Fax (610) 344-6515



November 21, 2022

Erin McPherson, Director of Planning and Zoning Tredyffrin Township 1100 Duportail Road Berywn, PA 19312

Re: Zoning Ordinance Amendment – Compatible Multifamily Dwelling or Apartment House,

O Office District

# Tredyffrin Township – ZA-10-22-17436

Dear Ms. McPherson:

The Chester County Planning Commission has reviewed the proposed Zoning Ordinance Amendment as submitted pursuant to the provisions of the Pennsylvania Municipalities Planning Code, Section 609(e). The referral for review was received by this office on October 27, 2022. We offer the following comments to assist in your review of the proposed amendment.

#### **DESCRIPTION:**

- 1. The Township proposes the following amendments to its Zoning Ordinance:
  - A. Add a definition for the term "Dwelling, Compatible Multifamily or Apartment House" to Section 208-6;
  - B. Add "Compatible Multifamily Dwelling or Apartment House" to the list of uses permitted by-right in the O Office Zoning District; and
  - C. Add Section 208-42.3, Design Standards for Compatible Multifamily Dwelling and Apartment House. The proposed standards include the following:
    - The use shall abut or share a tract with an auxiliary health club and/or full-service hotel within the Office District:
    - The use shall have a lot area for the tract of 3,700 square feet per dwelling unit, with no more than 200 dwelling units;
    - The use shall be limited to studio, 1 and 2 bedroom dwelling units;
    - Parking spaces shall be calculated for the totality of the tract, subject to the joint covenant between the lots (in the event they are not on the same lot); and
    - Total parking required for the use may be reduced by up to 25 percent.
- 2. The County Planning Commission reviewed an earlier version of this amendment on September 1, 2022 (CCPC# ZA-08-22-17296). We note that the proposed revisions in the latest version of this amendment include the following:
  - Replace all references to a "hotel" with the phrase "full-service hotel";
  - Revisions to the proposed definition of "Dwelling, Compatible Multifamily or Apartment House" including added language that the health club and/or full-service hotel has a

Re: Zoning Ordinance Amendment – Compatible Multifamily Dwelling or Apartment House,

O Office District

# Tredyffrin Township – ZA-10-22-17436

minimum of 25,000 square feet of active indoor and outdoor amenities inclusive of fitness facilities, swimming pool and café/restaurant, in addition to having a minimum gross floor area of 75,00 square feet;

- The requirement for pedestrian connectivity between the use and the auxiliary health club and/or full-service hotel now states that it shall include covered walkways, sidewalks, and/or crosswalks;
- The impervious surface requirements have been revised to indicate that such surfaces shall be minimized through the use of structured parking facilities and green roof buildings in which the green roof shall be 50% of the gross roof area of the Compatible Multifamily Dwelling or Apartment House excluding the parking structure; and
- The parking requirements have been revised to indicate that parking shall be based on the parking requirement set forth in Section 208-103, and that the number of required spaces may be reduced up to 25 percent at the discretion of the Planning Commission based on a parking analysis prepared by a qualified traffic engineer.
- 3. It is our understanding that the purpose of this amendment petition is to allow for the construction of an apartment building on a 5.38 acre site (UPI# 43-6F-7.1, 750 East Swedesford Road) located at the southeast corner of Swedesford Road and Old Eagle School Road. We note that this parcel adjoins a 14.53 acre parcel (UPI# 43-6F-7) that is the site of an existing health club (Lifetime Fitness). The applicant and Township should refer to page 4 of our prior review letter pertaining to our comments about future development considerations for this site.

#### **LANDSCAPES:**

The Township's O Office districts are located within the Suburban, Suburban Center, and 4. Natural Landscape designations of *Landscapes3*, the 2018 County Comprehensive Plan. The vision for the Suburban Landscape is predominantly residential communities with locallyoriented commercial uses and facilities, accommodating growth at a medium density that retains a focus on residential neighborhoods, with enhancements in housing diversity and affordability. Additionally, roads, sidewalks and paths with convenient access to parks and community facilities should be provided. The vision for the Suburban Center Landscape is regional economic, population and transportation centers with varying land uses, accommodating substantial future growth of medium to high intensity. Repurposing obsolete structures and sites and encouraging sustainable development will be critical as suburban centers grow, and transportation infrastructure and amenities will need to expand to create an integrated multimodal network. As an overlay of all other landscapes, the county's Natural Landscapes consist of a network of streams, wetlands, floodplains, and forests that are protected by regulations or should be subject to limited disturbance. Conservation practices should protect and restore these natural resources. Multifamily residential development, including residential units proposed as part of a mixed-use development, is an appropriate use in the Suburban Landscape and Suburban Center Landscape designations.

#### COMMENTS:

5. For clarity purposes, the Township should identify how a "full-service hotel" differs from a hotel, as currently defined in Section 208-6 of the Township Zoning Ordinance. We note that the existing definition of a hotel is not proposed to be amended as part of this submission.

Re: Zoning Ordinance Amendment – Compatible Multifamily Dwelling or Apartment House,

O Office District

# Tredyffrin Township – ZA-10-22-17436

# <u>RECOMMENDATION</u>: The Township should consider the comments in this letter before acting on the proposed zoning ordinance amendment.

We request an official copy of the decision made by the Township Supervisors, as required by Section 609(g) of the Pennsylvania Municipalities Planning Code. This will allow us to maintain a current file copy of your ordinance.

Sincerely,

Paul Farkas

Senior Review Planner

Paul Farhas



COMMISSIONERS Marian D. Moskowitz Josh Maxwell Michelle Kichline

Brian N. O'Leary, AICP Executive Director PLANNING COMMISSION Government Services Center, Suite 270 601 Westtown Road P. O. Box 2747 West Chester, PA 19380-0990 (610) 344-6285 Fax (610) 344-6515



November 4, 2022

Christopher Bashore, Manager West Goshen Township 1025 Paoli Pike West Chester, PA 19380

Re: Zoning Ordinance Amendment – Historic Inn, R-3B Flexible Design Conservation District

Zone C

# West Goshen Township – ZA-10-22-17390

Dear Mr. Bashore:

The Chester County Planning Commission has reviewed the proposed Zoning Ordinance Amendment as submitted pursuant to the provisions of the Pennsylvania Municipalities Planning Code, Section 609(e). The referral for review was received by this office on October 5, 2022. We offer the following comments to assist in your review of the proposed amendment.

#### **DESCRIPTION:**

- 1. The Township proposes the following amendments to its Zoning Ordinance:
  - A. Add a definition for the term "Historic Inn" to Section 84-8. An historic inn is defined as a building designated as a Class I or Class II Historic Resource in the 2013 West Goshen Township Historic Atlas which is adaptively reused for the principal use of providing sleeping accommodations to the transient public in room or suites. The proposed definition also indicates that the following accessory uses may also be provided within the building(s) or on the lot: restaurant, lounge, meeting rooms, banquet facilities, retail shops, recreation facilities such as swimming pool, exercise room, sauna, spa or similar accessory uses that are commonly provided at a full service hotel;
  - B. Add Historic Inn to the list of uses permitted by conditional use in the R-3B Flexible Design Conservation District Zone C; and
  - C. Add area and bulk requirements for an Historic Inn to Section 84-16.C. Standards for lot size, lot width, lot width at street right-of-way line, lot coverage, green area, maximum building height for new buildings, front yard, side yard, rear yard, and minimum buffer zone requirements are provided. Additionally, this Section states that the maximum number of guest rooms permitted on the lot is 60, and that the parking for an historic inn shall be the same as the minimum number for a hotel in Section 84-55.I.
- 2. The Greystone Hall site (UPI# 52-3J-599 and 52-5-613, 49.31 acres) is situated on the south side of Aram Avenue west of Phoenixville Pike within the Woodlands at Greystone development. It is our understanding that the purpose of this amendment is to allow for the adaptive reuse of the existing mansion and carriage house on this site into an historic inn, which would include rooms/suites, dining facilities, and a spa. It is also our understanding that this property is currently utilized as a venue for weddings and private events. Our comments about the redevelopment of this site commence on page 2 of this review letter.

Re: Zoning Ordinance Amendment – Historic Inn, R-3B Flexible Design Conservation District

Zone C

# West Goshen Township – ZA-10-22-17390

#### **LANDSCAPES:**

3. The Township's R-3B District Zone C designation, generally located on the west side of Phoenixville Pike north of the West Chester Bypass, is located within the **Suburban Landscape** and **Natural Landscape** designations of **Landscapes3**, the 2018 County Comprehensive Plan. The vision for the **Suburban Landscape** is predominantly residential communities with locally-oriented commercial uses and facilities, accommodating growth at a medium density that retains a focus on residential neighborhoods, with enhancements in housing diversity and affordability. As an overlay of all other landscapes, the county's **Natural Landscapes** consist of a network of streams, wetlands, floodplains, and forests that are protected by regulations or should be subject to limited disturbance. Conservation practices should protect and restore these natural resources. The adaptive reuse of the existing buildings for an historic inn is an appropriate use in the **Suburban Landscape.** The County Planning Commission encourages the preservation, rehabilitation and adaptive reuse of historic resources.

#### <u>COMMENTS – ZONING AMENDMENT:</u>

- 4. We recommend that the Township, in its review of both the proposed ordinance standards, along with any future development activity proposed for the Greystone Hall site, consider the recommendations set forth in the County Planning Commission's <u>Adaptive Reuse</u> planning eTool, which is available online at:

  https://www.chescoplanning.org/MuniCorner/eTools/02-AdaptiveReuse.cfm
- 5. In its evaluation of the proposed ordinance language, the Township should consider including standards to protect the historic setting, context, and siting of historic buildings during the subdivision and land development review process.
- 6. Section 84-14.6.C(8) states that no new buildings or structures shall be located in a buffer zone of not less than 100 feet wide. The Township should clearly identify whether or not parking is permitted within this buffer zone. We note that Section 84-57.6.A(2) of the Township Zoning Ordinance states that, for a mansion located on a country house estate utilized as a reception hall, museum, et al in the R-3B District, new driveways, parking areas and associated directional signs may be located in the required 100 foot buffer zone, provided that said parking areas are screened by a vegetative buffer screen approved by the Board of Supervisors shielding the proposed parking areas from adjacent streets and/or residential properties.
- 7. The Township should clearly identify which signage standards apply for an historic inn in the R-3B district. Section 84-57.6.A(9) of the Township Zoning Ordinance states that, for a mansion located on a country house estate, one place sign shall be permitted, which shall contain no other information other than such identification of the premises and shall comply with Section 84-52 of the Zoning Ordinance.
- 8. We suggest that the Township require the applicant to submit an impact assessment report with the conditional use application for an historic inn, which evaluates the potential impacts on the surrounding community.

#### COMMENTS - REDEVELOPMENT OF GREYSTONE HALL SITE:

The applications materials provided with the zoning amendment included The Inn at Greystone Hall Master Plan, prepared by Power Studio Architects with Evolve Hospitality Group and Avison Young Hospitality Group, and dated June 14, 2022. We note that the Master Plan indicates that, in addition to

Re: Zoning Ordinance Amendment – Historic Inn, R-3B Flexible Design Conservation District

Zone C

# West Goshen Township – ZA-10-22-17390

the adaptive reuse of the mansion and carriage house, new cottages and pavilion buildings lining the historic mansion lawn and a guest court facing the carriage house will be provided. We recommend that the applicant and Township consider the following issues in its review of any future development activity that is proposed for this site:



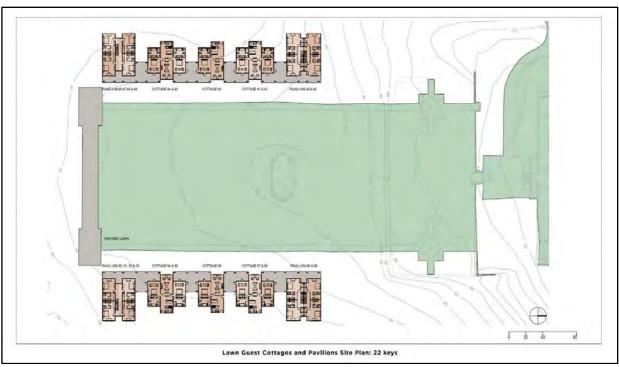


Detail, page 10: Master Plan for the Inn at Greystone Hall

Re: Zoning Ordinance Amendment – Historic Inn, R-3B Flexible Design Conservation District

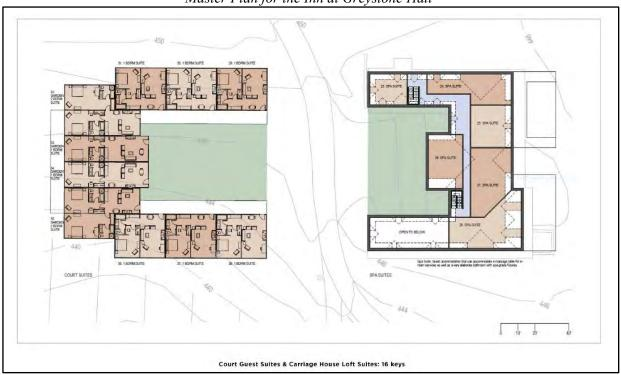
Zone C

# West Goshen Township – ZA-10-22-17390



Detail, page 18 (new cottages and pavilion buildings along the historic mansion lawn):

Master Plan for the Inn at Greystone Hall



Detail, page 19 (guest court suites facing carriage house): Master Plan for the Inn at Greystone Hall

Re: Zoning Ordinance Amendment – Historic Inn, R-3B Flexible Design Conservation District

Zone C

# West Goshen Township – ZA-10-22-17390

9. The Township should reserve taking action on a conditional use application for the proposed historic inn use until the proposal has been reviewed by the Township's Historical Commission. "Appreciate" Objective A of *Landscapes3*, the 2018 County Comprehensive Plan, is to preserve historic resources in their context while supporting appropriate reuse as a vital part of our community infrastructure and character. Additional information on this issue is available online at: www.chescoplanning.org/Landscapes3/1c-Appreciate.cfm.

- 10. The cottages proposed near the Greystone main house and carriage house, and the pavilion buildings along the historic mansion lawn, should be symbiotic in architectural style to blend in with historic buildings and the historic landscape setting.
- 11. The continued and future use and economic viability of historic buildings should be a focus of the proposed redevelopment of this site. For instance, if the cottages as new buildings would become more popular or profitable than Inn rooms in the historic buildings, a plan should be in place to preserve and reuse the historic buildings.
- 12. We suggest that the applicant and Township consider incorporating a plan for the continued preservation and use of the historic buildings into an operation and maintenance agreement for the property.
- 13. The applicant and Township should ensure that the design of the parking facilities for the historic inn mitigates any negative impacts upon the integrity and historic context of the site. Additionally, adequate landscaping/vegetative screening should be provided between the parking facilities and the nearby residential units within the Woodlands at Greystone development.

<u>RECOMMENDATION</u>: The Township should consider the comments in this letter before acting on the proposed zoning ordinance amendment.

We request an official copy of the decision made by the Township Supervisors, as required by Section 609(g) of the Pennsylvania Municipalities Planning Code. This will allow us to maintain a current file copy of your ordinance.

Sincerely,

Paul Farkas

Senior Review Planner

cc: Jerrehian LLC (c/o Dean Jerrehian)



## THE COUNTY OF CHESTER

COMMISSIONERS Marian D. Moskowitz Josh Maxwell Michelle Kichline

Brian N. O'Leary, AICP Executive Director PLANNING COMMISSION Government Services Center, Suite 270 601 Westtown Road P. O. Box 2747 West Chester, PA 19380-0990 (610) 344-6285 Fax (610) 344-6515



November 18, 2022

Shanna Lodge, Manager Willistown Township 688 Sugartown Road Malvern, PA 19355

Re: Zoning Ordinance Amendment – Various Amendments; Subdivision and Land Development Ordinance (SLDO) Amendment – Cul-de-sac and Other Single Access Streets; and Miscellaneous Ordinance Amendment – Steep Slope Conservation District

# Willistown Township – ZA-10-22-17428, SA-10-22-17429 and MA-10-22-17430

Dear Ms. Lodge:

The Chester County Planning Commission has reviewed the proposed Zoning Ordinance, SLDO, and miscellaneous ordinance amendments, which were received by this office on October 20, 2022. The proposed Zoning and SLDO amendments were reviewed pursuant to the provisions of Sections 609(e) and 505(a) of the Pennsylvania Municipalities Planning Code, respectively, and we offer the following comments to assist in your review of the proposed amendments.

#### **DESCRIPTION:**

- 1. The Township proposes the following amendments to the Township Code:
  - A. New or amended definitions for the following terms in the Township Zoning Ordinance: Building Area/Coverage; Dwelling Unit; Impervious Surface; and No-Impact Home Occupation;
  - B. Amend the yard exception standards for accessory uses and buildings in Section 139-94.A of the Zoning Ordinance;
  - C. Add subsection C to Section 139-103, pertaining to front yard exception standards for porches on a single family detached dwelling in the R-3 Residence District;
  - D. Amend subsection J(1)(g) of Section 113-110, pertaining to wall and ground sign standards for all business, commercial, or industrial districts;
  - E. Amend subsection B(2)(b) of Section 139-110.1, pertaining to wall signs permitted on the front façade of a building;
  - F. Amend Section 139-113.E, pertaining to the site plan submission requirements for a zoning permit;
  - G. Revise a section reference currently provided in Section 139-118.1.A(5);
  - H. Amend subsection (6) of Section 139-154.F, the uses permitted in the common open space of developments in the OSC Open Space Conservation District;
  - I. Amend the Steep Slope Conservation District standards set forth in Section 73-31.A and Section 73-31.B of the Township Code;
  - J. Amend Section 123-24.A of the Township SLDO, pertaining to the design standards for the paved turnaround of a cul-de-sac street; and
  - K. Add subsection G to Section 123-24 of the Township SLDO, which states that no parking shall be permitted on the cul-de-sac turnaround in order to facilitate access for emergency vehicles.

email: ccplanning@chesco.org • website: www.chescoplanning.org

Re: Zoning Ordinance Amendment – Various Amendments; Subdivision and Land Development Ordinance Amendment – Cul-de-sac and Other Single Access Streets; and Miscellaneous

Ordinance Amendment – Steep Slope Conservation District

# Willistown Township – ZA-10-22-17428, SA-10-22-17429 and MA-10-22-17430

#### **COMMENTS:**

2. We acknowledge that many of the proposed revisions in these amendments to the Township Code are minor in nature (e.g., corrections to section references).

- 3. According to our copy of the Township Zoning Ordinance, definitions are provided in Section 139-6, rather than Section 139-2 as stated in the introductory language in Section 1 of the draft ordinance. This should be corrected by the Township in the final draft ordinance.
- 4. The County Planning Commission recently reviewed a zoning amendment from the Township pertaining to the definitions and regulations for agricultural uses (CCPC# ZA-07-22-17269, dated August 12, 2022). According to our records, this amendment was adopted by the Township on September 2, 2022.

In comment #4 of our previous review, we noted that the draft ordinance proposed to replace the term "farm use" in Section 139-12.D with the term "agriculture" as a permitted use in the RU District. We suggested, for consistency purposes, that the Township consider amending subsection (6) of Section 139-154.F, the common open space standards of the OSC Open Space Conservation District, which also contained in the term "farm use." We acknowledge, and endorse, that the Township proposes to replace the term "farm use" in Section 139-154.F(6) with the term "agriculture" as part of the current amendment submission.

5. In its review of the proposed cul-de-sac design standards, we recommend that the Township consider allowing mountable curbs on the central island. Additional information on this topic is provided in the County Planning Commission's <u>Multimodal Circulation Handbook (2016 Update)</u>, which is available online at:

https://www.chescoplanning.org/municorner/MultiModal/18-Spur.cfm.

## <u>RECOMMENDATION</u>: The Township should consider the comments in this letter before acting on the proposed amendments.

We request an official copy of the decision made by the Township Supervisors, as required by Section 609(g) of the Pennsylvania Municipalities Planning Code. This will allow us to maintain a current file copy of your ordinance.

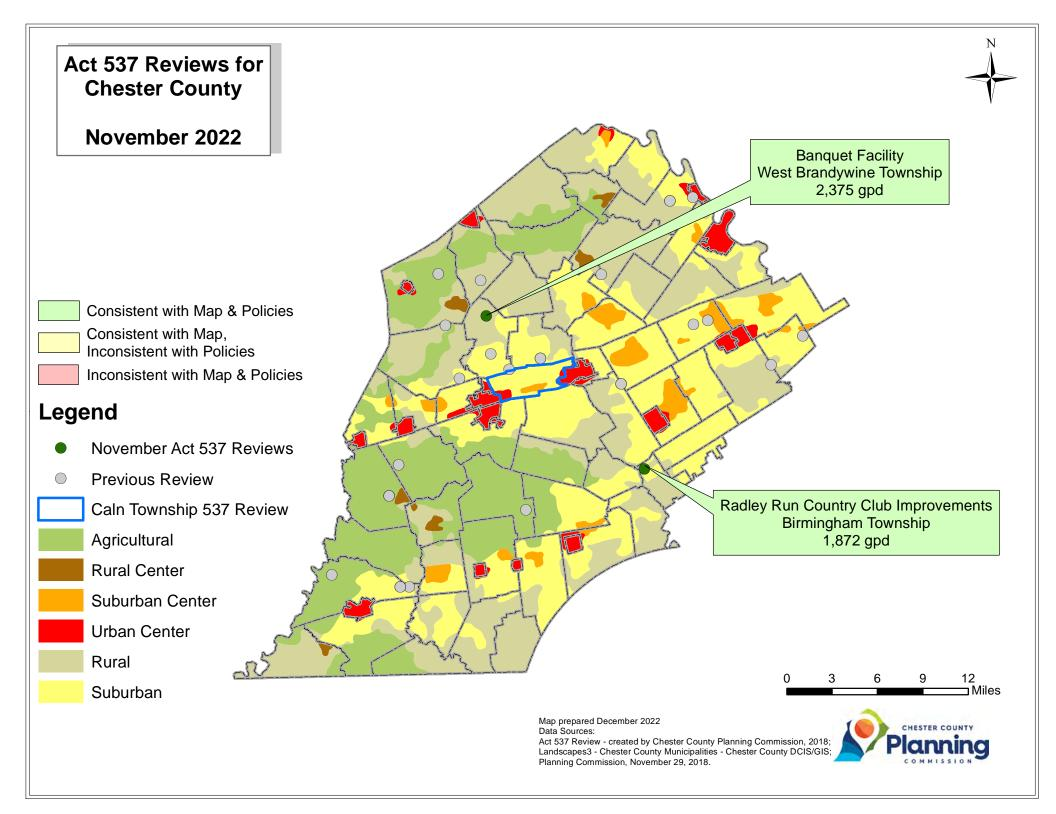
Sincerely,

Paul Farkas

Senior Review Planner

Paul Farlas

# Act 537 Reviews



#### Chester County Planning Commission December 14, 2022

#### **ENVIRONMENTAL PLANNING ACTIVITIES**

#### Sewage Facilities Planning

MAJOR REVISIONS TO MUNICIPAL PLANS: **None** 

MINOR REVISIONS TO MUNICIPAL PLANS:

#### West Brandywine Township, Banquet Facility

The applicant is proposing an 11,000 sf banquet facility on 26.5 acres. The site is on Horseshoe Pike, near the intersection with Manor Road (Route 82). The amount of wastewater for the project is 2,375 gpd. The project is to be served by an individual on-lot sewage disposal system. This project is designated as a Rural Landscape and is consistent with *Landscapes3*.

#### Birmingham Township, Radley Run Country Club Improvements

The applicant is proposing site improvements, including the relocation of locker rooms and dining facilities and the addition of event space to the existing Radley Run Country Club, on 97.28 acres. The site is on Country Club Road, beyond the intersection with General Lafayette Boulevard. The amount of wastewater for the project is 1,872 gpd. The project is to be served by the existing sewage disposal system operated by the country club. This project is designated as both a Suburban and Rural Landscape and is consistent with *Landscapes3* with construction occurring in the Suburban Landscape.

#### **TOPIC: Environmental**

Item: Caln Township Act 537 Plan- Consistent

#### Background

This Draft Plan Update was prepared to provide updated information on the Township to plan for different wastewater disposal contingencies over the next 20 years for the Township's two service areas. As proposed, the selected alternative is to continue to utilize the two service providers, Downingtown Area Regional Authority (DARA) and Pennsylvania American Water Company (PAWC).

#### Discussion

The Act 537 Plan is consistent with the goals of *Landscapes3*, as all lands are located within the Urban Center, Suburban Center and Suburban Landscapes. Further, the continued use of the DARA and PAWC systems would be consistent with *Landscapes3* Goal for Connect which supports efficient and reliable utility infrastructure systems that responsibly serve thriving communities.

*Watersheds* objective 7.2 of Goal 7 states, "concentrate planned utility service areas to support designated growth areas." As proposed, the project supports the goals and objectives of *Watersheds*.

The Planning Commission supports the Plan and recommended that DEP approve the Plan.

#### Action Requested

Staff requests ratification of the attached review letters containing the comments noted above.

12/14/2022

# **Major Revisions**



## THE COUNTY OF CHESTER

COMMISSIONERS Marian D. Moskowitz Josh Maxwell Michelle Kichline

Brian N. O'Leary, AICP Executive Director PLANNING COMMISSION Government Services Center, Suite 270 601 Westtown Road P. O. Box 2747 West Chester, PA 19380-0990 (610) 344-6285 Fax (610) 344-6515



November 28, 2022

Ross Bickhart, PE Gilmore & Associates, Inc. 119 E. Linden Street Kennett Square, PA 19348 rbickhart@gilmore-assoc.com

Re: Caln Township Act 537 Plan Update-2022, Caln Township

Dear Mr. Bickhart:

The Chester County Planning Commission (Planning Commission) has reviewed the Draft 537 Plan Update for Caln Township, dated October 2022 as required by Section 71.31(b) of the Pennsylvania Sewage Facilities Act (Act 537). The Plan was prepared by Gilmore and Associates Inc. and was received on October 5, 2022. As proposed, the selected alternative is to continue to utilize the two service providers, Downingtown Area Regional Authority (DARA) and Pennsylvania American Water Company (PAWC).

The following comments are offered based on review of the document:

- A. Consistency of the Act 537 Plan Update with the County Comprehensive Plan *Landscapes3*:
  - 1. Landscapes 3 Map:

*Landscapes3* designates the area of Caln Township as being located within the Urban Center, Suburban Center, and Suburban Landscapes. The Planning Commission finds the proposal to be consistent with the Map of *Landscapes3* (2018).

2. Landscapes 3 Plan:

As presented, the areas currently connected and proposed to connect to the public system, are located within a designated growth area, and are consistent with Landscapes3 Connect Objective F, which states, "Coordinate water and sewage facilities planning with land use planning so that development is directed toward designated growth areas with adequate and well-maintained infrastructure."

B. Consistency of the Selected Alternative with *Landscapes3*:

The selected alternative for Caln Township is to continue to utilize the existing systems as indicated by the Township as Pennsylvania American Water Company and Downingtown Area Regional Authority. The proposed alternative is consistent with *Landscapes3* Connect Goal, "Advance efficient, reliable, and innovative transportation, utility, and communications

email: ccplanning@chesco.org • website: www.ChescoPlanning.org

infrastructure systems that responsibly serve thriving and growing communities." As proposed, this connection is consistent with *Landscapes3*.

#### C. Consistency with the County Water Resources Plan - *Watersheds*:

*Watersheds*, the water resources element of the County comprehensive plan, identifies Objective 7.2 of Goal 7, "concentrate planned utility service areas to support designated growth areas." Caln Township, according to the Landscapes Map, is located within the Urban Center, Suburban Center, and Suburban Landscape, and as such, the proposed plan update is consistent with the objectives of Watersheds.

#### D. General Comments:

- 1. The Planning Commission would like to commend Caln Township for revisiting their 2005 Plan and incorporating current data and analysis to plan for the next 20 years, which includes planning for wastewater service contingencies, should development occur when capacity is not available by that service provider. This includes the provision to divert flows to PAWC should DARA's treatment facilities not be upgraded at the time they would be needed, with the ability to change flow direction upon availability to go back to DARA, allowing Caln Township to address sewage needs as the Township continues to develop.
- 2. According to the National Pipeline Mapping System (NMPS), portions of the Township are located within areas containing pipelines operated by TransCanada/Columbia Gas and Transco/Williams Gas Pipeline Company. While the location of these corridors do not preclude development along the pipeline corridor itself, there may be special steps that can avoid negative impacts or interactions between the public and the pipeline. The Planning Commission recommends contacting the pipeline operator to coordinate construction activities. Contact information for the operators can be found on the Chester County Pipeline Information Center website <a href="http://www.landscapes2.org/pipeline/Operators.cfm">http://www.landscapes2.org/pipeline/Operators.cfm</a>.

Thank you for the opportunity to offer comments on this Plan. We hope that these comments will be of assistance as you prepare for submission of this planning document to the PA DEP. If you have any questions, please contact me at 610-344-6285 or conwell@chesco.org.

Sincerely,
Chui J Conwell

Carrie J. Conwell, AICP Senior Environmental Planner

cc: Elizabeth Mahoney, PaDEP

Ryan Oxenford, Chester County Health Department
Scot Gill, Director of Wastewater for Caln Township

email: ccplanning@chesco.org • website: www.ChescoPlanning.org

# **Minor Revisions**

3800-FM-WSWM0362B Rev. 9/2005

## DEPARTMENT OF ENVIRONMENTAL PROTECTION BUREAU OF WATER SUPPLY AND WASTEWATER MANAGEMENT

DEP CODE #1-15911-115-3



#### SEWAGE FACILITIES PLANNING MODULE COMPONENT 4B - COUNTY PLANNING AGENCY REVIEW (or Planning Agency with Areawide Jurisdiction)

**Note to Project Sponsor:** To expedite the review of your proposal, one copy of your completed planning package and or copy of this *Planning Agency Review Component* should be sent to the existing county planning agency or planning agency with areawide jurisdiction for their comments.

planning agency with areawide jurisdiction for their comments.						
SECTION A. PROJECT NAME (See Section A of instructions)						
Project Name & Municipality Radley Run Country Club Clubhouse Improvements, Birmingham Township						
SECTI	ON B.	REV	IEW SCHEDULE (See Section B of instructions)			
1. Da	te plan	receive	ed by county planning agency. October 12, 2022			
	-		ed by planning agency with areawide jurisdiction <u>N/A</u> Agency name <u>N/A</u>			
3. Da	3. Date review completed by agency <u>December 2, 2022</u>					
SECTI	ON C.	AGE	NCY REVIEW (See Section C of instructions)			
Yes X	No	1.	Is there a county or areawide comprehensive plan adopted under the Municipalities Planning Code (53 P.S. 10101 <i>et seq.</i> )? <b>Landscapes3</b> , the Chester County Comprehensive Plan, was adopted in 2018. <b>Watersheds</b> , the Chester County			
□		•	Comprehensive Plan Integrated Water Resources Element, was adopted in 2002.			
X		2.	Is this proposal consistent with the comprehensive plan for land use?  According to the Landscapes map adopted in 2018, the proposed subdivision/land development includes land designated as the Suburban Landscape. The vision for the Suburban Landscape is predominantly residential communities with locally-oriented commercial uses and facilities, accommodating growth at a medium density that retains a focus on residential			
			neighborhoods, with enhancements in housing diversity and affordability. Both on-lot and public sewer systems are supported in this landscape. The western portion of the site is located within the Rural Landscape. The vision for the Rural Landscape is the preservation of significant areas of open space, critical natural areas, and cultural resources with a limited amount of context sensitive development permitted to accommodate residential and farm needs. On-lot sewage disposal, or very limited public or community sewer service to serve cluster development or concentrations of failing on-lot sewage systems, is supported in this landscape.			
X		3.	Does this proposal meet the goals and objectives of the plan?  If no, describe goals and objectives that are not met While a portion of this parcel is located in the Rural Landscape, the proposed improvements are located within the Suburban Landscape and are consistent with Landscapes3.			
X		4.	Is this proposal consistent with the use, development, and protection of water resources?  If no, describe inconsistency			
X		5.	Is this proposal consistent with the county or areawide comprehensive land use planning relative to Prime Agricultural Land Preservation? If no, describe inconsistencies:			
	X	6.	Does this project propose encroachments, obstructions, or dams that will affect wetlands?  If yes, describe impact:			
		7.	Will any known historical or archaeological resources be impacted by this project? <b>Not Known</b> .  If yes, describe impacts The project site is situated within the Brandywine Battlefield National Historic Landmark. The Battle of Brandywine was the largest single-day land battle and one of the largest engagements of the Revolutionary War, spanning portions of today's Kennett, New Garden, East Marlborough, Newlin, Pocopson, West Bradford, East Bradford, Birmingham, Thornbury, Pennsbury and Westtown Townships and Kennett Square Borough. Landscapes 3 recognizes the Brandywine Battlefield as an overlay area on the Landscapes Map. Overlay areas do not replace the underlying landscape categories, but they identify areas where continued preservation of these resources is a high priority. Development within or adjacent to the Brandywine Battlefield should preserve key lands, adaptively reuse historic resources, and apply context-sensitive design to integrate with distinctive cultural features and the nationally significant cultural landscape. The applicant and Township should also be aware that the American Battlefield Protection Program (ABPP) Phase 3 - Eastern Brandywine Battlefield Study is underway.			
	X	8.	Will any known endangered or threatened species of plant or animal be impacted by the development project?			
	X	9.	Is there a county or areawide zoning ordinance?			
		10.	Does this proposal meet the zoning requirements of the ordinance? N/A			

3800-FM-WSWM0362B Rev. 9/2005					
Yes	No	SEC	TION C. AGENCY REVIEW (continued)		
		11.	Have all applicable zoning approvals been obtained? <b>N/A</b>		
	X	12.	Is there a county or areawide subdivision and land development ordinance? <b>No</b>		
		13.	Does this proposal meet the requirements of the ordinance? <b>N/A</b> If no, describe which requirements are not met		
X		14.	Is this proposal consistent with the municipal Act 537 Official Sewage Facilities Plan? If no, describe inconsistency		
		15.	Are there any wastewater disposal needs in the area adjacent to this proposal that should be considered by the municipality? <b>Not known</b> If yes, describe		
		16.	Has a waiver of the sewage facilities planning requirements been requested for the residual tract of this subdivision? If yes, is the proposed waiver consistent with applicable ordinances. <b>Not Known</b> If no, describe inconsistencies		
X		17.	Does the county have a stormwater management plan as required by the Stormwater Management Act? If yes, will this project plan require the implementation of storm water management measures? According to our records, all municipalities have updated their stormwater management ordinances to be consistent with Chester County's PA DEP approved stormwater management (SWM) plan, dated July 2, 2013. We note that on February 10, 2022, the Chester County Board of Commissioners adopted a resolution to amend the County-wide Act 167 Stormwater Management Plan for Chester County. PA to replace the model ordinance. MS4 permitted municipalities should be consistent with the updated model by September 30, 2022, per PA DEP requirements. For more information and updates on this process please visit the Chester County Water Resources Authority at http://www.chesco.org/water		
		18.			
			Name, Title and signature of person completing this section:		
			Name: Carrie J. Conwell, AICP Title: Senior Environmental Planner Date: 12/2/2022  Signature: Church Conwell  Signature: Church Conwell		
			Name of County or Areawide Planning Agency: Chester County Planning Commission		
			Address: Government Services Center, Suite 270 601 Westtown Road		
			P.O. Box 2747		
			West Chester, PA 19380-0990		
			Telephone Number: (610) 344-6285		
SECTI	ON D.	ADD	ITIONAL COMMENTS (See Section D of instructions)		
This submission does does not indicate that the Planning Module is consistent with Township planning. Please be advised that DEP may require additional information from the municipality and/or applicant to determine consistency with local planning and/or to show references to Act 537 planning and applicable municipal ordinances.					
The Planning Commission previously reviewed a submission on the same project as Case Numbers LD-07-21-16818 and SD-07-21-16826 and found the project to be consistent with the Suburban Landscape, where development is proposed.					
PC53-1	<u>1-22-174</u>	<u> 175</u>			
			ency must complete this Component within 60 days. y additional comments are to be returned to the applicant.		
cc: Elizabeth Mahoney, PaDEP Chester County Health Department Hanna Colin, Radley Run Country Club Quina Nelling, Birmingham Township Samuel Renauro, SR3 Engineers					

3800-FM-WSWM0362B Rev. 9/2005

## 05 COMMONWEALTH OF PENNSYLVANIA DEPARTMENT OF ENVIRONMENTAL PROTECTION BUREAU OF WATER SUPPLY AND WASTEWATER MANAGEMENT

DEP CODE #1-15960-402-2



#### SEWAGE FACILITIES PLANNING MODULE COMPONENT 4B - COUNTY PLANNING AGENCY REVIEW (or Planning Agency with Areawide Jurisdiction)

**Note to Project Sponsor:** To expedite the review of your proposal, one copy of your completed planning package and or copy of this *Planning Agency Review Component* should be sent to the existing county planning agency or planning agency with areawide jurisdiction for their comments.

planning agency with areawide jurisdiction for their comments.				
SECTION A. PROJECT NAME (See Section A of instructions)				
Project	Name	& Mun	icipality <u>Banquet Facility, West Brandywine Township</u>	
SECT	ION B.	REV	IEW SCHEDULE (See Section B of instructions)	
1. Da	ite plan	receiv	ed by county planning agency. October 04, 2022	
	•		ed by planning agency with areawide jurisdiction N/A Agency name N/A	
3. Da	ite revie	ew com	npleted by agency November 3, 2022	
SECT	ION C.	AGE	ENCY REVIEW (See Section C of instructions)	
Yes X	No	1.	Is there a county or areawide comprehensive plan adopted under the Municipalities Planning Code (53 P.S. 10101 <i>et seq.</i> )? <b>Landscapes3</b> , the Chester County Comprehensive Plan, was adopted in 2018. <b>Watersheds</b> , the Chester County Comprehensive Plan Integrated Water Resources Element, was adopted in 2002.	
		2.	Is this proposal consistent with the comprehensive plan for land use?  According to the Landscapes map adopted in 2018, the proposed subdivision/land development includes land designated as the Rural Landscape. The vision for the Rural Landscape is the preservation of significant areas of open space, critical natural areas, and cultural resources with a limited amount of context sensitive development permitted to accommodate residential and farm needs. On-lot sewage disposal, or very limited public or community sewer service to serve cluster development or concentrations of failing on-lot sewage systems, is supported in this landscape. We note that the property is located at the major intersection of Routes 322 and 82 and, as such, the proposal is consistent with Landscapes3.	
<b>X</b> *		3.	Does this proposal meet the goals and objectives of the plan? If no, describe goals and objectives that are not met For consistency with the resource protection goals of Landscapes3, the applicant should retain as much of the existing wooded areas and hedgerows on the site as possible.	
X		4.	Is this proposal consistent with the use, development, and protection of water resources?  If no, describe inconsistency Landscapes3 Protect Objective A states: "Guide development away from sensitive natural resources and toward areas appropriate for accommodating growth." According to PA Code Title 25, Chapter 93, this proposal is located in a watershed or sub-watershed that has a stream use designated as High Quality Waters, the Indian Creek. These streams are given high priority when considering watershed protection measures. The applicant may need to conduct further coordination with DEP or other agencies in order to comply with the water quality standards set forth in this regulation.	
X		5.	Is this proposal consistent with the county or areawide comprehensive land use planning relative to Prime Agricultural Land Preservation? If no, describe inconsistencies:	
	X	6.	Does this project propose encroachments, obstructions, or dams that will affect wetlands? If yes, describe impact:	
	X	7.	Will any known historical or archaeological resources be impacted by this project? <b>Not Known.</b> If yes, describe impacts	
	X	8.	Will any known endangered or threatened species of plant or animal be impacted by the development project?	
	X	9.	Is there a county or areawide zoning ordinance?	
		10.	Does this proposal meet the zoning requirements of the ordinance? N/A	

3800-FM-WSWM0362B Rev. 9/2005				
Yes	No	SECT	FION C. AGENCY REVIEW (continued)	
		11.	Have all applicable zoning approvals been obtained? <b>N/A</b>	
	X	12.	Is there a county or areawide subdivision and land development ordinance? <b>No</b>	
		13.	Does this proposal meet the requirements of the ordinance? <b>N/A</b> If no, describe which requirements are not met	
	X	14.	Is this proposal consistent with the municipal Act 537 Official Sewage Facilities Plan? If no, describe inconsistency	
		15.	Are there any wastewater disposal needs in the area adjacent to this proposal that should be considered by the municipality? <b>Not known</b> If yes, describe	
		16.	Has a waiver of the sewage facilities planning requirements been requested for the residual tract of this subdivision? If yes, is the proposed waiver consistent with applicable ordinances. <b>Not Known</b> If no, describe inconsistencies	
X		17.	Does the county have a stormwater management plan as required by the Stormwater Management Act? If yes, will this project plan require the implementation of storm water management measures? According to our records, all municipalities have updated their stormwater management ordinances to be consistent with Chester County's PA DEP approved stormwater management (SWM) plan, dated July 2, 2013. We note that on February 10, 2022, the Chester County Board of Commissioners adopted a resolution to amend the County-wide Act 167 Stormwater Management Plan for Chester County, PA to replace the model ordinance. MS4 permitted municipalities will need to be consistent with the updated model by September 30, 2022, per PA DEP requirements. For more information and updates on this process please visit the Chester County Water Resources Authority at http://www.chesco.org/water	
		18.	Name, Title and signature of person completing this section:	
			Name: Carrie J. Conwell, AICP Title: Senior Environmental Planner Signature:  Date: 11/3/2022 Name of County or Areawide Planning Agency: Chester County Planning Commission Address: Government Services Center, Suite 270 601 Westtown Road P.O. Box 2747 West Chester, PA 19380-0990 Telephone Number: (610) 344-6285	
SECTI	ON D.	ADD	ITIONAL COMMENTS (See Section D of instructions)	
This submission does does not indicate that the Planning Module is consistent with Township planning. Please be advised that DEP may require additional information from the municipality and/or applicant to determine consistency with local planning and/or to show references to Act 537 planning and applicable municipal ordinances.				
According to the National Pipeline Mapping System (NMPS), the proposed project is located within an area that contains the Sunoco pipeline corridor. While the location of this project's proximity does not preclude development along the pipeline corridor, there may be special steps that can avoid negative impacts or interactions between the public and the pipeline. The Chester County Planning Commission recommends contacting the pipeline operator to coordinate construction activities in addition to calling 811 before digging. You can find contact information for the operator in your area by going to the Chester County Pipeline Information Center website https://www.chescoplanning.org/pic/operators.cfm and linking to the corresponding company.				
This project was previously reviewed under Act 247, as Cases LD-11-21-17000 and SD-11-21-16996 as consistent with Landscapes3.  The Chester County Planning Commission recommends that all municipalities adopt an ordinance requiring regular management, inspection and pump-out of all individual sewage systems, established in a legally enforceable manner. A municipal management program will be essential in helping to ensure the long-term viability of the individual systems that are proposed in this project.  PC53-10-22-17437				
The county planning agency must complete this Component within 60 days.  This Component and any additional comments are to be returned to the applicant.				

Elizabeth Mahoney, PaDEP Chester County Health Department Corinne Bentley, Site Contact

Dale Barnett, West Brandywine Township David DiCecco, D.L. Howell and Associates

# 2023 Work Program and Communications Plan

#### **Final Draft**

## 2023 Work Program



### **Table of Contents**

1.	Chapte	r 1: Using the Work Program	1
2.	Chapter 2: Work Program		
	a.	Preserve Work Program	3
	b.	Protect Work Program	4
	c.	Appreciate Work Program	6
	d.	Live Work Program	7
	e.	Prosper Work Program	9
	f.	Connect Work Program	11
	g.	Landscapes Vision and Map Work Program	13
	h	Ongoing Projects	16

# Chapter 1 Using this Work Program

The 2023 Work Program lists proposed projects and events for 2023 and provides more detailed administrative information about larger scale efforts. This information includes:

<u>Project Staffing</u>: Under each project, the lead division is listed; however, in a number of cases, the project is a multi-division team project. In these cases, other divisions involved in the project are also listed.

<u>Time Frame</u>: The time frame reflects the general timing of the project during the upcoming calendar year while noting if it will be a multiyear project.

**Funding:** In some cases, specific grants are helping to fund specific projects. These are noted when applicable.

<u>Staff Resources</u>: There are three levels of staff resources – limited, moderate, and significant. Limited usually involves one person or a smaller team for a project that can be completed relatively quickly or easily. Moderate usually involves a larger project managed by one person or a small team. Significant projects involve multiple people for a large project.

<u>Communications</u>: Three levels of communications are identified for each project, and these are focused on the four primary audiences of municipalities, implementation partners, policymakers, and the public.

#### **Communications Level I**

A level I project pertains to a single event or entity. It also can be a simple brochure, tool, or study about one topic. This type of project may have a limited audience such as a single municipality.

#### **Communications Level II**

A level II project spans over a couple of months to up to two years and includes more than one audience group. It also would include projects that have a couple of public meetings, events, an in-depth study, etc. Coordination with the executive director may be necessary.

#### **Communications Level III**

A level III project spans over one to three years and includes multiple audiences. The project would include multiple public meetings, hearings and events. Coordination with the executive director and the Chester County Commissioners is often necessary.

**Scoping Meetings:** There should usually be three scoping meetings during the process of completing a project, with a focus on the organization, production and communications, and project status. The exact nature of each meeting will depend on the specific project, and the need for scoping meetings for the Work Program projects will be determined by the management committee on a regular basis. Project leads should check with their manager to see if a scoping meeting is needed.

Project leads should prepare an agenda for the scoping meeting that addresses the purpose elements identified below. This agenda should be shared with all meeting participants ahead of time.

1

#### **Project Kickoff Meeting**

<u>Purpose</u>: Identify key planning issues to be addressed, important stakeholders, relationship to other CCPC projects, critical CCPC and intra-county coordination, overall timeline, anticipated events, and major resources needed.

#### **Key Participants:**

- Project Lead
- Division Director for Project Lead
- Key Staff Members for Project
- Executive Director
- Assistant Director
- Director of Design and Technology

**Time Frame**: Before project begins

**Duration of Meeting:** An hour

#### **Production and Communications Scoping Meeting**

<u>Purpose</u>: Discuss a detailed timeline, expected products, design needs, division coordination, communication needs, and meeting needs.

#### **Key Participants:**

- Project Lead
- Other Project Participants
- Division Director for Project Lead
- Representative of Design and Technology Division
- Representative of Communications Team

Time Frame: In early stages of project

**Duration of Meeting:** An hour

#### **Project Status Meeting**

<u>Purpose</u>: Determine the status of the project, the timeline, the production of materials, and communications, including communications after the project is completed.

2

#### Key Participants:

- Project Lead
- Other Project Participants
- Division Director for Project Lead
- Executive Director (if necessary)
- Assistant Director (if necessary
- Designer
- Representative of Communications Team

Time Frame: In mid-stage of project or other appropriate time.

Duration of Meeting: An hour, if needed

## Chapter 2 2023 Work Program

The 2023 Work Program lists proposed projects and events for 2023 that implement Landscapes3. This work program is structured around the six goal areas of Landscapes3 – Preserve, Protect, Appreciate, Live, Prosper, and Connect – plus work activities that implement the Landscapes vision and map.

These projects and events are larger scale efforts that have a distinct beginning and ending point and require more production and communications support. Major ongoing planning activities, which usually do not involve significant production or communications work, are listed at the end of this Chapter.

The Work Program for 2023 contains a large number of projects and events and is divided into the following topic areas:

- Preserve
- Protect
- Appreciate
- Live
- Prosper
- Connect
- Landscapes Vision and Map
- Ongoing Planning Activities

#### **Preserve Goal**

#### **Municipal Open Space Outreach**

Continue municipal outreach jointly with land trusts with the goal of helping municipalities augment their land preservation efforts.

```
Lead Division – Sustainability

2023 Time Frame – First half of year (Continuation of project from 2022)

Staff Resources – Moderate

Communications – Level I

Scoping Meetings Needed – Yes (Completed in 2022)
```

#### **Open Space Preservation Updated Mapping and Data (POST)**

Prepare annual summary of the amount and type of permanently protected open space in Chester County.

3

```
Lead Division – Multimodal Transportation Planning
2023 Time Frame – First quarter of year
Staff Resources – Limited
Communications – Level I
Scoping Meetings Needed - No
```

#### **Preserved Open Space Map**

Update the map of preserved open space to reflect eased areas on properties and revise POST information as necessary.

```
Lead Division – Design and Technology

Supporting Division – Multimodal Transportation Planning

2023 Time Frame – Full year

Staff Resources – Limited

Communications – Level I

Scoping Meetings Needed - Yes
```

#### **Open Space Summit**

Work with the Department of Parks and Preservation to convene an open space summit.

```
Lead Division —Sustainability

2023 Time Frame — First half of year

Staff Resources — Limited

Communications — Level II

Scoping Meetings Needed - Yes
```

#### **Protect Goal**

#### **Solar Ordinance Inventory and Outreach**

Conduct municipal inventory of grid-scale and accessory use solar ordinances; develop checklist using DVRPC's model, assess each ordinance based on checklist, conduct municipal outreach. Host relevant web-based trainings for municipalities as required for SolSmart certification.

```
Lead Division – Sustainability

Supporting Division – Design and Technology

2023 Timeframe – First half of year (Continuation of project from 2022)

Staff Resources – Moderate

Communications – Level I

Scoping Meeting Needed – Yes (completed in 2022)
```

#### **Sustainability Summit**

Plan and host in-person event for networking and speakers for full or half day conference, potentially including mobile workshops. This involves establishing a planning committee, coordinating presenters, program, catering, venue, promotion, etc. This would serve as the Protect event.

4

```
Lead Division – Sustainability

2023 Timeframe – First quarter, with event in April 2023

Staff Resources – Moderate

Communications – Level II

Scoping Meeting Needed – Yes
```

#### **Convene a Municipal Sustainability Cohort**

Develop and host a series of webinars and/or in-person events for municipal staff and/or officials to advance information-sharing and collaboration on projects that implement the Climate Action Plan. This could involve updating the 'Sustainable Practices' case studies on CCPC's website, bringing in outside speakers, creating informational content, etc.

```
Lead Division — Sustainability

2023 Timeframe — Full year

Staff Resources — Limited

Communications — Level I

Scoping Meetings Needed — Yes
```

#### **Sustainable Practices for HOAs**

Develop a slate of best practices for HOA management of open space (community gardens, agriculture, stormwater BMP management, stewardship of natural areas, etc.). Compile current data on solar panels as they relate to consumer aesthetic preferences and overall interest, potentially to include co-development of design guidelines for solar panel installations with an HOA focus group. Conduct outreach to HOAs (and to municipalities). Identify partners who could provide resources or programming, including Chester County Water Resources Authority (BMP training), Chester County Food Bank (raised beds), Natural Lands (land management), Penn State Extension (Master Watershed Stewards), etc.

```
Lead Division –Sustainability

2023 Time Frame – Full year

Staff Resources – Moderate

Communications – Level II

Scoping Meetings Needed – Yes
```

#### **Woodland and Tree Conservation**

Complete woodland and tree preservation program started in 2022, including woodland and natural resources stewardship planning, incentivizing easement programs, exploration of carbon credit programs, and dissemination of woodland conservation information.

5

```
Lead Division – Administration

Supporting Division – Sustainability

2023 Timeframe – First three quarters of year (continuation of project from 2022)

Staff Resources – Moderate

Communications – Level I

Scoping Meetings Needed – Yes (completed in 2022)
```

#### **Keep PA Beautiful Affiliate Implementation**

Convene a steering committee that will identify ways for the affiliate to connect volunteers to opportunities, expand capacity for litter abatement and beautification in communities, and connect schools and community groups with education programs related to litter abatement, waste, and environmental stewardship.

```
Lead Division – Sustainability

2023 Time Frame – Full year

Staff Resources – Limited

Communications – Level II

Scoping Meeting Needed - No
```

#### **Appreciate Goal**

#### **Brandywine Battlefield Phase 3**

Continue phase 3 of the Brandywine Battlefield study that examines the battlefield area.

```
Lead Division –Community Planning

2023 Time Frame – First three quarters of the year (continuation of project from 2021)

Staff Resources – Moderate

Communications – Level I

Scoping Meetings Needed - Yes
```

#### **Adaptive Reuse Design Guide**

Complete web-based design guide with case studies, real-world implementation techniques and strategies, adaptive reuse examples, and sample ordinance provisions and guidelines.

```
Lead Division –Community Planning

2023 Time Frame – First quarter of year (continuation of project from 2021)

Staff Resources – Limited

Communications – Level II

Scoping Meetings Needed – Yes (completed in 2022)
```

#### **Town Tours and Village Walks**

Continue Town Tour and Village Walks program, with approximately ten events.

6

```
Lead Division – Community Planning

2023 Time Frame – First three quarters of year

Staff Resources – Moderate

Communications –Level II

Scoping Meetings Needed – No
```

#### **Leadership Luncheon**

Conduct annual training and technical assistance to municipal historic commissions with training specific to the commission chairs.

Lead Division: Community Planning

2023 Time Frame: First quarter of year

Staff Resources: Limited
Communications: Level I

Scoping Meetings Needed: No

#### **Heritage Tourism Study**

Work with a consultant on a tourism, education, and interpretation study of the county's historic sites and facilities. This study will provide specific action steps to increase the capacity and public visitation to historic and cultural sites and areas.

Lead Division: Community Planning

2023 Time Frame: Full year (Continuation of project from 2022)

Staff Resources: Limited
Communications: Level I

Scoping Meetings Needed: Yes (completed in 2022)

#### **Village Preservation Guide**

Complete a guide to the county's villages that identifies existing historic villages, analyzes zoning codes for village preservation consistency, and recommends municipal village preservation techniques.

Lead Division: Administration

Supporting Division – Design and Technology

2023 Time Frame: First half of the year (continuation of project from 2022)

Staff Resources: Moderate

Communications: Level I

Scoping Meetings Needed: Yes (completed in 2022)

#### **Live Goal**

#### **County Workforce Housing Implementation**

Support implementation of county workforce housing initiative, working with the Commissioners' office and CCEDC.

7

Lead Division - Community Planning

2023 Time Frame – Full year (continuation of project from 2022)

Staff Resources – Moderate

Communications –Level I

Scoping Meetings Needed - Yes

#### **Housing Summit**

Convene a housing summit to advocate for A+ Homes, focusing on municipalities and developers.

```
Lead Division – Community Planning

2023 Time Frame – Second half of year

Staff Resources – Limited

Communications –Level II

Scoping Meetings Needed - Yes
```

#### **Adaptable Housing Guide**

Prepare a planning guide that addresses evolving market forces, changing demographics, buyer and renter preference, and environmental conditions. This guide will assist the county and its municipalities to better adapt to future changes. The project will include a needs assessment that calculates and analyzes: housing supply, housing gap, demographics, housing tenure, and housing trends.

```
Lead Division – Community Planning

2023 Time Frame – Full year (continuation of project from 2022)

Staff Resources – Moderate

Communications – Level I

Scoping Meeting Needed – Yes
```

#### **Accessible Housing Locations Guide**

Prepare a map and planning guide that identifies growth area locations for new housing that has good access to services and amenities. This guide will include municipal approaches and strategies to encourage housing in these areas.

```
Lead Division – Community Planning

2023 Time Frame – Last half of the year (will continue in 2024)

Staff Resources – Limited

Communications –Level I

Scoping Meetings Needed – Yes
```

#### **Chester County Housing Report**

Prepare annual housing report on Chester County housing sales and construction prices, total units built, and types.

8

```
Lead Division – Community Planning
2023 Time Frame – First half of year
Staff Resources – Limited
Communications –Level I
Scoping Meetings Needed - No
```

#### **Prosper Goal**

#### **Urban Centers Forum**

Coordinate annual Urban Centers Forum with support from the Department of Community Development.

```
Lead Division – Community Planning

2023 Time Frame – Second half of year

Staff Resources – Limited

Communications – Level II

Scoping Meetings Needed - Yes
```

#### **County Economy Website Area**

Prepare an annual update of data about the county's economy, working with CCEDC, putting the data into a website format.

```
Lead Division – Community Planning
2023 Time Frame – Last half of year
Staff Resources – Moderate
Communications – Level I
Scoping Meetings Needed – Yes
```

#### **Non-Residential Construction Report**

Prepare annual report on non-residential construction in the county.

```
Lead Division – Community Planning

2023 Time Frame – First quarter of year

Staff Resources – Limited

Communications – Level I

Scoping Meetings Needed - No
```

#### **Farm Product Guide**

Update annual guide to farm products in Chester County, which is targeted at consumers.

9

```
Lead Division – Agricultural Development

2023 Time Frame – First half of year

Staff Resources – Moderate

Communications – Level II

Scoping Meetings Needed - No
```

#### **Municipal Outreach on Agriculture**

Follow-up on agricultural economic development study with targeted outreach to municipalities on agricultural issues, including an ag-focused flyer for new officials, ag information sheets, an analysis of current municipal agricultural regulations, development of an agricultural definition, and ag marketing materials.

```
Lead Division – Agricultural Development

Supporting Divisions – Design and Technology, Administration

2023 Time Frame – Full year (continuation of project from 2021 and 2022 and continuing in 2024)

Staff Resources – Moderate

Communications – Level II

Scoping Meetings Needed - Yes
```

#### **Board and Commissioner Tours of Farms**

Conduct tours of various types of farms around Chester County with boards whose work impacts the agricultural industry. Also, conduct county commissioner tour. These tours would highlight current agricultural issues and concerns.

```
Lead Division – Agricultural Development

2023 Time Frame – Full year

Staff Resources – Limited

Communications – Level I

Scoping Meetings Needed - No
```

#### **Agricultural Awards Program**

Manage the Farmer of the Year and Distinguished Service awards program.

```
Lead Division – Agricultural Development

2023 Time Frame – Second and Third quarters of the year.

Staff Resources – Limited

Communications – Level I

Scoping Meetings Needed - No
```

#### **Farm Tales Library Series**

Hold quarterly library event about agriculture for K-5<sup>th</sup> grade students.

```
Lead Division – Agricultural Development

2023 Time Frame – Full year

Staff Resources – Limited

Communications – Level I

Scoping Meetings Needed - No
```

#### **Ag Producer Annual Meeting**

Participate in annual ag producer meeting with the Conservation District to provide agricultural community with updates on the ag economic development plan.

```
Lead Division – Agricultural Development

2023 Time Frame – First and Fourth quarters of the year.

Staff Resources – Limited

Communications – Level I

Scoping Meetings Needed - Yes
```

#### **Farm Suitability Tool for Municipalities**

Develop an online tool for municipalities and potential ag businesses that identifies locational characteristics of different types of agriculture and maps different types of ag businesses in the county. This tool could be used to pinpoint the best locations for new or expanded agricultural operations in the county.

```
Lead Division – Agricultural Development

Supporting Divisions – Design and Technology, Administration (continuing in 2024)

2023 Time Frame – Full year

Staff Resources – Moderate

Communications – Level I

Scoping Meetings Needed - Yes
```

#### **Advancing Sustainability Reporting within the Agricultural Sector**

Assemble a steering committee/focus group of agricultural sector representatives, including from mushroom farms, to identify needs for sustainability reporting and enhancing sustainable practices for increasing product marketability and competitiveness.

```
Lead Division – Sustainability

Supporting Division – Agricultural Development

2023 Time Frame – Last three quarters of the year

Staff Resources – Low

Communications – Level I

Scoping Meetings Needed – Yes
```

#### Connect Goal

#### Public Transportation Plan Update, Phase Two

Continue phase two of the public transportation plan, which will update the current plan to reflect *Landscapes3* and the vastly different public transportation environment.

```
Lead Division – Multimodal Transportation Planning

2023 Time Frame – Full year (continuation of project from 2021)

Funding: TCDI grant

Staff Resources – Moderate

Communications –Level III

Scoping Meetings Needed - Yes
```

#### **Non-Transportation Infrastructure Needs**

Refine interactive map of existing sewer service areas and use 537 Plans to show planned expansion areas. Note capacity and current usage where data exists. Map areas currently served by public water service. Investigate the existence of public water future extension area data. Collaborate with WRA and Health.

```
Lead Division – Sustainability

2023 Time Frame – First half of year (continuation of project from 2021)

Staff Resources – Low

Communications – Level I

Scoping Meetings Needed – Yes (Completed in 2022)
```

#### **Transportation Summit**

Coordinate a transportation summit.

```
Lead Division – Multimodal Transportation Planning
2023 Time Frame – Third quarter of year
Staff Resources – Limited
Communications – Level II
Scoping Meeting Needed - Yes
```

#### **Countywide Trails Master Plan**

Continue to map the network of existing trails in the county, analyze which trail gaps could be the most impactful to fill, and propose an overall trail network for the county, including both Circuit trails and local trails.

```
Lead Division – Multimodal Transportation Planning

2023 Time Frame – Full year (continuation of project from 2022)

Funding: DCNR grant

Staff Resources – Significant

Communications – Level III

Scoping Meetings Needed – Yes (held in 2022)
```

#### **Transportation Improvement Inventory**

Conduct biannual update of Transportation Improvement Inventory list.

```
Lead Division – Multimodal Transportation Planning
2023 Time Frame – First half of year
Staff Resources – Moderate
Communications – Level I
Scoping Meetings Needed - Yes
```

#### **Transportation Priority Projects**

Prepare a new Transportation Priority Projects list.

```
Lead Division – Multimodal Transportation Planning
2023 Time Frame – Second and third quarters of year
Staff Resources – Limited
Communications – Level I
Scoping Meetings Needed - No
```

#### **Transportation Outreach in Rural & Agricultural Communities**

Work with the rural and agricultural communities and municipalities to create a better understanding of the issues they are facing with respect to roadway design and maintenance and open better lines of communication between those communities, Chester County, and PennDOT.

```
Lead Division – Multimodal Transportation Planning
Supporting Division – Agricultural Development
2023 Time Frame – Full year
Staff Resources – Limited
Communications – Level I
Scoping Meetings Needed – Yes
```

#### **DVRPC Safety Program**

Conduct outreach, provide support, and develop county recommendations for DVRPC's Regional Vision Zero 2050 Action Program, while helping to develop Chester County recommendations.

```
Lead Division – Multimodal Transportation Planning
2023 Time Frame – Full year (continuing in 2024)
Staff Resources – Limited
Communications – Level I
Scoping Meetings Needed - No
```

#### **Landscapes Vision and Map**

#### **Assessment of Progress on Landscapes 3 Implementation**

Assess the progress on *Landscapes3* implementation after five years, determine need for amendments, produce report on progress, and share results with partners and the public.

```
Lead Division – Administration

Supporting Division – Multimodal Transportation Planning

2023 Time Frame – Second half of year

Staff Resources – Moderate

Communications – Level II

Scoping Meetings Needed - Yes
```

#### **Landscapes3 Annual Progress Report**

Produce annual progress report that tracks the metrics in *Landscapes3* while also highlighting implementation successes during the year.

```
Lead Division – Multimodal Transportation Planning

Supporting Divisions – Administration and Office and Communications

2023 Time Frame – First half of year

Staff Resources – Limited

Communications – Level III

Scoping Meetings Needed – No
```

#### **Rural Landscapes Design Guide**

Complete a Rural Landscapes Design Guide, following the format of the other design guides.

```
Lead Division – Design and Technology

2023 Time Frame – Full year

Staff Resources – Moderate

Communications – Level I

Scoping Meetings Needed - Yes
```

#### **Inventory and Assessment of Design Standards in Growth Area Landscapes**

Inventory and assess designs standards found in zoning ordinances for municipalities in *Landscapes3* Growth Areas.

```
Lead Division – Design & Technology

2023 Time Frame – Last quarter of year (continuing in 2024)

Staff Resources – Moderate

Communications – Level I

Scoping Meetings Needed – Yes
```

#### **Municipal Officials Education Outreach**

This would be a general update of the website combined with marketing pieces aimed at municipal officials involved in planning projects. This effort would help these officials understand the planning process and the best ways to acquire more detailed information when needed.

```
Lead Division – Community Planning

Supporting Division - Administration

2023 Time Frame – Full year (will continue in 2024)

Staff Resources – Moderate

Communications – Level I

Scoping Meetings Needed – Yes
```

#### **Kennett Township Subdivision and Land Development Ordinance**

Prepare an updated subdivision ordinance for Kennett Township that synchronizes with their new zoning ordinance.

```
Lead Division – Community Planning

2023 Time Frame – Full year (will continue in 2024)

Staff Resources – Moderate

Communications – Level I

Scoping Meetings Needed - Yes
```

#### **Oxford Region Comprehensive Plan**

Prepare an updated comprehensive plan for the Oxford region, which includes Oxford Borough, Lower Oxford Township, Upper Oxford Township, East Nottingham Township, West Nottingham Township, and Elk Township.

```
Lead Division – Community Planning

2023 Time Frame – Full year (will continue in 2024)

Staff Resources – Moderate

Communications – Level I

Scoping Meetings Needed - Yes
```

#### **Oxford Comprehensive Plan**

Finalize a new, implementable comprehensive plan for Oxford Borough.

```
Lead Division – Community Planning

2023 Time Frame – First quarter (continuation of project from 2021)

Staff Resources – Moderate

Communications – Level I

Scoping Meetings Needed – Yes (completed in 2022)
```

#### **East Caln Comprehensive Plan**

Prepare a new, implementable comprehensive plan for East Caln Township.

```
Lead Division – Community Planning

2023 Time Frame – Full year (will continue in 2024)

Staff Resources – Moderate

Communications – Level I

Scoping Meetings Needed – Yes (completed in 2022)
```

#### **East Vincent Zoning Ordinance Update**

Prepare an updated zoning ordinance for East Vincent Township.

```
Lead Division – Community Planning

2023 Time Frame – Full year (will continue in 2024)

Staff Resources – Moderate

Communications – Level I

Scoping Meetings Needed – Yes (completed in 2022)
```

#### **East Bradford Zoning Ordinance Update**

```
Prepare an updated zoning ordinance for East Bradford Township.
```

Lead Division - Community Planning

2023 Time Frame – Full year (continuation of project from 2022)

Staff Resources – Moderate

Communications - Level I

Scoping Meetings Needed – Yes (completed in 2022)

#### **West Grove Zoning Ordinance Update**

Prepare an updated zoning ordinance for West Grove Borough.

Lead Division - Community Planning

2023 Time Frame – Full year (will continue in 2024)

Staff Resources – Moderate

Communications - Level I

Scoping Meetings Needed - Yes

#### **West Sadsbury Comprehensive Plan Update**

Prepare an updated comprehensive plan for West Sadsbury Township.

Lead Division - Community Planning

2023 Time Frame – Full year (will continue in 2024)

Staff Resources - Moderate

Communications – Level I

Scoping Meetings Needed - Yes

#### **Major Ongoing Planning Activities**

The following planning activities are very important elements of the department's work program and recur constantly throughout the year. These activities typically need limited, but recurring, support from production and communications.

Review and Support Letters for Subdivisions, Land Developments, Ordinances, Plans, Developments, Grant Applications, and Sewage Facilities

**Vision Partnership Program Cash Grant Monitoring** 

**Pipeline Information Center** 

**Demographic and Economic Development Data Updates** 

<u>Coordination with and Outreach to Municipal, Transportation, Conservancy, Natural Resource, Housing, Agricultural, Economic Development, Energy, and Historic Preservation Partners, as well as the General Public</u>

### <u>Geographical Information Systems Updates for Transportation, Historic Resources, Demographics, Land Use, and Other Topics</u>

<u>Administration of Planning Commission, Agricultural Development Council, and</u>
<u>Environmental and Energy Advisory Board</u>

Final Draft: December 1, 2022

17



### **2023 Communications Plan**

### **Table of Contents**

General Communications	1
Identified Audiences	1
Communicating with Audiences	2
New Initiatives for 2023	3
General Ongoing Initiatives	3
Communications for Landscapes3 Goals	4
Preserve Goal	4
Protect Goal	6
Appreciate Goal	8
Live Goal	11
Prosper Goal	13
Connect Goal	15
Landscapes Map and Vision Goal	17
Project Communications	19
Process for Communicating Work Program Projects	19
Communications Checklist for Planners	20
Appendices	21
Appendix 1: 2022 Completed Communications Tasks	21
Appendix 2: Communications Tools	23
Annendix 3: Communications and Productions Levels	23

The Chester County Planning Commission's 2022 work program and communications efforts are focused on implementing *Landscapes3*. The communications plan is divided into three broad areas: general communications, communication by *Landscapes3* goal, and communication procedures for projects and events.

### **General Communications**

### **Identified Audiences**

There are four broad audiences for the planning commission's work. Although interaction with each of them is different, there is still often an overlap.

- Municipal-Level Planning and Development
  - Municipal officials (BOS, BC, PC, other MCD boards and staff)
  - Multimunicipal planning regions
  - Municipal service providers (engineers, attorneys)
  - Planning professionals (private sector planning firms, DVRPC, APA PA, APA, other county Planning Commissions)
  - o Developers/247 applicants
  - Municipal organizations (CCATO, consortiums)
- Project Implementers of County Planning Goals
  - PennDOT, TMAs (TMACC and GVFTMA)
  - Transit Service Providers (SEPTA, PART, Rover)
  - Conservancies, Land Trusts, and Watershed Groups
  - County Departments
  - Utility Providers
  - Other State and Federal Agencies
- Funders and Policymakers for Planning Goals/Projects
  - Commissioners
  - State Representatives and Senate leaders
  - o DVRPC
  - State Agencies
- Groups Affected by Planning and Development Implementation
  - County residents
  - County businesses and their associations (chambers, CCEDC)
  - Major Employers
  - Restaurants
  - Cultural Institutions
  - o Farmers
  - Ag service providers and related industries
  - Advocacy groups (CC2020, SAVE, Bike Coalitions, Circuit Coalition)
  - School districts
  - Real estate agents
  - Developers
  - Planning educators (universities/programs)
  - Media (newspapers, online, etc.)

### Interaction with Identified Audiences

The type of interaction with each of the identified broad audiences varies because of their role.

### Municipal Level Planning and Development

Why might municipalities listen to CCPC's messages? Generally, those working at the local municipal level are looking for clear guidance for their issues. At other times, they want to receive county funding.

- All land use planning and development is controlled at this level
- Municipal cooperation is critical to implement Landscapes3, particularly land use, but also other elements.
- Municipal officials change often, must respond to constituent demands, have limited time, and may have priorities other than planning.
- CCPC's role with municipalities is advising officials to implement planning that is consistent with Landscapes3.
- CCPC provides planning consulting services and technical advisory documents to encourage efficient and mindful planning at the municipal level.

### **Project Implementers of County Planning Goals**

Why might implementers of projects listen to CCPC's messages? The county has a direct role in deciding whether a project will move forward. The county commissioners are often involved in the decision-making process.

- In addition to municipalities, there are many other stakeholders who directly implement county and/or Landscapes3 policies and goals.
- These implementing stakeholders typically focus on one aspect of planning implementation (e.g., transportation or open space).
- Often, CCPC or the county advocates for funds or implements the project. In other cases, the county
  coordinates with the implementing agency to make sure the project is done well and is consistent with
  Landscapes3.

### Funders and Policymakers for Planning Goals/Projects

Why might funders and policymakers listen to CCPC's messages? They are most likely to listen when problems and solutions are clearly defined.

- The funders and policymakers of planning goals/projects often have many competing demands for funding and attention.
- Planning is often a forgotten or underplayed element of funding and policy decisions.
- Many "hot" topics relate back to planning in one way or another.

### Groups Affected by Planning and Development Implementation

When might the public listen to CCPC's messages? When they believe their voice can make a difference, are directly impacted by issues in the built environment, or are seeking general information.

- The public and groups affected by planning generally do not pay attention to planning issues unless they are directly affected, perhaps by traffic congestion or unwanted neighboring development.
- Many members of the public have specific issues that excite them (e.g., bicycling, preservation, or natural resource protection).

### **New Initiatives for 2023**

Action	Audience	Staff	Status
Enhance the municipal/VPP section of the website	Municipalities	CPD	In progress
with project examples.	Public	Oakley	
Increase reach on social media by engaging with	Public	Steinman	Ongoing
audience and partner pages more and trying new	Partners	Oakley	
techniques for sharing information (i.e., stories)	Municipalities		

### **General Ongoing Initiatives**

Action	Audience	Staff	Status
Present at CCATO conferences	Municipalities	Management	Spring and Fall
Meet with CCATO Board discuss topics of interest.		O'Leary	First Quarter
Participate in key partner events (i.e., attend, present, interactive booths, etc.)	Municipalities Partners Public	All Staff	Ongoing (maintain list)
Attend or present at PSATS conference to better understand issues and hot topics for local officials.	Partners Municipalities	O'Leary	
Attend and present at Chester County Manager's Annual Consortium meeting.	Partners Municipalities	O'Leary	
Attend and present at Chester County Secretary's Meetings.	Partners	Management	
Present new information at engineering association's continuing education seminars.	Partners	Management	
Present new information at Bar's continuing education seminars.	Partners	Management	
Send welcome letter and packet to all newly elected officials, planning commission members and municipal managers.	Municipalities	O'Leary Shields	First Quarter
Maintain and drive people to our websites.	Municipalities Partners Public	Oakley Steinman	Ongoing
Have planners share important CCPC announcements at meetings.	Municipalities Partners	All	Ongoing
Post to social media about projects, activities, news, events, funding opportunities, and planning stories.	Municipalities Partners Public	Steinman Oakley	Ongoing Daily
Send monthly eNewsletter	Municipalities Partners Public	O'Leary Steinman Oakley	Ongoing Monthly
Email municipal managers with CCPC updates	Municipalities	O'Leary Steinman	Biannually
Push out grant opportunities	Municipalities Partners	All	Ongoing
Send monthly email to commissioners on current CCPC activity.	Commissioners	O'Leary	Ongoing Monthly

Provide articles and other content for newsletters and outreach efforts to other county departments and implementation partners.	Partners Municipalities Public	Steinman	Ongoing (maintain list)
Aid in other county departments' planning related studies and integrate their projects and plans into CCPC work program.	Partners	O'Leary	Ongoing (maintain list))

### **Communications for Landscapes 3 Goals**

### **Preserve Goal**

Advance the protection and stewardship of open space, farmland, and natural and cultural features to realize economic, ecological, and quality of life benefits.

### **Purpose**

Preserving our farmlands, natural areas, and cultural resources is fundamental to protecting the county's quality of life, enhancing its economy, and maintaining the character that residents and visitors so highly value. Permanently protected lands limit development pressure on critical resources and often provide for public access offering people of all ages a place to connect to streams, woodlands, and wildlife. Preserving farmlands protects and strengthens the agriculture industry, providing food security and a connection to our agricultural heritage.

### **Communications Background**

The following background information provides a framework for communications actions.

### What do we want to accomplish under the Preserve Goal?

- Protect more open space in Chester County, particularly prime farmland, sensitive natural areas, connected open space, viewsheds, and recreational land.

### What do we want municipalities and other partners to do?

- Incorporate open space preservation as a priority in their planning documents.
- Adopt ordinances that protect open space, including TDRs, cluster ordinances, and true agricultural zoning.
- Purchase open space or conservation easements.
- Update municipal plans for protecting open space to generate buy-in for current preservation initiatives
- Leverage county and state funding by helping to fund open space acquisition or easements
- Conduct public outreach on open space

### What messages should we share that might help convince municipalities to do these actions?

- Open space preservation helps communities maintain their existing character and reduce suburban sprawl.
- Open space has many economic benefits and, because preserved open space does not generate new homes and school-aged children, it has a positive fiscal impact on local schools and municipalities.
- Open space land does not create negative impacts, such as new traffic or stormwater runoff from new impervious coverage.
- Protecting open space provides a haven for wildlife and allows for natural systems to thrive.

- There are ways open space can be implemented by the private sector (HOA open space, fee in lieu, etc.) if ordinances effectively require it.
- Overwhelmingly residents support open space preservation, and the benefit of preserved open space is the reason many people choose to live here.
- Referenda for funding open space rarely fail (provide data).
- Open space funds can be used for maintaining land preserved with those funds.

### Why aren't municipalities and other partners always implementing the Preserve goal?

- They do not want to raise taxes or reduce potential tax base.
- They do not want land they have to maintain.
- They believe open space preservation impedes property rights.
- Not understanding the need/benefits of open space.
- Lack of resources: staff, funding,
- No sense of urgency

### Who are the key partners for the Preserve goal?

- Municipalities
- Land Trusts
- State agencies
  - o PA Department of Community and Economic Development
  - o PA Department of Conservation and Natural Resources
  - o Department of Agriculture, Agricultural Land Preservation Board
- Chester County Parks and Preservation
  - o Chester County Agricultural Land Preservation Board
  - Chester County Parks Board
- Chester County Agricultural Development Council
- School districts
- Environmental groups
- Farmers
- Major employers
- Historic commissions and organizations
- Public

### **Action Items**

Action	Audience	Due	Staff	Tools	Status
Conduct municipal outreach on open space	Municipalities Partners	1 <sup>st</sup> Half	Sustainability	Meetings Flyers Custom emails	From 2022
Push out POST	Partners	1 <sup>st</sup> Quarter	Michael Steinman	Website Social Media eNewsletter	Annually
Promote Open Space Summit (before and after)	Municipalities Partners Public	Spring	Griffith Steinman Oakley	Website Social Media eNewsletter Custom emails	Annually

### **Protect Goal**

Protect and restore critical natural resources to ensure a resilient environment that supports healthy communities.

### **Purpose**

The county's natural environment is integral to the high quality of life enjoyed by residents and visitors and serves as a foundation for our vibrant economy. Protecting woodlands, streams, wetlands, riparian buffers, groundwater, floodplains, soils, and wildlife habitat provides significant and wide-ranging benefits.

### **Communications Background**

The following background information provides a framework for communications actions.

### What do we want to accomplish under the Protect goal?

- Expand and restore natural areas.
- Provide adequate and ongoing protection of natural resources through policy planning and regulatory controls.
- Engage in open discussion and involvement between municipalities, CCPC, and other partner agencies to address inquiries, questions, and concerns regarding barriers to protecting natural resources.
- Raise citizen awareness on the benefits and importance of natural resource protection.
- Expand the focus of natural resource protection to other related topics such as addressing climate change or providing more equitable access to protected spaces.

### What do we want municipalities and other partners to do?

- Directly protect, expand, and improve natural areas through streambank stabilization, riparian buffer restoration, reforestation, wetland creation, and other projects.
- Consider the adoption of policy plans and regulatory ordinances which protect natural resources.
- Strengthen relationships with partner agencies to raise awareness and share information on the importance of protecting the environment with all audiences of municipalities (for example, residents, businesses, students, and municipal officials among others).
- Seek and share feedback regarding potential barriers to protecting the environment.
- Engage in intermittent status updates on natural resources with partner agencies.
  - Are there specific properties or natural resources of concern in the municipality?
  - o Are there areas of municipal ordinances that need to be updated or addressed?
  - Have residents or developers shared concerns with building in the municipality in relation to current protection policies?

### What messages should we share that might help convince municipalities to do these actions?

- Potential updates and policy changes can happen incrementally these updates do not need to be implemented all at once or to the strictest standards possible.
- Residents typically support natural resource protection, and access to vibrant natural resources is the reason many people choose to live here.
- Protecting natural resources provides compound benefits. For instance, protecting riparian buffers may provide additional protection to wetlands or floodplain areas.

### Why aren't municipalities and other partners always implementing the Protect goal?

- Lack of resources: staffing, funding, expertise, and knowledge.
- Concern of public opposition or concern for not complying with complex laws such as ACRE.

- Concerns of over regulation, or not fully understanding that regulations can be balanced to provide protection but not be overly limiting.

### Who are the key partners for the Protect Goal?

- Municipalities
- Municipal Environmental Advisory Councils
- Land Trusts
- Other planning professionals
- Environmental advocacy groups
- Residents
- Watershed groups

### **Action Items**

Action	Audience	Due	Staff	Tools	Status
Solar Ordinance Inventory and Outreach	Municipalities	4 <sup>th</sup> Quarter	Sustainability D&T Steinman	Meetings Social Media eTools eNewsletter Custom Emails	From 2022
Promote Sustainability Conference (Protect Event)	Municipalities Partners Elected Officials	1 <sup>st</sup> Quarter Promotion; April Event	Sustainability Admin Steinman	Website Social Media eNewsletter Custom Emails Press Release Partner Toolkit	Annual Protect Event
Sustainable Practices for HOAs	HOAs Municipalities	4 <sup>th</sup> Quarter	Sustainability	Meetings eNewsletter Partner Toolkit	Start in 1 <sup>st</sup> Quarter
Woodland Conservation and Preservation	Municipalities	3 <sup>rd</sup> Quarter	Sustainability Admin	Website Flyers Custom Emails eNewsletter Social Media Meetings	From 2022
Promote Keep PA Chester County Beautiful	Public	4 <sup>th</sup> Quarter	Sustainability Oakley Steinman	Social Media Website eNewsletter	In Progress (Sep 2022)

### **Appreciate Goal**

Preserve the historic resources and landscapes that define our cultural heritage to inspire the future through tangible connections to our shared past.

### **Purpose**

As one of the founding counties in the nation, Chester County benefits from an abundance of historic homes, barns, mills, bridges, and other notable features and events that have retained original settlement patterns and connections to the stories of our history. These historic features and their surroundings provide a unique sense of place and positively impact our economy and environment through reuse of infrastructure, heritage tourism, and improved property values.

### **Communications Background**

The following background information provides a framework for communications actions.

### What do we want to accomplish under the Appreciate goal?

- Protection and invest in historically significant structures and their environs to ensure they are used productively into the future.
- Develop programming that increases the understanding and value placed upon historic structures and their environs.
- Increase the capacity (staff and funding) of historically significant museums and sites so the public can experience them in a predictable and enjoyable manner.
- Advance 250<sup>th</sup> planning with Brandywine Battlefield and the BBTF/partners as the central focus and lead.
- Promote the heritage economy including historic resources, open space resources (aka environs for historic resources), and agritourism.
- Provide the message that historic resources are an inherent, although often unrecognized, part of community character, and once they are gone, they cannot be replaced.

### What do we want municipalities and other partners to do?

- Implement programs to increase public support for historic resources and their environs.
- Create and support Historic Commissions and/or Historic Review Boards to promote the public value and physical protection and adaptive reuse of historic resources.
- Continue to Identify historically significant structures and environs.
- Enact demolition, rehabilitation, and new construction standards to ensure the preservation of historically significant resources and their environs.
- Coordinate historic resource promotion and appreciation with adjacent municipalities/regional planning.
- Coordinate impacts of economic development, recreation, and public infrastructure planning with historic resources preservation.
- Preserve and rehabilitate municipally owned historic properties.
- Consider preserving and owning key historic resources in their community.

### What messages should we share that might help convince municipalities to do these actions?

- The preservation and investment in historic resources, streetscapes and landscapes are the most important ways that municipalities preserve their unique qualities and differentiate themselves from one another. They provide an inherent sense of place.
- Historic resources are a record of their time and show the evolution of a place. Once they are removed there is no way to recreate the effect of their presence and the sense of place they create.

- There is potential for increased local heritage related economic activity and development for small businesses (e.g., shops, pubs, restaurants, and agritourism) and through using incentives (e.g., Federal and State historic tax credits for historic preservation and adaptive reuse).

### Why aren't municipalities and other partners always implementing the Appreciate goal?

- Lack of resources: staffing, funding, coordinated planning.
- Reluctance to regulate property owners (e.g., private property rights issues).
- Lack of adequate (willing and/or knowledgeable) volunteers for Historic Commissions/HARBS.
- Historic preservation is viewed as a burden/afterthought/headache and not as a core benefit. Doesn't
  rise to level of importance as other local planning topics. People take for granted that historic resources
  will be there forever/preserved without help.

### Who are the key partners for the Appreciate goal?

- Chester County Conference and Visitors Borough
- Chester County Historic Preservation Network
- Municipal Historic Commissions
- Historic Sites
- Brandywine Battlefield Task Force
- Chester County History Center
- Municipalities
- Pennsylvania History and Museum Commission
- Iron and Steel Coalition
- Oxford Region Historic Preservation Network
- Heritage Centers
- Chester County Parks and Preservation
- Chester County Archives
- Chester County Department of Community Development
- Chester County Economic Development Corporation
- Pennsylvania Department of Transportation
- Mason-Dixon Planning Group
- Developers
- Businesses

### **Action Items**

Action	Audience	Due	Staff	Tools	Status
Brandywine Battlefield Phase 3	Partners	3 <sup>rd</sup> Quarter	Speirs	Website	Continued
	Public		Oakley	Social Media	from 2021
			Steinman	eNewsletter	
Promote Adaptive Reuse	Municipalities	1 <sup>st</sup> Quarter	Gallant	Website	Continued
Design Guide	Public		Oakley	Social Media	from 2021
			Steinman	eNewsletter	
				Emails	

Support 250 <sup>th</sup> Anniversary Celebration	Municipalities Partners Public	Ongoing	Comm O'Leary DeMatteo Steinman Oakley	Video Social Media eNewsletter Emails	Ongoing
Promote Town Tours	Public Partners	Summer	DeMatteo Steinman Oakley	Website Social Media eNewsletter Events Calendar	Annually
Heritage Tourism Study	Public Municipalities Partners	4 <sup>th</sup> Quarter	O'Leary DeMatteo Steinman Oakley	Meetings	
Promote Village Preservation Guide	Municipalities	4 <sup>th</sup> Quarter	Administration D&T Steinman Oakley	Website Social Media eNewsletter	From 2022

### **Live Goal**

Nurture diverse and well-rounded communities with a balance of residential opportunities and convenient access to community facilities, services, and amenities.

### **Purpose**

Our neighborhoods, including homes, schools, libraries, community services, and parks, provide the foundation for public and individual health and significantly influence economic opportunity and social resiliency. Strong neighborhoods with a diversity of housing options that are affordable across all incomes are a cornerstone for community well-being. Other cornerstones are adequate emergency services, accessible community facilities, and supportive services that evolve to address the needs of all community members.

### **Communications Background**

The following background information provides a framework for communications actions.

### What do we want to accomplish under the Live goal?

- Provide accessibility, walkability, educational opportunities, and a sense of community.
- Provide increased diversity of new housing and an expanded supply of affordable housing.
- Ensure Chester County residents and businesses continue to have access to appropriate community facilities and are served by adequate emergency services.

### What do we want municipalities and other partners to do?

- Adopt zoning that provides incentives for affordable housing.
- Use municipally owned land for affordable housing developments.
- Encourage development around amenities such as public transportation (transit-oriented development).
- Encourage mixed use development, especially renovation of obsolete commercial and office facilities into mixed use centers with housing.
- Reduce zoning and processing hurdles that are adding overly burdensome costs to new residential construction.
- Change zoning to allow a broader variety and denser housing types (such as accessory dwelling units, twins, duplexes, triplexes, quadraplexes, and small multiplexes) in appropriate areas.

### What messages should we share that might help convince municipalities to do these actions?

- Housing options are essential to allow people to live in the communities they work and serve. Affordability is a growing issue and employers are struggling to attract employees due to high housing costs.
- As municipalities continue to experience extreme weather events at a greater frequency, greater cooperation and coordination of emergency services is essential.
- Access to parks and recreational opportunities offer residents opportunities for both mental and physical engagement in their communities as well as promotion of healthier lifestyles.
- Population is growing and demographics are changing (increasing one and two person households, aging population) that will cause a shift in the needed housing types.
- Infill development helps to preserve open space.
- Developing near transportation helps to keep traffic lower.
- Chester County historically had many of these diverse housing styles.

### Why aren't municipalities and other partners always implementing the Live goal?

- Lack of resources: funding, staff, knowledge
- Community push back
- Politics

- Residents feel they cannot express concern/feedback.
- There is a sense of futility and inability to fight market conditions.

### Who are the key partners for the Live goal?

- Other county departments
- American Association of Retired Persons (AARP)
- Housing Choices Committee
- Housing Authority of Chester County
- Developers
- Municipalities
- Major Employers
- Economic Development Council
- Department of Community Development
- Housing Authority
- Housing advocacy groups
- Homebuilders' associations
- Chester County Association of Township Officials (CCATO)
- Non-profits
- Labor organizations
- Emergency service providers
- Food banks
- Land trusts
- School Districts

### **Action Items**

Action	Audience	Due	Staff	Tools	Status
Promote County Workforce	Municipalities	4 <sup>th</sup> Quarter	O'Leary	TBD	From 2022
Housing Initiative	Partners		Deguffroy	Website	
	Developers		Horwitz	Partners Toolkit	
	Employers		Patriarca		
	Public		Steinman		
			Oakley		
Promote Residential Report	Municipalities	2 <sup>nd</sup>	Horwitz	Website	Annually
	Partners	Quarter	Oakley	Social Media	
	Public		Steinman	eNewsletter	
Promote Housing Summit	Municipalities	Fall	Horwitz	Website	Annually
(before and after)	Developers		Patriarca	Social Media	
	Partners		Steinman	eNewsletter	
	Public		Oakley	Events Calendar	
				Partner Toolkit	
Promote Accessible Housing	Municipalities	3 <sup>rd</sup> or 4 <sup>th</sup>	Horwitz	Website	
Locations Guide	Partners	Quarter	Patriarca	Social Media	
	Public		Steinman	eNewsletter	
			Oakley		
Promote Adaptable Housing	Municipalities	3 <sup>rd</sup> or 4 <sup>th</sup>	Horwitz	Website	
Guide	Partners	Quarter	Patriarca	Social Media	
	Public		Steinman	eNewsletter	
			Oakley		

### **Prosper Goal**

Grow our economic strength through developing and sustaining a skilled workforce, adaptable work areas, supportive infrastructure, a culture of innovation, and engaged communities.

### **Purpose**

Economic opportunity is an essential element of healthy communities, supporting the quality of place across our landscapes. A strong and diverse economy provides economic opportunity through job and business growth, and provides the financial resources for preserving open space, delivering quality education, and maintaining and enhancing infrastructure for the benefit of the entire community.

### **Communications Background**

The following background information provides a framework for communications actions.

### What do we want to accomplish under the Prosper goal?

- Grow the economy (increase businesses, lower unemployment, support new industries, workforce development, revitalize main street areas, etc.).
- Celebrate and support agriculture as a top economic driver in our region.

### What do we want municipalities and other partners to do?

- Work collaboratively and coordinate with each other, the County, and other partners.
- Understand available resources.
- Adopt nonresidential zoning that has flexible standards.
- Streamline development review processes.
- Support existing industries and businesses (and acknowledge "support industries")
- Plan for growth considering mixed-use, infill development, brownfield and greyfield redevelopment.
- Create business improvement districts (BIDs).
- Encourage BIDs and other Main Street organizations to provide community support and resources

### What messages should we share that might help convince municipalities to do these actions?

- CCPC, and other organizations, can help with funding, data, and information.
- Agriculture is a significant economic driver that can bring environmental benefits as well as agritainment and agritourism opportunities. (not just an attractive, temporary land use waiting for real development)
- Chester County has numerous existing and growing industries unique to the county.
- Importance/protection of industrial zoning

### Why aren't municipalities and other partners always implementing the Prosper goal?

- Lack of resources: staffing, funding, knowledge
- Municipalities don't have a major role influencing the market outside of ensuring adequate provision of utilities and zoning.
- Consider growth to be a "bad" thing that will have negative impacts.
- Avoiding conflict with residents over agricultural industry (smell, noise, etc.)

### Who are the key partners for the Prosper goal?

- Chester County Economic Development Council
- Chester County Conference and Visitors Bureau
- Department of Community Development
- Chambers of Commerce
- Major employers
- Public transportation agencies
- Municipalities

- Developers
- Commissioners
- Agricultural organizations
- Farmers
- Ag service providers and related industries
- Chester County Association of Township Officials
- Restaurants and cultural institutions

### **Action Items**

Action	Audience	Due	Staff	Tools	Status
Promote Non-residential	Municipalities	1 <sup>st</sup> Quarter	Horwitz	Website	Annually
Construction Report	Public		Steinman	Social Media	
	Partners		Oakley	eNewsletter	
Promote County Economy	Municipalities	4 <sup>th</sup> Quarter	CPD	Website	
Data	Public		Oakley	Social Media	
	Partners		Steinman	eNewsletter	
Implement Ag Economic	Public	Spring	ADC	Website	Ongoing
Development Study	Municipalities		Steinman	Social Media	
	Partners		Oakley	eNewsletter	
Promote the Farm Guide	Public	Late Spring	Lane	Website	Annually
		or Early	Oakley	Social Media	
		Summer	Steinman	eNewsletter	
Municipal Outreach on	Municipalities	2024	ADC	Website	From 2021
Agriculture			Steinman		
			Oakley		
Promote Urban Centers	Municipalities	Fall	Myers	Website	Annually
Forum (before and after)	(Urban &		Steinman	Social Media	
	Suburban		Oakley	eNewsletter	
	Centers)			Events Calendar	
				Partner Toolkit	
Promote Ag Awards	Public	2 <sup>nd</sup> and 3 <sup>rd</sup>	Lane	Website	Annually
		Quarter	Oakley	Social Media	
			Steinman	eNewsletter	<u> </u>

### **Connect Goal**

Advance efficient, reliable, and innovative transportation, utility, and communications infrastructure systems that responsibly serve thriving and growing communities.

### **Purpose**

The infrastructure systems that connect and serve Chester County are an integral part of our past, present, and future, evolving to serve the needs of our community. These systems provide a stable foundation for economic growth and community safety.

### **Communications Background**

The following background information provides a framework for communications actions.

### What do we want to accomplish under the Connect goal?

- Develop multi-use trails and sidewalks to interconnect communities (accessible for everyone)
- Expand public transportation services to meet travel demand/needs
- Reduce congestion through roadway improvements (bottleneck points on highways, bridges, etc.)
- Promote safe, sustainable, and resilient energy and communications systems
- Guide development toward designated growth areas (water/sewage facilities and land use planning)

### What do we want municipalities and other partners to do?

- Participate in studies.
- Engage in the planning process.
- Build sidewalks and trails, and complete connections in the multi-modal trail network.
- Amend subdivision ordinances to require active transportation improvements.
- Pursue funding to advance projects and other initiatives.
- Share information with stakeholders and other community members to encourage feedback.
- Understand the importance of smart transportation, multimodal transportation, Complete Streets, and other important objectives.
- Enhance pipeline safety and connectivity.
- Implement greenhouse gas reduction strategies such as installation of energy savings measures at municipal facilities, updating or adopting alternate energy ordinances, participating in the regional LED streetlight procurement process, and installation of electric vehicle charging stations.
- Provide information to the public on sustainable and efficient energy practices and links to support resources such as home energy audits and weatherization programs.

### What messages should we share that might help convince municipalities to do these actions?

- Provide relevant and compelling data that educates as to why these actions are important and what impact they have
- Specific information for funding opportunities (reimbursement programs, match programs, etc.)
- Tutorial or summary to assist with the application processes which are complicated/always changing
- Success stories

### Why aren't municipalities and other partners always implementing the Connect goal?

- Lack of resources: staffing, funding, coordinated planning
- Unaware of opportunities or how to take advantage of them
- Negative feedback from community members on controversial topics
- Lack of understanding or political avoidance of the issues by municipal officials

### Who are the key partners for the Connect goal?

- Planning and Implementation Partners: SEPTA, PennDOT, DVRPC
- Transit Service Providers: SEPTA, PART, Rover, TMACC

- Transportation Demand Management and Advocacy Groups: GVF, TMACC, Bike Coalition, Bike Chesco, Circuit Coalition

### **Action Items**

Action	Audience	Due	Staff	Tools	Status
Promote Public Transportation Plan Update (Phase 2)	Partners Municipalities Public	4 <sup>th</sup> Quarter	MTP Oakley Steinman	Website Social Media eNewsletter	From 2021
Promote County-Wide Trail Master Plan	Partners Municipalities Public	4 <sup>th</sup> Quarter	MTP D&T Steinman Oakley	Website Social Media eNewsletter	From 2022
Promote Transportation Improvement Inventory (TII)	Municipalities	First Half	MTP Steinman Oakley	Website Custom Emails	Biannual
Promote Transportation Priority Projects (TPP)	Municipalities Public	2 <sup>nd</sup> and 3 <sup>rd</sup> Quarter	MTP Oakley Steinman	Website	Ongoing
Promote Transportation Event (before and after)	Partners Municipalities Public	Fall	Styche Steinman Oakley	Website Social Media eNewsletter Events Calendar Partner Toolkit	Annually
Conduct transportation outreach to rural and ag communities	Rural and Agricultural Municipalities	4 <sup>th</sup> Quarter	MTP ADC	Website eNewsletter	TBD
Promote DVRPC Safety Program	Municipalities	4 <sup>th</sup> Quarter	MTP Steinman	Social Media eNewsletters	TBD

### **Landscapes Vision and Map**

The vision for Chester County focuses on place, choice, and community.

### Purpose

To embrace places, enhance choices, and engage communities as we continue to balance preservation and growth in the county.

### **Communications Background**

The following background information provides a framework for communications actions.

### What do we want to accomplish under the Vision?

- Balance preservation and growth.
- Provide targeted education efforts, planning, technical assistance, programs, and services.
- Educate municipalities on what CCPC does and how we can provide assistance.
- Ask municipalities how we can help them to support the L3 Vision

### What do we want municipalities and other partners to do?

- Implement smart and effective planning principles that benefit our social, economic, and environmental health.
- Commit to the core principles that position the county and its municipalities for success: Resource Preservation, Revitalized Centers, Housing Diversity, Transportation Choices, Collaboration, and Resiliency.
- Adopt zoning that includes design and dimensional standards that create appropriate landscapes.
- Coordinate planning efforts with their neighbors.
- Promote development consistent with the Landscapes Map.
- Apply for the Vision Partnership Program.

### What messages should we share that might help convince municipalities to do these actions?

- Design matters to maintain and create sense of place. Continue to promote the design guides to municipalities (planning commissions, managers, commissioners), land planning and design consultants, and municipal attorneys
- Multi-municipal collaboration is critical.
- VPP offsets costs/is cost effective for municipalities
- Planning is an opportunity to address issues and enhance communities

### Why aren't municipalities and other partners always implementing the Landscapes Vision and Map?

- Not understanding the importance of maintaining and enhancing the characteristics of each landscape on the Landscape Map
- A misconception that the Landscapes Map limits growth
- Not understanding the distinctive planning principles and design elements of each landscape and/or not incorporating the principles and design elements within comprehensive plans or specific plans
- The Landscape Map overlays (Significant Historic Landscapes and Significant Natural Landscapes) are ignored when evaluating development plans
- Multi-municipal coordination is inconsistent or not happening with municipal long-range planning
- Not understanding the regional influences impacting the county (i.e., population growth, aging population, housing affordability, etc.)
- Don't understand what a Comprehensive Plan (or planning in general) is and is not
- Unaware of the consequences of not planning for future or poor/outdated planning policies

### Who are the key partners for the Vision?

- Multimunicipal Planning Regions: Honey Brook Township/Honey Brook Borough, Octoraro Region,
  Oxford Region, Phoenixville Region, Pottstown Metropolitan Region, Unionville Area Region, Kennett
  Area Region, Northern Federation
- Municipalities
- Developers
- Chester County Association of Township Officials
- Land trusts
- Architects
- Engineers
- Landscape architects
- Land use attorneys
- Chester County Economic Development Council

### **Action Items**

Action	Audience	Due	Staff	Tools	Status
L3 Annual Progress Report –	Public	2 <sup>nd</sup>	O'Leary	Website	Annually
Metrics and Successes	Partners	Quarter	Michael	Social Media	
			D&T	eNewsletter	
			Steinman	YouTube	
			Oakley		
L3 Success Stories	Public	Monthly	Michael	Social Media	Monthly
	Partners		Steinman	eNewsletter	
Promote L3 5-year	Public	4 <sup>th</sup> Quarter	Admin	Website	
implementation progress	Partners		Steinman	Social Media	
			Oakley	eNewsletters	
Promote Rural Centers	Municipalities	4 <sup>th</sup> Quarter	D&T	Website	
Design Guide	Partners		Steinman	Social Media	
			Oakley	eNewsletter	
				Custom emails	
Keep completed	Municipalities	Ongoing	CPD	Website	Ongoing
comprehensive plans and	Public		Steinman	Social Media	
VPP projects "alive"			Oakley	eNewsletter	
Promote VPP	Municipalities	January	Deguffroy	Website	Biannually
		September	Steinman	Social Media	
			Oakley	eNewsletter	
				Municipal email	
Continue to update and	Municipalities	Ongoing	O'Leary	Website	79
promote eTools	Public		D&T	Social Media	completed
	Partners		Steinman	eNewsletter	as of 10/21
			Oakley		
Promote Planners' Forums	Municipalities	Spring	O'Leary	Website	Biannually
(before and after)	Partners	Fall	Shields	Social Media	
			Steinman	Partner Toolkit	
			Oakley	eNewsletter	
				Personalized	
				emails	

### **Communicating Work Program Projects**

Work program projects will need to be communicated to targeted audiences for both participation and implementation. Usually, individual projects will have their own communications approach, although some projects may be combined for their communications.

### **Process for Communicating Work Program Projects**

For most projects, the following steps should be followed. In some cases, all these steps may not be needed.

- 1. Prior to meeting with the communications team, planners should refer to the form on the following page.
- 2. Hold a production and communications scoping meeting early in the process that includes a discussion of the communications outreach and confirm assigned outreach level (I, II, or III).
- 3. Focus the initial outreach efforts on participation.
- 4. Hold a mid-project scoping meeting that assesses how the communications outreach is working and adjust, as necessary.
- 5. While continuing to encourage participation, begin outreach focused on either implementation or conveying information.
- 6. Hold an end of project meeting to determine potential ongoing communications outreach needed to help implement the project and discuss the successes (and failures) of outreach efforts.

### **Communication Levels**

Each project will be assigned a Communications level which reflects the amount of work that might be used on the project. The following categories generally describe the types of communications work that might fall within each level, although these can be varied as necessary. See appendix 2 for detailed list of potential communication activities.

### Level I

A level I project pertains to a single event or entity. It also can be a simple brochure, tool, or study about one topic. This type of project may have a limited audience such as a single municipality.

### Level II

A level II project spans over a couple of months to up to two years and includes more than one audience group. It also would include projects that have a couple of public meetings, events, an in-depth study, etc. Coordination with the executive director may be necessary.

### Level III

A level III project spans over one to three years and includes multiple audiences. The project would include multiple public meetings, hearings, and events. Coordination with the executive director and the Chester County Commissioners is often necessary.

### **Communications Checklist for Planners**

### **Background Information**

Name of project:

Start date:	Anticipated end date:
What goal does this project fall under and what	do we want to accomplish?
Who is the audience for this project, and what d	lo we want them to do?
Who are the key partners for this project, and w	rill you provide us with contact information?
What messages might help us convey this project	ct to our audiences?
What level of Communications does this project	require? (Refer to Appendix 3)

Lead planner:

### **Materials and Timeline**

Please indicate which outreach materials are needed for this project:

Materials	Yes/No	<b>Estimated Date Needed</b>
Press Release		
Email sent from CCPlanning *		
Partner Toolkit		
Newsfeed Article on CCPC Website		
eNewsletter Feature		
Social Media Post(s)		
Survey		
Public Meeting(s)		

k	If you	u selected YES to having an email sent out, please select which signature you would like. *
		Generic CCPC Signature
		Brian O'Leary's Signature
		Lead Planner Signature

### **Additional Information**

Would you like an article/news piece following up once the project is completed?
Would you like to review all materials before they go out?
Would you like to schedule a mid-project check in?
Are there any eTools that are relevant to this project?
Are there any potential grant opportunities at the end of this project to assist municipalities with implementation?

### **Appendices**

### Appendix 1: 2022 Completed Tasks

Below are items completed in 2022, organized by Landscapes3 Goal.

### **General Ongoing Initiatives**

- Used planners' emails and contacts for more targeted outreach.
- Planners shared important announcements at meetings.
- Pushed out grant opportunities.
- Posted daily to social media.
- Sent monthly eNewsletter and grew audience.
- Provided content for other department and partner newsletters
  - Life Magazine (WCCC) Spring/Summer 2022
  - Life Magazine (WCCC) Fall/Winter 2022
  - New Sustainability Director (County) March 2022
  - Chester County's Open Space/Farm Tours Press Release (County) June 2022
  - Town Tours & Village Walks Press Release (County) May 2022
  - o Bike & Pedestrian Campaign Press Release (County) August 2022
  - Keep PA Beautiful Affiliate (County) October 2022
  - TMACC ChesGO! Magazine October 2022
- Aided in other departments' planning related studies
  - Water Resources Authority Watersheds
  - Parks + Preservation Open Space and Trails
  - Community Development Housing
  - Community Development Community Revitalization Program
  - Parks + Preservation Spring Farm Tours
  - Health Department Movement Monday
  - Facilities Renewable Energy
- Participated in key partner events.
  - 2/17 Northern Chester County EAC Network (Presented on Natural Resource Protection)
  - o 2/25 CCEDC Breakfast (Presented Economy Report)
  - o 3/14 GVF Breakfast
  - 3/22 West Chester University Careers in Sustainability Networking event
  - 4/11 WRA Stormwater Summit
  - 4/21 Delaware County Sustainability Conference
  - o 4/29 TMACC Breakfast
  - 5/11 WRA Watershed Roundtable
  - o 5/19 TMACC Bike to Work
  - 5/20 GVF Bike to Work
  - o 9/14 DVRPC Panel on Climate Change
  - o 9/20 West Chester U's Chester County Climate Panel
  - 10/22 We Conserve PA Fall Gathering for EAC's

### **Preserve**

Promoted the Conservation Subdivision Design Guide

- Pushed out POST
- Assisted with campaign around the importance of open space preservation
- Promoted Open Space summit (before/after)

### **Protect**

- Promoted Clean & Sustainable Energy Webpage
- Promoted Solar Power Guide
- Promoted Protect Forum (before/after)

### **Appreciate**

- Supported 250<sup>th</sup> Anniversary Commission
- Promoted Town Tours and Village Walks (before/after)

### Live

- Promoted annual residential report
- Promoted A+ Homes Initiatives (guides)
- Promoted Housing Forum (before/after)
- Missing Middle?

### **Prosper**

- Promoted annual Non-residential Construction Report
- Aided in promoting the Ag Economic Development Study
- Aided in promoting the Farm Guide
- Promoted Urban Centers Forum (before/after)

### Connect

- Promoted Pedestrian and Bicycle Safety Campaign
- Promoted Complete Street Policy and aided in advocating adoption by municipalities (9 as of 10/4)
- Promoted Transportation Forum (before/after)
- Started promoting the Schuylkill River Passenger Rail Authority

### **Vision and Map**

- Released Landscapes3 Metrics and Successes for 2021
- Promoted monthly Landscapes3 Success Story (current for 2022)
- Promoted VPP
- Updated and promoted eTools (79 as of 10/4)
- Promoted Planners' Forums (before/after)
- Promoted PMPEI to municipalities and the pubic as appropriate

### **Appendix 2: Communication Tools**

Communication and outreach to CCPC's partners take advantage of a wide range of tools to implement the goals and strategies identified.

**Electronic media tool:** eNewsletter, email campaigns, ChescoPlanning.org home page, project specific websites, Facebook, Twitter, LinkedIn, FlickR, YouTube, Instagram, News Feed, EventBrite, calendar of events, and online meeting tools such as Zoom and WebEx.

**Publication tools:** Annual report, topic-specific reports, project publications, and project executive summaries.

**Direct outreach tools:** One-on-one interviews, stakeholder groups, surveys, topic specific presentations to groups, general CCPC presentation to groups, participation in events, and a booth with snacks and water along trails or at public events.

**Media tools:** Press releases, interviews with Radio/TV, editorials and articles, newspaper ads, commissioner meeting announcements, and CCPC board announcements.

**Event tools:** Workshops, awards ceremonies, public presentations, "Big Name" speaker events, PMPEI training, and participation in bike-to-work day.

**Branding tools:** Logo, slogan, brochure describing agency, brochures describing specific services, resumes and descriptions of planners, business cards, bookmarks, posters, table displays, video on CCPC, and hashtags for social media.

### **Appendix 3: Communication and Production Levels**

### Level I

A level I project pertains to a single event or entity. It also can be a simple brochure, tool, or study about one topic. This type of project may have a limited audience such as a single municipality. Examples: Planners' Forum, Urban Centers Forum, comprehensive plan or zoning ordinance for one

municipality, brochure, tool, annual housing report, etc.

- Social media posts: Facebook, LinkedIn, Twitter, and Instagram
- ChescoPlanning homepage banner
- Monthly eNewsletters
- News Feed
- Flyers/Posters (printed or electronic) \*
- Events calendar
- EventBrite/Zoom
- "Save the Date" emails
- Event tables\*\*

### Level II

A level II project spans over a couple of months to up to two years and includes more than one audience group. It also would include projects that have a couple of public meetings, events, an in-depth study, etc. Coordination with the executive director may be necessary.

Examples: Chester Valley Trail West Study, Phoenixville Region Multimodal Study, etc.

- Social media posts: Facebook, LinkedIn, Twitter, and Instagram
- Targeted/paid Facebook ad
- Facebook event
- ChescoPlanning homepage banner
- Monthly eNewsletters
- News Feed
- Flyers/Posters (printed or electronic) \*
- Events calendar
- EventBrite/Zoom
- "Save the Date" emails
- Event tables\*\*
- Event planning\*\*
- Webpages
- Surveys
- PowerPoint presentations\*
- Executive summaries\*
- Photos\*
- Partner toolkits
- Press releases
- Text message and email alerts via ReadyChesco

### Level III

A level III project spans over one to three years and includes multiple audiences. The project would include multiple public meetings, hearings, and events. Coordination with the executive director and the Chester County Commissioners is often necessary.

Example: Landscapes3, Open Space Initiatives (summit and study), etc.

- Social media posts: Facebook, LinkedIn, Twitter, and Instagram
- Targeted/paid Facebook ad
- Facebook event
- ChescoPlanning homepage banner
- Monthly eNewsletters and/or topic specific eNewsletters
- News Feed
- Flyers/Posters (printed or electronic) \*
- Postcards\*
- Events calendar
- EventBrite/Zoom

- "Save the Date" emails
- Event tables\*\*
- Event planning\*\*
- Webpages
- Surveys
- PowerPoint presentations\*
- Executive summaries\*
- Photos\*
- Partner toolkits
- Press releases
- Media advisories
- News articles
- Publications\*
- Newspaper legal advertisements for public hearing
- Text message and email alerts via ReadyChesco
- Videos\*
- Complex PowerPoint presentations\*
- Audio blogs\*
- ESRI Story Map\*

<sup>\*</sup>Requires coordination with the Communications Team and Technical Services Division.

<sup>\*\*</sup>Requires coordination with the Communications Team and Admin Team.

## Discussion and Information Items

# Agricultural Development Council Update

### **Sustainability Division**

Monthly Activities Report - November 2022

### **Summary:**

- Outreach began for the municipal open space outreach project.
- The Sustainability Division attended Keep PA Beautiful's PA Litter Summit in Lancaster to learn more about resources and best practices for our new county affiliate.
- Work began on the municipal solar ordinance inventory.
- Attended and facilitated a panel discussion on fleet transition at TMACC's Electric Vehicle Summit on 11/17.
- Work continued on open space outreach initiative, sewer service area mapping project, Keep Chester County Beautiful.

### **Environmental and Energy Advisory Board:**

The Environmental and Energy Advisory Board's Clean Energy Subcommittee met on 11/16 and 11/30. The group discussed plans for their upcoming Solar Stakeholders Roundtable discussion with industry professionals to identify barriers within the solar industry, which will be held on 12/8.

# Multimodal Transportation Planning Division



### THE COUNTY OF CHESTER

COMMISSIONERS Marian D. Moskowitz Josh Maxwell Michelle Kichline

Brian N. O'Leary, AICP Executive Director PLANNING COMMISSION Government Services Center, Suite 270 601 Westtown Road P. O. Box 2747 West Chester, PA 19380-0990 (610) 344-6285 Fax (610) 344-6515



### MEMORANDUM

**To:** Chester County Planning Commission

From: Paul Fritz, Director, Design & Technology Division

Date: November 30, 2022

**Re:** Planning Commission Board Meeting Monthly Report

For the month of November, the Design & Technology Division performed reoccurring tasks and supported planning staff with short term and work program related projects.

The 247 planners reviewed and processed plan and ordinance submittals. Research for the work program's Village Preservation Guide also continued.

The GIS staff assisted Community Planning with municipal mapping requests, historic atlas updates, and work program projects, including the Borough of Oxford Comprehensive Plan.

The Graphics team assisted with various work program projects, including the graphic layout for eTool updates, the annual *Chester County Economy* report, and outreach materials related to the *Climate Action Plan*.

email: ccplanning@chesco.org • website: www.ChescoPlanning.org

### **Community Planning**

### Community Planning

**Municipal Assistance Projects** 

December 2022 Municipality with Ongoing VPP Project Municipality with Planning Commission Consulting Service **East Vincent** Single-Municipality Projects 1. Caln Zoning Ordinance 2. Coatesville Zoning Ordinance West Vincent 3. Downingtown Comprehensive Plan East 4. East Bradford Zoning Pikeland Schuylkill 5. East Brandywine Comp Plan & Official Map 6. East Caln Comprehensive Plan West 7. East Vincent Zoning Ordinance Pikeland Upper Uwchlan 8. Highland Comprehensive Plan 9. Kennett Zoning Ordinance 10. London Britain SLDO 11. Modena Comprehensive Plan East 12. Oxford Comprehensive Plan Brandywine East Caln 13. Penn Comprehensive Plan 14. Upper Uwchlan Active Transportation Plan Downingtown 15. Valley – W. Lincoln Highway Corridor Master Plan Willistown Valley 16. Willistown Comprehensive Plan Coatesville **Multi-Municipal Projects** Modena East Westtown Brandywine Battlefield Strategic Landscapes Plan – Phase 3 **Bradford** Birmingham, Pocopson, Pennsbury, Thornbury, Westtown Highland Newlin Longwood Gardens Connector Trail Feasibility Study East Marlborough, Kennett, Kennett Square Pocopson Mason-Dixon Line/ Birmingham Arc Corner Heritage Interpretation and Connectivity Plan West Marlborough Elk, Franklin, London Britain, New Garden East Pennsbury Route 41 Corridor Improvement Study Marlborough Londonberry Kennett, Londonberry, London Grove, New Garden Clean Energy Transition Plan London East Pikeland, Schuylkill, West Pikeland, West Vincent Kennett Grove Kennett Square Unionville Area Regional Comprehensive Plan 9 (3) East Marlborough, Newlin, West Marlborough Penn New Garden Oxford London Franklin **Britain** 

Elk

100

### COMMUNITY PLANNING REPORT

**December 2022** (Activities as of 11/30/22)

Community Planning activities are reported under the following categories: Municipal Assistance, Historic Preservation, Economic, Housing, and Urban Centers.

### **MUNICIPAL ASSISTANCE**

The following summarizes significant municipal assistance activity with a contractual obligation, including Vision Partnership Program (VPP) cash grant and technical service projects as well as projects primarily funded through outside sources (such as NPS), categorized under Single Municipality or Multi-municipal. Non-contractual staff tasks are noted under Other Projects and recent VPP inquiries are also identified. *New information is italicized.* 

### SINGLE MUNICIPALITY

### 1. Caln Township – Zoning Ordinance Update

Percent Completed: 90% Contract Term: 8/20 – 1/23

Consultant: Ray Ott & Associates

The Township is updating their Zoning Ordinance, implementing recommendations from their 2017 comprehensive plan, and creating a cohesive ordinance that encourages appropriate development. the consultant distributed a full draft of the Zoning Ordinance for discussion at the August Task Force meeting. The Task Force focused their review on a few critical sections of the ZO (including the zoning map, zoning districts, design and development standards, and resource protection standards). The Task Force held a follow-up meeting later in August and primarily discussed the development options included in the "Residential Growth" district where all the large developable parcels still exist. Due to a breakdown in communication, the Township manager, solicitor, and ZO have been meeting to determine what sections of the Ordinance still need to be completed to submit the complete draft to the Township Planning Commission for their review and recommendation to the Board of Commissioners. They appear to have worked through this glitch but only time will tell.

### 2. City of Coatesville – Zoning Ordinance Update

Percent Completed: 70%

Contract Term: 6/21 - 5/23

Consultant: Cedarville Engineering

Monitor: Kevin Myers

Monitor: Mark Gallant

Coatesville is proposing to update their Zoning Ordinance with a focus on streamlining, clarifying, and simplifying the existing ordinance. The contract was endorsed by the County Commissioners at their May sunshine meeting, and the project start date was June 1, 2021, with an anticipated 12-month work program. All materials have been reviewed at least once so the work has transitioned to review and clarification on amendments prior to providing recommendations to the City planning commission and council. An interim meeting with the consultant was held on August 29<sup>th</sup> to discuss the project status to ensure the project timeline remains on track. The next meeting is December 5th. The initial work on the project is nearly complete and should be nearing the next stop recommending the draft ordinance amendments to the City planning commission for their review and comment prior to forwarding to City council.

### Downingtown – Comprehensive Plan

Percent Completed: 0% Contract Term: TBD

The Borough wishes to update its comprehensive plan that was last updated in 2013 and amended in 2015. The borough has not yet selected a project consultant. The borough has selected Michael Baker International as the consultant. The contract is currently being developed.

### 4. East Bradford Township – Zoning Ordinance Update

Contract Term: 8/22 - 7/24 Percent Completed: 15%

Consultant: Chester County Planning Commission

Consultant: Michael Baker International

Monitor: Chris Patriarca

Monitor: Kevin Myers

There was no November meeting. The December meeting will include review of the draft articles for the R-1 and R-2 residential districts.

### 5. East Brandywine Township – Comprehensive Plan and Official Map Update

Percent Completed: 9 5 %

Contract Term: 5/21 - 4/23

Consultant: Tom Comitta & Assoc./Brandywine Conservancy Monitor: Jeannine Speirs

The Township is updating their existing comprehensive plan, which was adopted in 2009, and updating their existing Official Map that dates from 2011. Recommendations in the existing plan have largely been completed, and the update will address Landscapes3. The comprehensive plan will build from recommendations included in a recently completed Sustainable Community Assessment, and the Official Map will be able to implement recommendations. The Comp Plan has a completed VPP/247 review and the Comp Plan is adopted. The Official Map came in for VPP/247 review but the review request was rescinded by the Township and they have resubmitted.

### 6. East Caln Township – Comprehensive Plan

Percent Completed: 15%

Contract Term: 6/22 – 5/24

Consultant: Chester County Planning Commission

Monitor: Chris Patriarca

The Task Force reviewed public input received and the existing conditions inventory at their November meeting. Review of defined topical chapters will commence at their January meeting.

### 7. East Vincent – Zoning Ordinance

Percent Completed: 15%

Contract Term: 4/22 - 3/24

Consultant: Chester County Planning Commission

Monitor: Kate Clark

The Township will be developing an updated zoning ordinance with the Planning Commission acting as the consultant through the county consulting services portion of the Vision Partnership Program. The November meeting focused on reviewing the High Density residential zoning district, sample supplemental use standards, and lighting standards. The next meeting is scheduled for December 21st.

### 8. Highland Township – Comprehensive Plan Update

Percent Completed: 100%

Contract Term: 2/21 – 1/23

Consultant: Brandywine Conservancy

Monitor: Chris Patriarca

Plan was adopted by the Board of Supervisors at their November 2022 meeting.

### 9. Kennett Township – Zoning Ordinance

Percent Completed: 85%

Contract Term: 4/18 – 12/20

Consultant: Chester County Planning Commission

Lead Planner: Jeannine Speirs

Kennett Planning Commission began the Act 247 review process in mid-November with the MPC public meeting and a recommendation to the Board of Supervisors. The ordinance is in for 247 review with CCPC.

### 10. London Britain Township – Subdivision and Land Development Ordinance Update

Percent Completed: 95% Contract Term: 7/20 – 6/23 Consultant: Brandywine Conservancy

The ordinance has been submitted for Act 247 Review. Adoption is anticipated in December of 2022.

### 11. Modena Borough – Comprehensive Plan

Percent Completed: 100% Contract Term: 4/21 – 3/23 Consultant: Chester County Planning Commission Lead Planner: Chris Patriarca

Plan was adopted by Borough Council at their November 2022 meeting.

### 12. Oxford Borough - Comprehensive Plan

Percent Completed: 7 5 % Contract Term: 4/21 – 3/23 Consultant: Chester County Planning Commission Lead Planner: Mark Gallant

Oxford Borough has retained the Planning Commission to develop a new comprehensive plan that will also address all required elements of a revitalization plan within the overall Plan. Plan Chapters were presented throughout the Summer and will continue through the Fall with the full plan being presented by the end of the Year/early 2023. We will present the land use chapter to the Task force in December. Adoption is anticipated in the first quarter of 2023.

### 13. Penn Township – Comprehensive Plan Update

Percent Completed: 25% Contract Term: 5/22 – 4/24 Consultant: Brandywine Conservancy Monitor: Mark Gallant

The township is working on a major update to the Penn Township Comprehensive Plan (2012) to better align the township plan with Landscapes3, incorporate recommendations from their Act 209 plan, consider zoning changes from 2019, and account for significant growth and development over the last decade. The Kick-off meeting was held in-person at the Penn Township building on May 25<sup>th</sup>. Since that time three meetings have been held focusing on plan background and public outreach (including the development of a community survey) and inventories for natural resources, parks and recreation, transportation, and existing land use. The mapping and research that has been presented has been exemplary. The consultant presented the initial responses and feedback from the community survey and the 1st public open house (September) as well as the Community Service and Facilities inventory at their October Meeting. The Task Force will meet again in early 2023 while the consultant develops draft plan recommendations.

### 14. Upper Uwchlan Township – Active Transportation Plan

Percent Completed: 5% Contract Term: TBD Consultant: McMahon Associates Monitor: Joe Shanley

This project will identify priority recommendations and implementation strategies to create a more complete active transportation network in the fast-growing township of Upper Uwchlan. The project team will employ a robust public engagement process in its effort to identify key gaps and priority opportunities. Upon completion, the township will have a clear and specific roadmap for achieving its vision for a connected network of active transportation facilities. The township has selected McMahon Associates as the lead project consultant with support from the Brandywine Conservancy. The kickoff meeting for the task force was held in mid-November.

### 15. Valley Township - W. Lincoln Highway Corridor Master Plan

Percent Completed: 7 0 % Contract Term: 8/21-7/23 Consultant: Pennoni and Thomas Comitta Assoc. Monitor: Mark Gallant

Valley Township will be conducting a corridor master plan for West Lincoln Highway, a high priority recommendation from their recently adopted comprehensive plan. The plan would work to create a more cohesive corridor, addressing streetscaping, multi-modal network,

Monitor: Kate Clark

mixed uses, access management, and stormwater management infrastructure from the perspective of both new development and redevelopment. The Township has selected a consultant team of Pennoni and Thomas Comitta Associates. The Task Force meeting scheduled for May 24<sup>th</sup> was cancelled and the Township put the project on hold for a few months while they worked through several development applications that will impact the draft policies of the plan. We met again in September to go over the character areas and draft policies and to review the project schedule which will include a public information meeting in early 2023.

### 16. Willistown Township - Comprehensive Plan

Percent Completed: 75% Contract Term: 1/21-6/23 Consultant: Gaadt Perspectives Monitor: Kate Clark

A public information meeting was held on October 20<sup>th</sup>. The next Task Force meeting is planned for December 7<sup>th</sup>. A full draft plan is expected in early 2023.

### **MULTI-MUNICIPAL**

### 17. Brandywine Battlefield Strategic Landscapes Plans – Phase 3

Percent Completed: 85% Contract Term: 8/19 – 12/22 Consultant: Chester County Planning Commission Lead Planner: Jeannine Speirs

Technical report draft has been prepared by consultants and is in review by PHMC. Consultants will assist drafting and reviewing planning documents.

**18.** Kennett Township, Kennett Square Borough, and East Marlborough Township – Longwood Gardens Connector Trail Feasibility Study

Percent Completed: 40% Contract Term: TBD Consultant: McMahon Associates Monitor: Kevin Myers

The three municipalities are proposing to perform an analysis and recommend bicycle and/or pedestrian facilities to connect the Kennett area to Longwood Gardens. This project builds off of the Southern Chester County Circuit Trail Feasibility Study (completed by CCPC) to better refine and determine the feasibility of constructing community connections. This project also is timed well with Longwood Gardens undertaking a master plan exercise. Longwood Gardens is also committed to provide match for the project. The kickoff meeting was held on June 13, 2022. The second meeting was held September 19, 2022. The first public meeting washeld on October 26<sup>th</sup>, which wasprimarily a virtual meeting however an in person watch party was also held in Kennett Square for participants to watch and participate in in the virtual meeting together as well as provide input to the project in person to staff and municipal representatives on site. *The next task force meeting will be in January* 2023.

19. London Britain, Franklin, Elk, and New Garden Townships – Mason-Dixon Line/Arc Corner Heritage Interpretation and Connectivity Plan

Percent Completed: 0% Contract Term: TBD Consultant: Brandywine Conservancy Monitor: Jeannine Speirs

The four townships are proposing to prepare a plan that will promote thematic and physical heritage interpretation and connectivity between key natural, cultural, historic, and agricultural sites within the Mason-Dixon Planning area. This project specifically builds on Franklin's Comp Plan policy as well as policy in the other three communities. Contract has been signed by the four municipalities.

### 20. London Grove, New Garden, Londonderry, and Kennett Townships – Route 41 Corridor Improvement Study

Percent Completed: 0% Contract Term: TBD Consultant: McMahon Associates Monitor: TBD

The five municipalities are proposing a corridor plan which places community needs and values at its center. The project would begin with

a regional visioning process. Then, conceptual design solutions would be identified to address traffic and safety issues to help the communities achieve their vision. The contract is currently being developed.

### 21. Phoenixville Area Townships – Clean Energy Transition Plan

Percent Completed: 5 0 %

Contract Term: 11/21 - 4/23

Consultant: Practical Energy Solutions

The townships of East Pikeland, Schuylkill, West Vincent, and West Pikeland will be developing a clean energy transition plan to guide municipal action. The project also includes an education and outreach component to inform organizational and individual actions beyond municipal control. The consultant has been completing interviews with municipal administration and analysis of existing municipal facilities as related to energy use. The municipal representatives have been discussing outreach strategies that include tabling at municipal events through the Spring, Summer, and Fall of 2022. Stakeholder meetings are being scheduled for the first quarter of 2023.

### 22. Unionville Area Region - Comprehensive Plan Update

Percent Completed: 5%

Contract Term: 4/22 - 3/24

Consultant: Brandywine Conservancy

Monitor: Kate Clark

Monitor: Mark Gallant

Historic and natural resource protection recommendations were reviewed at the November meeting. The next Task Force meeting is scheduled for January  $4^{th}$ .

### **OTHER PROJECTS**

- eTool preparation full division
- Oxford Region Administration assistance to the regional planning group (ORPC) and associated sub-groups: The ORPC Regional EAC and The ORPC Historic Sub-Committee; Mark Gallant
- Internal County Coordination Transportation: Kevin Myers; Emergency Services: Chris Patriarca; Community Development: Libby Horwitz, Kevin Myers, Chris Patriarca, Jeannine Speirs, and HPC; Housing Authority of Chester County: Libby Horwitz and Chris Patriarca; Facilities: HPC

### **VPP INQUIRIES**

### **County Consulting Assistance Requests**

- 1. East Caln (comprehensive plan)
- 2. Kennett Township (subdivision and land development ordinance)
- **3.** West Sadsbury Township (comprehensive plan)
- 4. East Bradford Township (zoning ordinance)
- 5. Oxford Region (anticipated regional comprehensive plan)
- **6.** Spring City (comprehensive plan)
- 7. Kennett Square Borough (comprehensive plan)

### Cash Grant Inquiries (or VPP channel not established yet)

- West Vincent Township Park and Trail Plan (July 2018, January 2020)
- Pennsbury Township Historic Project (January 2020)
- West Nottingham Township Transportation Study (January 2020)
- South Coatesville Borough Comprehensive Plan (February 2020/July 2021)
- Londonderry Township (May and August 2020)
- New London Township Comprehensive Plan (May 2020)
- Pocopson Township Regulatory Amendments (Fall 2020)
- East Fallowfield Historic Resource Ordinance (November 2020)
- West Whiteland Township Streetscape Plan (September 2021)
- West Nottingham Corridor Study (November 2021)
- Tredyffrin Historic Preservation Plan (February 2022)

### HISTORIC PRESERVATION

• Town Tours – A series of free educational programs on historic towns, neighborhoods, and other items on interest in Chester County. Staff: Bill Deguffroy and Laura DeMatteo, support from Nancy Shields and Sally Warren, along with Jeannine Speirs and Joe Shanley. External Partners: CCHPN and individual site organizers/municipalities/municipal historical commissions

Status: Planning has begun for the 2023 program. Municipalities will receive applications for the 2023 tours in December, with a goal of nine to ten Town Tours between June and August.

- **Training** Conduct and support training for historical commissions, committees, and HARBs, often in coordination with CCHPN. Staff: Laura DeMatteo with support from Nancy Shields and Jeannine Speirs.
  - External Partners: CCPHN, PHMC
  - Status: The Chester County Historic Preservation Network fall training workshop took place on November 12<sup>th</sup> and focused on design guidelines for historic resources and recruitment and retention strategies for municipal historical commissions. *The next CCHPN event will be the Leadership Luncheon, to take place in early March* 2023.
- Mandated and Requested Reviews/National Register Designation Activity This includes county-owned properties and other properties with a historic designation (or potential for designation)
  - Staff: Laura DeMatteo with Jeannine Speirs support on select items (such as DCD Section 106 Committee and reviews of ordinance language)
  - External Partners: Vary by project
  - Programs/Projects:

- DCD Section 106 Committee: Jeannine Speirs serves on this committee. Laura DeMatteo has provided her resume to DCD to serve on this committee. Reviews are ongoing for renovations to apartments for homeless families at 128 E. Chestnut Street, in West Chester Borough, for the CYWA, at 423 Lincoln Highway East, in Coatesville, and for a senior housing development in Phoenixville that involves proposed building demolition. Preliminary approval letters have been sent to DCD for the Coatesville and West Chester projects. Final approval for these projects is contingent on receiving design detail and final drawings.
- County-owned Bridges/Facilities: in coordination with CC Facilities Dept (Eric Quinn). Multiple bridges are active: Mill Road #167; Elkview Road/Lincoln #35; Seven Stars Road #190; Old Schuylkill Road/Pigeon Creek #207, Allerton Road #111, North Reed Road #134. Cultural Review reports are completed for Warwick Furnace Road #199 and Dutton Mill Road #157. Cultural Review reports are underway for #35, Harvey's Bridge Road #92, Thomas Road over Trout Run #300, and West Cedarville Road/Eckers Run #311. The Camp Bonsul/Rudolph and Arthur Covered Bridge, #26, in Elk Township, was destroyed in the heavy floods caused by hurricane Ida.
- O County-owned properties/Facilities and Parks + Preservation: Historic preservation planning and technical assistance on County-owned properties that are or may be historic. Strategies are being considered to rehabilitate the Hatfield House, 119 Hatfield Road, located in Hibernia Park/West Caln Township. The Chester County Facilities Department has developed a list of potential maintenance projects to stabilize the property and improve its desirability for reuse. The Inter-Departmental Historic Structures Committee, composed of representatives from the Chester County Commissioners' Office, Facilities, CCPC, and Parks + Preservation, will reconvene in January 2023, to discuss recommendations for the Hatfield House as well as historic houses on the Chester County Prison property. Planning Commission staff is coordinating redevelopment strategies with the Chester County Economic Development Council for the Hatfield House in Hibernia Park.
- Non-County affiliated Section 106: Darlington Corners at 926/202 (PennDOT interaction widening); Manor Road
   Improvements, the Roundabout and State Road 41/State Road 841, Roundabout in Chatham Village, London Grove Twp.
   and an expanded parking lot at the Parkesburg train station.
- Other activity (planning /technical assistance) with potential regulatory element: Fricks Lock/Schuylkill River/Parkerford
  Trailhead Development and resources impacted by work on the Coatesville-Downingtown Bypass in the vicinity of its
  intersection with PA Rt. 10 in Sadsbury Township.
- Act 247 reviews as requested
- o Reviews for historic resource ordinance language as requested/able
- National Register Nomination support for: Langoma Mansion, Passtown School, Beaver Creek Milling District, Kennett Square Borough update
- **Technical Assistance** through three primary forms: periodic distribution of information to Historical Commission chairs, answering questions on National Register process (as requested/able), and support for historic preservation efforts (detail below)

Staff: Various Staff

External Partners: Vary by project Projects with ongoing activity:

- Gardner-Beale House (Coatesville)
- Kemblesville demolition by neglect

- Friends of Barnard House/Barnard House
- Oxford Region
- Passtown School
- o Zachariah Rice/Hench Houses National Register status
- o St. Peter's UCC Church
- Heritage Education/Tourism multiple efforts to support education and interpretation throughout the county
   Staff: Brian O'Leary lead, support from Laura DeMatteo for the 250th and Harriet Tubman Byway and Jeannine Speirs for Battlefield
   Heritage Centers, and municipal heritage interpretive plans

External Partners: Vary by project Projects with ongoing activity:

- O America250PA Chester County Commission: Commissioner Kichline serves on the statewide committee. The second America 250PA Chester County Commission meeting was held on October 6<sup>th</sup>. Six committees have been established to define and execute the work of the Commission. They are: Heritage Sites, Partnership, Communications & Marketing, Education, Program & Event, and Development. The next America250PA Chester County Commission meeting is scheduled for Thursday, January 5<sup>th</sup> at the Chester County Library & District Center.
- County Heritage Tourism Plan: A consultant team has been retained to create a plan guide Chester County on heritage tourism and assisting the local heritage economy via examining public historic sites in a thematic context. The consultant team held a coordination meetings with local heritage preservation leaders and CCPC staff on November 21<sup>st</sup> and have been working with the America250PA Chester County Commission's Heritage Sites Committee to develop a comprehensive directory of historic sites in Chester County and assess their operating capacities and levels of visitor readiness.
- o Iron and Steel Heritage Partnership: The partnership is focusing on coordination with Heritage Tourism planning. The Partnership's Steering Committee held its most recent bimonthly meeting on November 17<sup>th</sup> at the Schuylkill River Heritage Center. The next Steering Committee meeting is scheduled for Thursday, January 19<sup>th</sup> at Pottsgrove Manor in Montgomery County.
- Underground Railroad: A section of PA-52 in Pocopson, Kennett, and Pennsbury Townships has been recognized as a state byway by PennDOT and will be called the Harriet Tubman Underground Railroad Byway. The Brandywine Valley Scenic Byway Commission (BVSBC) nominated the byway in commemoration of the bicentennial of Harriet Tubman's birth. The BVSBC has applied for a FHWA grant to enable development of a Corridor Management Plan for the byway.
- o Rural History Confederation: no current activity.
- O Heritage Centers: Along with Marshallton Heritage Center, Kennett Heritage Center is now open, and plans are underway for one at Strode's Barn, as well as discussion of an agricultural-themed heritage center at the Glenmore Reserve on Lees Bridge Road in West Nottingham Township and a connectivity planning effort. A regional Heritage Interpretive and Connectivity Plan is funded under VPP (Above #28) for the Mason-Dixon/Delaware Arc Corner area, which will identify possible places for Heritage Centers and Interpretive Sites along with connections between them and other amenities. The regional Heritage Interpretive and Connectivity Plan is funded under VPP (Above and below) has identified heritage centers in the eastern Brandywine Battlefield.

• **Historic Resource Mapping** – two primary mapping efforts for both National Register and locally designated resources, the Historic Atlas Project and the National Register Interactive Map

Staff: Laura DeMatteo support from Colin Murtoff

External Partners: PHMC, vary by project

Projects with ongoing activity: Atlas projects underway: West Chester, Westtown, Parkesburg, New Garden, London Britain, Charlestown, West Bradford, East Goshen, West Whiteland (VPP), East Marlborough, East Nantmeal, Kennett, and West Caln.

Adaptive Reuse Design Guide – development of a guide specific to adaptive reuse

Staff: Mark Gallant led with support from Jeannine Speirs, Joe Shanley, Jake Michael, and Laura DeMatteo

External Partners: Advisory Committee for the project

Status: Interviews are being conducted to inform the project, and successful examples of adaptive reuse collected, researched, and photographed. The Guide will be made available on the Chester County Planning Commission's website and will be a "living" document to be updated to highlight best practice projects as they are completed.

• **Brandywine Battlefield** – efforts are coordinated through Jeannine Speirs' roles as Brandywine Battlefield Task Force Administrator and Project Manager for the NPS/ABPP funded grant project (currently in Phase 3).

Staff: Jeannine Speirs lead

External Partners: Archives, Brandywine Battlefield Task Force, Brandywine Battlefield Park Associates, Delaware County, municipalities Current Activity: See descriptions of the Phase 3 project and the Battlefield Heritage Interpretation and Connectivity Plan (VPP funded). Also assisting to facilitate on a PHMC/CLG funded project (Driving Tour) that East Marlborough received funding for, and Battlefield Park Associates is managing. Project is being completed with the support of the Task Force and to mesh with and tie together the Battlefield Heritage Interpretive Signage Project (that the Sons of the Revolution is funding and CCPC is helping to lead) and Battlefield Heritage Centers and Interpretive Sites (that were identified through CCPC's battlefield planning work and refined via the above referenced Heritage Interpretation and Connectivity Plan). The battlefield heritage interpretive signage project is nearing completion with the last of the 15 signs being ordered and installed. Several sign dedication events have occurred and have received press coverage.

### **ECONOMIC**

- **CCEDC Coordination** Regular contact regarding ongoing projects.
- **Employment Data** Finalizing the presentation of employee number data in map format with the Design and Technology Division; continuously updating with new data.
- Reinvestment Opportunities Map Finalizing online presentation of reinvestment development tool for municipalities.
- Non-Residential Construction Report 2022 (2021 data) report posted.
- State of the County Economy Report –2021 report posted. Finalizing drafting text for 2022 report.

### HOUSING

- Housing Choices Committee Fall meeting held October 20.
- Missing Middle Housing Completing edits to report messaging and formatting.
- Housing eTools Updates are largely complete, although resources and examples will continue to be added as appropriate.
- Case Studies Planned: Whitehall and Steel Town.
- Housing Forum Fall forum held November 15, focusing on A+ Homes pro-formas. A recording of the event is available online.
- Residential Construction Report 2022 (2021 data) report posted.
- **Video** The Phoenixville-focused video has been completed and shared, through the HCC meeting, CCPC newsletter, website, and social media. Promotion efforts included the overview video on A+ homes as well. Footage for a senior housing focused video and a Habitat for Humanity video will be used for two additional videos, with plans to conduct new interviews for an employer focused video later in the year.
- **Commissioners' Housing** Presented potential strategies to key partners. Completing additional stakeholder outreach to solicit feedback and ideas. Focus group meeting scheduled for December 14<sup>th</sup>.
- **Presentations** Presented housing map at Affordable Housing Development Collaborative in November.

### **URBAN CENTERS**

- **VPP Support** Monitoring of cash grants to Kennett (regulatory updates), Coatesville (zoning amendments), West Grove (comprehensive plan update), and Malvern (comprehensive plan update), and participating in county consulting technical services work on updates to the Modena and Oxford Borough comprehensive plans.
- Technical assistance/coordination Atglen for zoning, future park planning, and grant assistance (DCNR, CCCRP, etc.); Avondale consideration of commercial uses in the R-2 District; Parkesburg for implementation coordination and potential grant funding assistance;; Downingtown (signs, parking, TND) and comprehensive plan update monitoring; Kennett Square for NVF zoning and comprehensive plan update assistance; TMACC (design); Coatesville (coordination between the City, 2<sup>nd</sup> Century, CDC, and CCPC); West Grove potential assistance with PA DCNR C2P2 Grant for parks master plan, and zoning updates consistent with the 2022 comprehensive plan update (breweries, mixed use zoning, parking requirements). Engaged DVRPC in conjunction with other CCPC staff regarding the DVRPC ExPo program.
- **Meeting Attendance** Participation in meetings for economic development through Historic Kennett Square (now Kennett Collaborative), the Western Chester County Chamber of Commerce, and 2<sup>nd</sup> Century Alliance. Attended the Western Chester County COG 1/26/2022 and 2/23/2022. Attended WCCCC municipal lunch in Nov. 2022.
- Tools Supporting the update of multiple online etools. Supporting and advocating for County access to ArcUrban GIS application.
- **Urban Center Webpage** –No recent activity.
- **Urban Center Forum** The 2022 UCF washeld 10/25/2022 at the County Public Safety Campus. Twelve of the sixteen urban centers participated in the 2022 UCF providing updates on their community and participating in discussion.
- Urban Centers Improvement Inventory –A draft 2022 UCII was made available in early February 2022. All 2022 UCII coordination is

complete and the final 2022 UCII has been posted. 2023 UCII update announcements were sent to each urban center individually on 11/10/2022. The due date for UCII edits and additions is 1/20/2023. Note beginning with the 2023 CRP, CRP will be every other year instead of annually, which might then also apply to future UCII updates.

- **Urban Centers Survey** A SurveyMonkey survey has been completed. Working on outreach to urban centers managers, staff, council, and planning commission.
- DCD CRP Coordination Provide input and response to inquiries from urban centers regarding CRP applications. 2021 CRP awards were approved by the Commissioners and letters were sent on November 9, 2021. 2022 CRP applications reviewed and comments submitted, and awards made. Awaiting release of 2023 CRP final determination which is likely to open in February 2023.
- **DVRPC TCDI representative** Coordinated with representatives for both Chester County awarded projects regarding status and progress. The kick-off meeting for the 2022 DVRPC TCDI was held at 9:30am, on September 27<sup>th</sup>, 2021. There was discussion amongst the Review Committee about administrative and programmatic changes to the TCDI program. The PA TCDI request for proposals will be on January 3, 2022. CCPC should assist with messaging to municipalities regarding the TCDI program. Note that DVRPC staff will be taking over more aspects of grant administration and there will be no match, which should assist with municipal interest and ability to apply, particularly for municipalities that have fiscal and capacity limitations. DVRPC will provided additional announcements about the upcoming TCDI round on February 1<sup>st</sup>. A webinar for the upcoming TCDI round was be held February 14<sup>th</sup> at 9:30am on Zoom. Project review and scoring will be completed by the May 27, 2022 submission deadline. TCDI review committee meeting was held May 31<sup>st</sup>. Note, Oxford Borough was awarded \$100,000 in the 2022 TCDI to update their SLDO and Zoning Ordinance.
- **Presentations:** Attended the Western Chester County COG 1/26/2022 and presented a CCPC overview on 2/23/2022. Attended the 5/3/2022 Avondale Borough Council meeting along with Brian O'Leary. Attended CCPC Housing presentation to Kennett Square Council on June 8, 2022.

### Director's Report